United States Department of the Interior, National Park Service

### onal Register of Historic Places Registration Form

This form is for use in nominating or requesting determinations for individual properties and districts. See instructions in *How to Complete the National Register of Historic Places Registration Form* (National Register Bulletin 16A). Complete each item by marking "x" in the appropriate box or by entering the information requested. If an item does not apply to the property being documented, enter "N/A" for "not applicable." For functions, architectural classification, materials, and areas of significance, enter only categories and subcategories from the instructions. Place additional entries and narrative items on continuation sheets (NPS Form 10-900a). Use a typewriter, word processor, or computer, to complete all items.

1. Name of Property				
1. Name of Froperty				
historic name Tuf Nut Historic Distri	ct			
other names/site number				
2. Location				
200 212 S Dook Strong	et, 423 East Third Street		not for n	ublication
	st, 423 East Tillu Succt			
city or town Little Rock			L v	ricinity
state Arkansas code	AR county Pulaski	code11	zip code	72201
3. State/Federal Agency Certification				
Places and meets the procedural and professional does not meet the National Register criteria. In nationally statewide locally. (See Signature of certifying official/Title  Arkansas Historic Preservation Progratue or Federal agency and bureau  In my opinion, the property meets does comments.)  Signature of certifying official/Title	gram  s not meet the National Register criteria	ered significant nents.) 3 4/0 3		
State or Federal agency and bureau				
4. National Park Service Certification				
I hereby certify that the property is:  entered in the National Register.  See continuation sheet  determined eligible for the National Register.	Sign	ature of the Keeper		Date of Action
☐ See continuation sheet ☐ determined not eligible for the National Register. ☐ removed from the National Register.				
other, (explain:)				

Tuf Nut Historic District  Name of Property  Pulaski County, AR  County and State				
5. Classification				
Ownership of Property (Check as many boxes as apply)	Category of Property (Check only one box)	Number of Resources within Property (Do not include previously listed resources in count.)	Æ	
private public-local	☐ building(s) ☐ district	Contributing Noncontributing		
public-State	site	2	buildings	
public-Federal	structure		sites	
	☐ object	•	structures	
			objects	
		2	Total	
Name of related multiple p (Enter "N/A" if property is not part	roperty listing of a multiple property listing.)	Number of Contributing resources previously in the National Register	listed	
N/A		N/A		
6. Function or Use				
Historic Functions (Enter categories from instructions)		Current Functions (Enter categories from instructions)		
Manufacturing Facility		Vacant		
Warehouse				
Wholesale/Retail				
7. Description				
Architectural Classification (Enter categories from instructions)		Materials		
20th Century Vernacular Com	mercial/Industrial	(Enter categories from instructions) foundation Concrete		
		Walls Brick		
		Concrete	77	
		roof Tar/build-up		

 $\begin{tabular}{ll} \textbf{Narrative Description} \\ \textbf{(Describe the historic and current condition of the property on one or more continuation sheets.)} \end{tabular}$ 

Tuf Nut Historic District			Pulaski	County, AR	
Name of Property			County as		
10. Geographical Data			****		
Acreage of Property	Less than one acre				- /
UTM References (Place additional UTM reference)	ees on a continuation sheet.)	_			
1 15 567068 Zone Easting 2 15 567170	3884840 Northing 3844820		Zone 4	Easting See continuation shee	Northing
Lots 4, 5, 6, Block 16 of I Rock, AR  Boundary Justification  The boundaries contain the build	iption property on a continuation sheet.) Pope's Addition to the City of Little Rock, dings historically associated with the Tuf Nut Compa		10, 11, 12 o	f Block 38, Origi	nal City of Little
11. Form Prepared By					
name/title Sandra Tayl	or Smith, Consultant / Ralph S. Wilcox, N	ational Regist	ter & Survey	Coordinator	
organization Arkansas	Historic Preservation Program		date	March 5, 2003	
street & number 1500	Tower Building, 323 Center Street		telephone	(501) 324-978	37
city or town Little Ro	ck	state	AR	zip code _	72201
Additional Documentation	on				
Submit the following items with	the completed form:				
Continuation Sheets					
	.5 or 15 minute series) indicating the proper or historic districts and properties having la			resources.	
Photographs					
Representative bl	lack and white photographs of the proper	rty.			
Additional items (Check with the SHPO or FPO for	or any additional items.)				
<b>Property Owner</b>					
(Complete this item at the reques	st of SHPO or FPO.)				
name					
				telephone	
		state		zip code	

Paperwork Reduction Act Statement: This information is being collected for applications to the National Register of Historic Places to nominate properties for listing or determine eligibility for listing, to list properties, and to amend existing listing. Response to this request is required to obtain a benefit in accordance with the National Historic Preservation Act, as amended (16 U.S.C. 470 et seq.)

Estimated Burden Statement: Public reporting burden for this form is estimated to average 18.1 hours per response including time for reviewing instructions, gathering and maintaining data, and completing and reviewing the form. Direct comments regarding this burden estimate or any aspect of this form to the Chief, Administrative Services Division, National Park Service, P. O. Box 37127, Washington, DC 20013-7127; and the Office of Management and Budget, Paperwork Reductions Projects (1024-0018), Washington, DC 20303.

Tuf Nut	Historic	District

Pulaski County, AR

County and State

### **United States Department of the Interior**

National Park Service

## National Register of Historic Places Continuation Sheet

Section number	7	Page	1	

#### **Summary**

The Tuf Nut Historic District consists of two brick and steel-reinforced concrete buildings, both constructed in the 1920s and located one block apart. The Tuf Nut-Sterling-Dailey Building is located at 300-312 S. Rock Street and was constructed in 1922. The Little Rock Tent and Awning Building, located at 423 East Third Street was constructed in 1927. The 1920s block of both buildings are two-stories. Each building has a significant addition dating from the 1940s. The Tuf Nut Historic District buildings are the best surviving examples of the type of continually evolving patterns of commercial/industrial development in the eastern section of downtown Little Rock during the period prior to 1950. The buildings represent the era from 1920 to 1950 which saw the development of certain "new" commercial forms during the 1920s followed by a pattern of secondary growth and expansion during the 1940s using compatible yet more modern building forms.

#### Elaboration

The two buildings which comprise the Tuf Nut Historic District in downtown Little Rock represent the once thriving commercial-industrial district which developed in the blocks surrounding the buildings in the 1920s. Additions to both buildings in the 1940s present the evolving development of the growth and expansion of the area as an industrial/manufacturing/warehouse district. The Tuf Nut-Sterling-Dailey Building at 300-312 S. Rock Street and the Little Rock Tent & Awning-Tuf Nut Building at 423 East Third Street are large brick commercial-industrial buildings located one block apart. Original construction of the S. Rock Street building was in 1922, while the E. Third Street building was constructed in 1927. Significant additions were made to both buildings in the 1940s and are representative of the use of modern building forms compatible with the 1920s presentation of the buildings.

Both buildings occupy a full ¼ of their city block and present a significant historic presence in their surroundings. The character of the surrounding blocks derives from its development in the 1920s as a commercial/industrial district, as the business district in Little Rock began to move west. Prior to 1913 the commercial center of Little Rock centered on East Markham Street, three blocks to the north of the location of the Tuf Nut Historic District. The original commercial district extended south only two blocks, with an adjacent residential and small business neighborhood. During the prosperity of the 1920s Little Rock's business center expanded to the west. The East Markham Street (East Markham Street Historic District NR 05-05-99) area quickly evolved into a wholesale/warehouse commercial district. The Terminal Building (NR 04-29-82) and the Fones Brothers Building (although significantly altered from its original appearance) are the only other large commercial/industrial buildings remaining in this once thriving commercial section of Little Rock. Significant decline and alteration of the neighborhood began with construction of Interstate 30 through its eastern edge in the early 1960s. Sporadic construction of motels and service stations catering to the interstate occurred in the 1960s and 1970s. Wholesale demolition of historic buildings in the area did not decline until the mid 1990s when redevelopment of this eastern section of downtown Little Rock began.

#### 300-312 S. Rock Street

The Tuf Nut-Sterling-Dailey Building at 300-312 S, Rock Street is a three-story brick and steel-reinforced concrete building constructed c.1922 for the Tuf Nut Garment Manufacturing Company. The south one-half of the current building is the original, 1922 portion, while the northern one-half of the building was added in 1946.

photograph of the 300-312 S. Rock Street building in 1927 reveals that the original portion of the building's façade (east) mains largely unaltered. The front or eastern elevation of the 1922 portion of the building is symmetrically divided into four bays. Pairs of large multiple-pane awning windows are located on each floor of the four bays. The principal entrance to the building is located in the second bay from the north. A gable roof supported by wood posts has been added to denote the entrance. The northernmost bay of the 1922 building's front (east), which contains the building's original elevator, features one twelve-light awning window on each story. A decorative parapet panel rises above the roofline on the end bays of the front or east elevation of the 1922 portion of the building.

Tuf Nut Historic District	
Name of Property	

Pulaski County, AR

County and State

United States Department of the Interior National Park Service

# **National Register of Historic Places Continuation Sheet**

		1-	_	
Section number	7	Page	2	

An addition to the north side of the building in 1946 virtually doubled the size of the Tuf Nut-Sterling-Dailey Building. This three-story addition was constructed of steel-reinforced concrete with the exterior faced in brick. The 1946 addition features fifteen-pane awning windows similar to original windows on the 1922 portion of the building.

The north elevation of the building is that of the three-story 1946 addition. Fourteen awning windows with eighteen panes span the width of the north elevation on each of the three floors. The front (east) of the 1946 portion projects slightly from the remaining six bays on the north elevation that are denoted by brick pilasters with concrete cap bands. On rear (west) elevation of the 1946 addition the ground floor is recessed and supported by square concrete columns providing access to a concrete loading dock. A square elevator shaft rises above the three-story building on the rear (north) end of the original 1922 portion of the building on the west. The southern end of the rear (west) elevation is the original 1922 building, featuring multi-pane awning windows. A small one-story flat roof concrete block building on the west side of the adjacent alley is not associated with the Tuf Nut-Sterling-Dailey Building.

The south elevation is the 1922 building, which is seven bays wide, has pairs of metal sixteen-pane awning windows in each bay on the third story. Windows on the first floor and some on the second story of the building have been concealed by construction, in 1966, of an L-shaped, one story strip office building which abuts the southern elevation of the building.

A 1927 photograph of the original building reveals that this portion appears much as it did with the exception of the replacement of the original suspended flat roof canopy over the main entry on S. Rock Street by gable roof entry porch. Photographs of the building in 1948 and 1956 indicate it appears much as it did after construction of the addition in 1946.

#### 423 E. Third Street

One block directly east of the Tuf Nut-Sterling-Dailey Building is a similar appearing commercial-industrial building which was constructed in 1927 for the Little Rock Tent & Awning Company. The two-story building with flat roof is of brick construction with steel posts. In 1940 an L-shaped three story addition of steel-reinforced concrete was constructed along the west and south elevations. The east end, or northern façade, of this addition is faced in dark red brick as on the original building and features cast concrete details on pilasters, window ledges and along the roof parapet mimicking detail on the original portion of the building. Both the original building and the 1940 addition rest on a cast concrete foundation.

The 1927 portion of the building on the front (north) is two-stories and defined by six bays denoted by brick pilasters with cast concrete bases and caps. The front (north) of the Little Rock Tent & Awning- Tuf Nut Building features the main entry in the easternmost bay at the corner of the building. The wide door opening is surrounded by cast concrete.

Pairs of twenty-pane metal awning windows with a center six-pane opening section are located on the first floor of the front (north) of the Little Rock Tent & Awning-Tuf Nut Building. Second and third story windows are smaller, but are similar awning windows. An L-shaped addition constructed in 1940 wraps around the south and west elevations of the original 1927 building. On the front (east) of this addition, features from the 1927 building such as dark red brick, brick pilasters with concrete bases and caps defining bays, and multi-pane metal awning windows were repeated. Although the north end of the 1940 addition was carefully constructed to provide continuity with the original building, it is three stories rather than the original building's two stories.

The east elevation of the building contains two loading bays with concrete piers on the first floor. The majority of this elevation the 1927 building dark red brick facing but with less ornamentation than seen in the modest detailing on the front (north). The east end of the 1940 addition features a door opening onto a small iron balcony on the second and third floors.

The rear (west) elevation is part of the three-story L-shaped addition constructed in 1940. On the north end of this elevation, dark red brick faces the corner bay and each floor features a set of multi-pane metal awning windows and small entry with iron balcony

Tuf Nut	Historic	Dietrict
Tur nut	FIISTOLIC	District

Pulaski County, AR
County and State



# **National Register of Historic Places Continuation Sheet**

Section number	7	Page	3
04441011 114111041			

and stairs, providing continuity with the brick faced front (north). Walls on the remaining portions of the rear (west) elevation are cast concrete with pairs of fifteen-pane metal awning windows in each of its six bays.

The south elevation of the building is a wing of the L-shaped 1940 addition. It features pairs of fifteen-pane metal awning windows on it third floor and smaller awning windows on the second story. Three small metal windows are located on the rear portion of the first floor of the building's south elevation. A four story chimney shaft rises above the roofline on the rear portion of this elevation.

Both Tuf Nut buildings occupy a full ¼ of their city block and present a significant historic presence in their surroundings. Redevelopment begun in the 1990s has resulted in the evolution of this eastern area of downtown Little Rock into a thriving entertainment and retail district. Construction of a new Federal Post Office, one block south of the Tuf Nut Buildings, and planned construction of several multi-story office buildings continue the area's evolvement. The William J. Clinton Presidential Library, under construction a few blocks to the east, will solidify the area's new sense of place and time in Little Rock's history.

Tuf Nut Historic Dis	strict
----------------------	--------

Pulaski County, AR

County and State

### United States Department of the Interior

National Park Service

# **National Register of Historic Places Continuation Sheet**

Section number	8	Page	1	
0 11 - 11 - 11 - 11				

#### Summary

The Tuf Nut Historic District in downtown Little Rock consists of two large historic commercial/industrial buildings constructed in the 1920s. The Tuf Nut-Sterling-Dailey Building at 300-312 S. Rock Street was constructed in 1922 and housed the Tuf Nut Garment Manufacturing Company until the early 1930s. The Little Rock Tent & Awning-Tuf Nut Building, located one block east at 423 East Third Street, was constructed in 1927 and was the location of the Tuf Nut Garment Manufacturing Co. from 1931 until the company closed in the 1970s. These buildings are representative of the development of a commercial/industrial district in the eastern section of downtown Little Rock in the early twentieth century as the area evolved through its peak in the 1950s.

#### Elaboration

The City of Little Rock's roots are derived from a small outcropping of rock on the south bank of the Arkansas River. This landmark "little rock" (NR listed 10-06-70), is located at the foot of what is now Rock Street and was the focus of business activity as the site began development in the early 1820s. As Little Rock grew into Arkansas' capitol and largest city, the business district remained concentrated in an area of a few blocks near the steamboat landing on the river below the "little rock". Until well after the Civil War, this area remained the business center of Little Rock.

As a result of the coming of the railroad to central Arkansas in the 1870s, the business center of Little Rock grew to the west. The original business district on the river quickly adjusted to this change and began to develop into a commercial/industrial center. During the economic boom of the 1920s, this commercial/industrial growth spread to the blocks south. Although the original commercial center of Little Rock was located in the blocks just north of the Tuf Nut Historic District, the blocks on which these two large industrial/manufacturing buildings are located contained residences until the early 1920s.

The growth of Little Rock in the early twentieth century paralleled the economic prosperity of the nation. This nationwide prosperity was reflected in the construction of many new commercial buildings in downtown Little Rock, some of which were the city's first "skyscrapers". During the 1920s technology became an ever-more-important part of daily life. Part of the "new" technology at this time was the use of steel framework in the construction of large industrial buildings. Both buildings in the Tuf Nut Historic District utilized steel in their original construction in the 1920s and in additions made to the buildings in the 1940s. Exteriors were straightforward and functional, featuring many windows, the arrangement of which gives the buildings their architectural character.


#### Tuf Nut-Sterling-Dailey Building- 300-312 S. Rock Street

The building located at the corner of East Third and South Rock Streets was constructed in two sections almost twenty years apart. The southernmost portion of the building was built in 1922 for a company called West-Nelson Manufacturing Co. The West-Nelson Company manufactured garments and was owned by Little Rock residents Oscar D. West, President, and Robert A. Nelson, Secretary-Treasurer. By 1927 the company had changed and been given a new name - The Tuf Nut Garment Manufacturing Company, but remained in the building at 300-312 S. Rock Street. President and owner of the Tuf Nut Company was Robert Nelson, former co-owner of the West-Nelson Garment Manufacturing Company.

A full page advertisement in the Arkansas Gazette on October 10, 1927, featured a photograph of the Tuf Nut Company's building at 300-312 S. Rock Street. The advertisement stated that the company conducted business in ten states and employed 400 people with a payroll of over \$300,000. The company boasted that a large percentage of their employees were stockholders in the business. The Tuf Nut Garment Manufacturing Company claimed to have been established for several years in the 1927 ad. Because there is no record of any Tuf Nut Company prior to 1927, it appears the owner, Robert Nelson, counted the years he was an owner in the West-Nelson Garment Manufacturing Company.

Tuf Nut Historic	District
Name of Property	

Pulaski County, AR
County and State



# **National Register of Historic Places Continuation Sheet**

Section number	8	Page	2	

The Tuf Nut Garment Manufacturing Company produced overalls, pants, shirts and "autoals" for the working man. The garments were made of 100% cotton, which the company proudly stated was purchased from mills in the South. Late in 1927 the Tuf Nut Company opened a second factory in McComb, Mississippi, for manufacture of shirts only.

However successful the first few years of business, Robert Nelson's tenure as president and sole owner of the Tuf Nut Company was short-lived. In late 1929 substantial interests in the Tuf Nut Company were purchased by brothers J. R. Alexander and Robert A. Alexander, plantation owners and businessmen from nearby Scott, Arkansas. The business continued to operate at the same location at 300-312 S. Rock Street.

The Tuf Nut Garment Manufacturing Company was purchased by the Little Rock Tent & Awning Co. in 1930 and was relocated to a building at 423 E. Third Street, one block east. From 1930 to 1935 the first floor of the S. Rock Street building was occupied by a radio equipment manufacturing company and the second and third floors were occupied by Sterling Stores, Inc. as offices and warehouse for the novelty store chain.

terling Stores, Inc. expanded their operations and occupied the entire S. Rock Street building by the late 1930s. Sterling Stores constructed a large three-story addition to the north side of the building in 1946. Sterling Stores, Inc. remained in the building until the early 1960s. For a few years afterward, Pfeifer's of Arkansas Department Store utilized a portion of the building as a service center.

Dalton Dailey & Associates purchased the building at 300-312 S. Rock Street in the mid 1960s. The company specialized in office design and layout and sold office furniture and supplies. The Dailey's occupied the building through the mid 1990s. Dalton Dailey and son Jim Dailey operated the family business for over thirty years at the Rock Street location. Jim Dailey has served as Mayor of the City of Little Rock for over ten years.

#### Tuf Nut Building- 423 East Third Street

At the time the advertisement for the Tuf Nut Company appeared in the 1927 Arkansas Gazette newspaper, another locally owned manufacturing company was constructing a building just one block to the east at 423 East Third Street. The business, Little Rock Tent & Awning, had outgrown their former space on Main Street and was constructing a large brick manufacturing building to house their expanded business.

Little Rock Tent & Awning Company was owned by local businessmen Vernon Jackson, President, Robin Nichols, Vice-President, and James Simpson, Secretary-Treasurer. The business which manufactured tents, custom made awnings, blinds, and other window fittings, had begun in 1917.

In 1930 the owners of Little Rock Tent & Awning bought the Tuf Nut Garment Manufacturing Company, relocated it to their building at 423 E. Third Street and combined the two businesses' manufacturing production. A three-story L-shaped addition was made to the building in 1940 as business operations expanded. The Little Rock Tent & Awning Co. and the Tuf Nut Garment Manufacturing Company operated in the building at 423 E. Third Street until the mid-1960s when the Little Rock Tent & Awning Company moved to a new location further south in the downtown. The Tuf Nut Garment Manufacturing Company remained in the uilding at 423 E. Third until the late 1970s when the company was closed. The building was thereafter used as a warehouse by an dustrial supply business located nearby, then vacated.

#### Significance

Both buildings located in the Tuf Nut Historic District are architecturally representative of the development and growth of a commercial/industrial district in downtown Little Rock. Prior to 1920 the blocks south of Little Rock's commercial center contained a mix of residences and small retail establishments. The only large commercial building was located at S. Rock and E.

Tuf	Nut	Historic	District
-----	-----	----------	----------

Pulaski County, AR

County and State

## United States Department of the Interior National Park Service

## **National Register of Historic Places Continuation Sheet**

Section number

8 Page

3

Third Streets where an ice cream factory once stood in the now vacant lots between the two Tuf Nut Buildings. The decade of the 1920s saw significant development in the areas south of Little Rock's commercial center. This era produced a number of industrial/manufacturing/warehouse buildings in this area of downtown, very little of which remains. The Fones Building at the corner of Rock and East Second Street, constructed in 1920 and the Terminal Warehouse Building at 500 E. Markham (NR listed 04-29-82) was constructed in 1926 are the only other remaining large commercial/industrial buildings in the area. Construction of U.S. Interstate 30 on the eastern edge of the area and subsequent development of service stations and motels distinctly changed the nature of the district. By the early 1990s development from the 1960s had been razed, leaving expanses of vacant blocks in the area. In the late 1990s a row of townhouses constructed in the 1970s were razed in the blocks south of the Tuf Nut Buildings for construction of a new downtown post office. Additional new multi-story office building construction is changing the character of the area as it evolves into an urban live and work neighborhood. Construction of the William Jefferson Clinton Presidential Library a few blocks to the east is scheduled for completion in 2004.

The vernacular industrial/manufacturing design of both Tuf Nut buildings' original form in the 1920s and additions in the 1940s was intended to be sturdy and functional rather than stylish. Bands of large multiple-pane awning windows span the elevations of both buildings. Only minimal decorative detailing is utilized on either of the buildings and their additions. The 1922 section of t Rock Street building features a decorative roof parapet, while the 1927 portion of the E. Third Street building is decorated with bands of cast concrete on the parapet and window ledges contrasting with the dark red brick.

The Tuf Nut Historic District, consisting of the Tuf Nut-Sterling-Dailey Building at 300-312 S. Rock Street and the Little Rock Tent & Awning-Tuf Nut Building at 423 East Third Street is being nominated to the National Register of Historic Places under Criterion A with local significance for its association with the development of manufacturing industry in downtown Little Rock's east side and under Criterion C with local significance as two of the few remaining examples of commercial/industrial buildings constructed in the area in the prosperous years of the 1920s, evolving commercially and architecturally with additions in the 1940s.

m			D.	
Tuf Nut	High	OTIC	1)191	TICT

Pulaski County, AR

County and State

### United States Department of the Interior

National Park Service

## National Register of Historic Places Continuation Sheet

	_	-		
Section number	9	Page	1	

#### **Bibliography**

Arkansas Gazette, October 10, 1927.

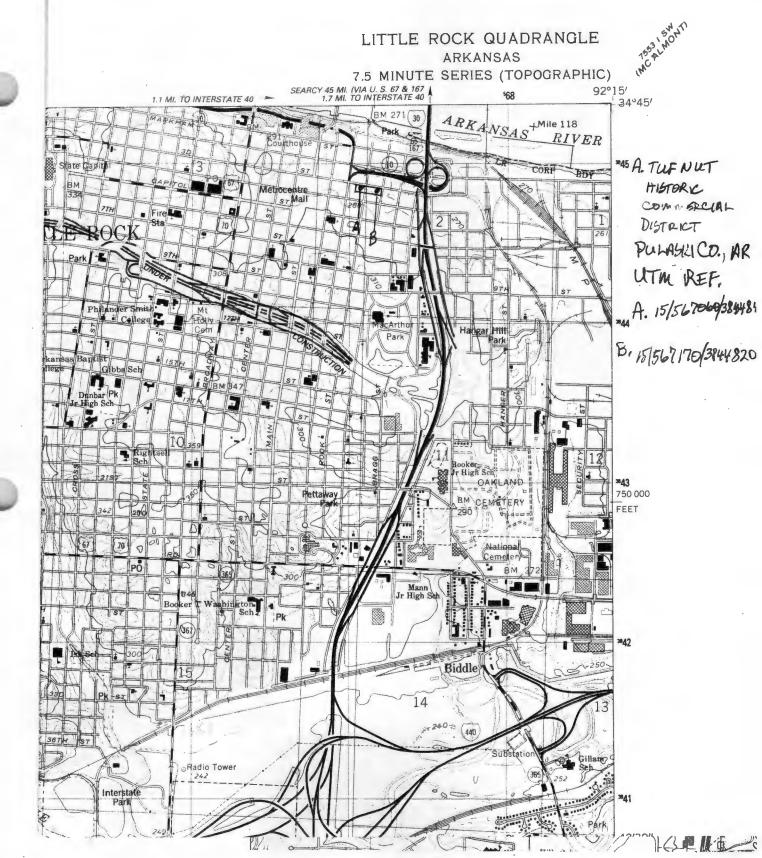
Dailey, Mrs. Dalton, Telephone interview by S. T. Smith, May 20, 1991.

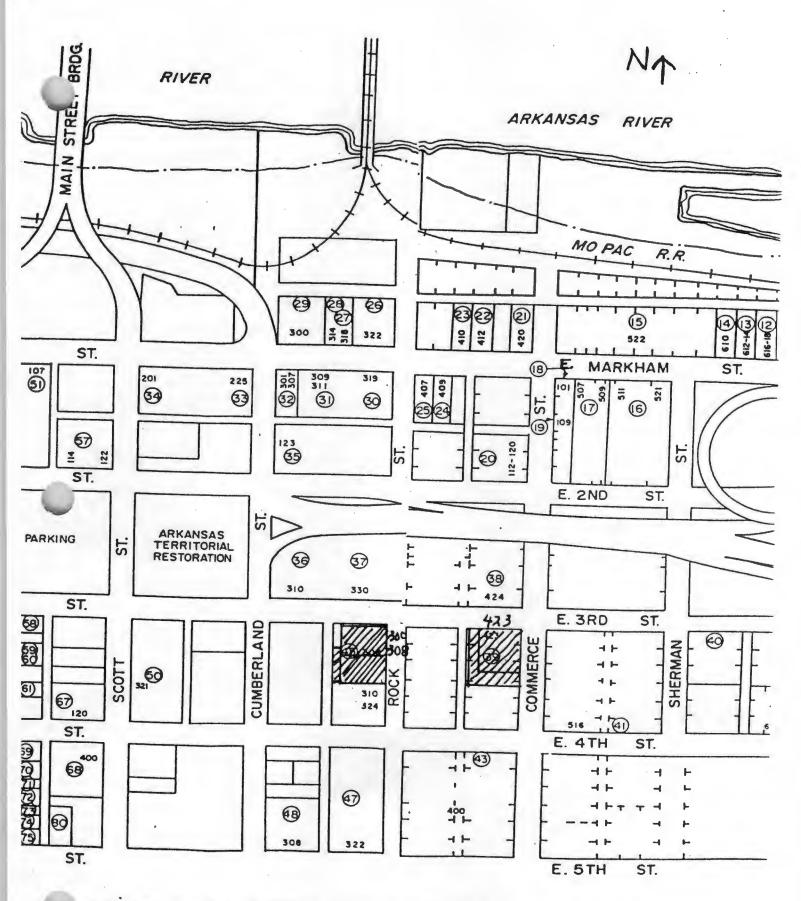
Insurance Maps of Little Rock, including Argenta and Pulaski Heights, Arkansas. Vol. I New York: Sanborn Map Co., 1913.

Insurance Maps of Little Rock and North Little Rock, Arkansas. Vol II. New York: Sanborn Map Co., 1939, 1947, 1952.

Little Rock City Directories, 1905 through 1990.

North Little Rock Chamber of Commerce, "Annual Publication", 1956.





Tuf Nut-Sterling-Dailey Building 300-312 S. Rock Street

Little Rock Tent & Awning-Tuf Nut Building
423 East Third Street



THE DUT HUTBRIC COMMERCIAL XISTRICT THE DUT - STERNING - DAILEY BLDG.


JULIASKI CO. AR

I'my Bearest

hobb/ acm

SHFP, LITTLE ROCK, AF

JOHNTH FOLCADE & EAST SIDE LOOKING SW




TUF DUT HOTORIC COMMERCIAL BUSINIST (TUT DUT - STEPLING - DAIL BY PLDG.) PULLABLE CO., AR

AME 1949

JOHN 1949

MATE LACE ROCK NA

FAST FRONDE LOOKING WORST



Tax Nut HISTORIC LOWING FACING BUSTALET (TUF DUT - STERLIDG - DAILEY BLDG.) PULLABERI CO., NA Juny Bossett 1999 1999

DEST FACARE DURTH SIDE LOOKING SE

WHAT LITTLE POUK, AR



THE MUT - STERLING - JAILES HERE! THE DUT KESTERIC COMMERCIAL BUT. A. SAM FACADE SOUTH SIDE SE 1999
SEP FULKSEL CO., DR



TURE DUT WETER OF YOUR SHOWL SLOWET THE DUT - STERKIET - CALLET FALS. N/ 150/ 224 19 0/48 PULL MOR! CO., AR June Co all com Subst Between

DEST PACATOS JOSHING TRAST



THE DUT HISTORIC COMMEDICIAL LIBTAR (THE DUT - STERLING - DOLLING BLDG.

Partable Co., AR. Nomy Bendett


July 1994

AHAPP LITTE POIL AR

SCHITTER LEGITIC SW



PORTH PACHES OF EAST SIDE DESTINA LEBKING ( LITTLE ROCK TENT AND AWANDS - TAT NUT BLOS) THE WAT INTORIC COMMERCIAL RUSTRUT AHPP LITTE ROCK AR FULL ASEL CO. FOR Amy Bernet June 1909



( LITTLE NOCK TEXT & HOUSING - Tur War Buba. RHTP - LITTE ROCK, MK. Park # SKI Co, AR COUNTY PACATE Away Benjett



LITTLE ROCK TENT & AWAINS - THE NOT BLOS Tak Dut Alstant C COMMERCINE KINTRET DEST FACADE LOOKING BAST DAYP, LITTED KOCK, AR PULNSKLI CO., AR Any Bernett 10 ME 1900



( LITTLE ROUN TENT & AWAINS - THE NUT BLOG. THE DUT HOUSE, WINNER MA TO STATE TAST FACADE LOOKING WEST INTO, LITTLE POCK, AR PaLASKI CD., NA Amy Bernett une 1999