United States Department of the Interior National Park Service

Jational Register of Historic Places Registration Form

This form is for use in nominating or requesting determinations for individual properties and districts. See instructions in *How to Complete the National Register of Historic Places Registration Form* (National Register Bulletin 16A). Complete each item by marking "x" in the appropriate box or by entering the information requested. If an item does not apply to the property being documented, enter "N/A" for "not applicable." For functions, architectural classification, materials, and areas of significance, enter only categories and subcategories from the instructions. Place additional entries and narrative items on continuation sheets (NPS Form 10-900a). Use a typewriter, word processor, or computer, to complete all items.

1. Name of Property							
historic name John Brow	vn Watson Memoria	al Library B	uilding				
other names/site number	Student Services	Center, R.C	. Childress Hall/J	E0202			
2. Location							
street & number 1200 No	orth University Driv	re				not for p	ublication
city or town Pine Bluff	, ,					□ v	icinity
state Arkansas	code AR	county	Jefferson	code	069	zip code	71601
3. State/Federal Agency C	ertification						
As the designated authority und request for determination of eliplaces and meets the procedura does not meet the National Regarder of Cartifying official Arkansas Historic Presentation of Federal agency and but In my opinion, the property comments.)	gibility meets the documal and professional requisiter criteria. I recomma locally. (See continual/Title eservation Program pureau does not meets does not meet does not meets does not meet does not does not meet does not does	nentation standarements set for end that this pro- action sheet for	ards for registering proin 36 CFR Part 60. In operty be considered sadditional comments.	pperties in the Nati	onal Register	of Historic meets	
	-				·		
State or Federal agency and b	pureau			***	•	<u> </u>	
4. National Park Service C	ertification						
I hereby certify that the property is: entered in the National Reg See continuation s determined eligible for the National Register. See continuation s determined not eligible for National Register. removed from the National Register. other, (explain:)	heet heet		Signature	of the Keeper			Date of Action

John Brown Watson Memorial Library Bldg. Name of Property	Jefferson County, Arkansas County and State		
5. Classification	· · · · · · · · · · · · · · · · · · ·		
wnership of Property cck as many boxes as apply) Category of Property (Check only one box)	Number of Resources within Property (Do not include previously listed resources in count.)		
☐ private ☐ building(s) ☐ public-local ☐ district	Contributing Noncontributing		
public-State site	l building		
public-Federal structure	sites		
☐ object	structure		
	objects		
	l Total		
Name of related multiple property listing (Enter "N/A" if property is not part of a multiple property listing.)	Number of Contributing resources previously listed in the National Register		
N/A	N/A		
6. Function or Use			
Historic Functions (Enter categories from instructions)	Current Functions (Enter categories from instructions)		
EDUCATION/library	RECREATION AND CULTURE/museum		
	COMMERCE/TRADE/business		
7. Description			
Architectural Classification	Materials		
(Enter categories from instructions) MODERN MOVEMENT/art deco	(Enter categories from instructions)		
MODERA INO A FIME IN 1/411 (1900)	foundation CONCRETE walls BRICK, STONE/Limestone		
	wans DRICK, STORE/LIMESTORE		
	roof OTHER		
	other SYNTHETICS/Plaster, METAL/Aluminum, STONE/Marble		

 $\begin{tabular}{ll} \textbf{Narrative Description} \\ \textbf{(Describe the historic and current condition of the property on one or more continuation sheets.)} \end{tabular}$

John Brown Watson Memorial Library Bldg. Name of Property	Jefferson County, Arkansas County and State		
8. Statement of Significance			
oplicable National Register Criteria rk "x" in one or more boxes for the criteria qualifying the property or National Register listing.)	Levels of Significance (local, state, national) State		
A Property is associated with events that have made a significant contribution to the broad patterns of our history.	Areas of Significance (Enter categories from instructions) Education		
B Property is associated with the lives of persons significant in our past.	Ethnic Heritage/Black		
C Property embodies the distinctive characteristics of a type, period, or method of construction or represents the work of a master, or possesses high artistic values, or represents a significant and distinguishable entity whose components lack individual distinction.	Period of Significance 1939-1955		
D Property has yielded, or is likely to yield, information important in prehistory or history.			
Criteria Considerations (Mark "x" in all the boxes that apply.) Property is: A owned by a religious institution or used for	Significant Dates N/A		
religious purposes. B. removed from its original location.	Significant Person (Complete if Criterion B is marked) N/A		
 C. birthplace or grave of a historical figure of outstanding importance. D a cemetery. 	Cultural Affiliation (Complete if Criterion D is marked) N/A		
☐ E a reconstructed building, object, or structure.			
F a commemorative property			
G less than 50 years of age or achieved significance within the past 50 years.	Architect/Builder McAninch and Anderson, Architect Rock City Construction Company, Builder		
Narrative Statement of Significance (Explain the significance of the property on one or more continuation sheets.)			
9. Major Bibliographical References			
Bibliography (Cite the books, articles, and other sources used in preparing this form on one o	r more continuation sheets.)		
Previous documentation on file (NPS): preliminary determination of individual listing (36 CFR 67) has been requested previously listed in the National Register Previously determined eligible by the National Register designated a National Historic Landmark recorded by Historic American Buildings Survey recorded by Historic American Engineering	Primary location of additional data: State Historic Preservation Office Other State Agency Federal Agency Local Government University Other Name of repository: The Nelson Architectural Group		

44,

John Brown Watson Memorial Library Bldg. Name of Property			n County, Arka	
		County and	d State	
0. Geographical Data				
creage of Property Less than one.				
UTM References Place additional UTM references on a continuation sheet.)				
15 590213 3789559 Zone Easting Northing		3 Zone 4 S	Easting ee continuation sho	Northing
Verbal Boundary Description Describe the boundaries of the property on a continuation sheet.)				
Boundary Justification Explain why the boundaries were selected on a continuation sheet.)				
1. Form Prepared By				
ame/title Elizabeth A. James/ National Register Historian				
			N	
rganization Arkansas Historic Preservation Program		date	November 2X	2005
5		date	November 28 (501) 324-97	
treet & number 323 Center Street, 1500 Tower Building	state	telephone Arkansas	(501) 324-97 zip code	
treet & number 323 Center Street, 1500 Tower Building ity or town Little Rock	state	telephone	(501) 324-97	789
treet & number 323 Center Street, 1500 Tower Building ity or town Little Rock dditional Documentation	state	telephone	(501) 324-97	789
treet & number 323 Center Street, 1500 Tower Building ity or town Little Rock dditional Documentation abmit the following items with the completed form:	state	telephone	(501) 324-97	789
treet & number 323 Center Street, 1500 Tower Building ity or town Little Rock dditional Documentation	state	telephone	(501) 324-97	789
ty or town Little Rock dditional Documentation bimit the following items with the completed form: tinuation Sheets	state	telephone	(501) 324-97	789
reet & number 323 Center Street, 1500 Tower Building ty or town Little Rock dditional Documentation bimit the following items with the completed form: ptinuation Sheets		telephone Arkansas	(501) 324-97	789
ty or town Little Rock dditional Documentation abmit the following items with the completed form: ntinuation Sheets A USGS map (7.5 or 15 minute series) indicating the property	's location	telephone Arkansas	(501) 324-97 zip code	789
ty or town Little Rock dditional Documentation abmit the following items with the completed form: ptinuation Sheets A USGS map (7.5 or 15 minute series) indicating the property A Sketch map for historic districts and properties having large	's location	telephone Arkansas	(501) 324-97 zip code	789
dditional Documentation bmit the following items with the completed form: about the following items with the completed form: A USGS map (7.5 or 15 minute series) indicating the property A Sketch map for historic districts and properties having large thotographs	's location	telephone Arkansas	(501) 324-97 zip code	789
ity or town Little Rock Additional Documentation ubmit the following items with the completed form: Itinuation Sheets A USGS map (7.5 or 15 minute series) indicating the property	's location	telephone Arkansas	(501) 324-97 zip code	789
dditional Documentation abmit the following items with the completed form: atinuation Sheets A USGS map (7.5 or 15 minute series) indicating the property A Sketch map for historic districts and properties having large hotographs Representative black and white photographs of the property dditional items	's location	telephone Arkansas	(501) 324-97 zip code	789
dditional Documentation abmit the following items with the completed form: utinuation Sheets A USGS map (7.5 or 15 minute series) indicating the property A Sketch map for historic districts and properties having large hotographs Representative black and white photographs of the property dditional items heck with the SHPO or FPO for any additional items.)	's location	telephone Arkansas	(501) 324-97 zip code	789
treet & number 323 Center Street, 1500 Tower Building ity or town Little Rock dditional Documentation abmit the following items with the completed form: utinuation Sheets A USGS map (7.5 or 15 minute series) indicating the property A Sketch map for historic districts and properties having large hotographs Representative black and white photographs of the property dditional items theck with the SHPO or FPO for any additional items.)	's location	telephone Arkansas	(501) 324-97 zip code	789
additional Documentation about the following items with the completed form: attinuation Sheets A USGS map (7.5 or 15 minute series) indicating the property A Sketch map for historic districts and properties having large thotographs Representative black and white photographs of the property dditional items heck with the SHPO or FPO for any additional items.)	's location	telephone Arkansas	(501) 324-97 zip code	789
ity or town Little Rock Additional Documentation Submit the following items with the completed form: Submit the following items with the completed form: Submit the following items with the completed form: A USGS map (7.5 or 15 minute series) indicating the property A Sketch map for historic districts and properties having large thotographs Representative black and white photographs of the property dditional items Check with the SHPO or FPO for any additional items.) Toperty Owner Complete this item at the request of SHPO or FPO.)	's location	telephone Arkansas	(501) 324-97 zip code	789

Paperwork Reduction Act Statement: This information is being collected for applications to the National Register of Historic Places to nominate properties for listing or determine eligibility for listing, to list properties, and to amend existing listing. Response to this request is required to obtain a benefit in accordance with the National Historic Preservation Act, as amended (16 U.S.C. 470 et seq.)

Estimated Burden Statement: Public reporting burden for this form is estimated to average 18.1 hours per response including time for reviewing instructions, gathering and maintaining data, and completing and reviewing the form. Direct comments regarding this burden estimate or any aspect of this form to the Chief, nistrative Services Division, National Park Service, P. O. Box 37127, Washington, DC 20013-7127; and the Office of Management and Budget, Paperwork 20013-7127; and the Office of Management and Budget, Paperwork 20013-7127; and the Office of Management and Budget, Paperwork 20013-7127; and the Office of Management and Budget, Paperwork 20013-7127; and 2

John Brown Watson Memorial Library Bldg.	
Name of Property	_

Jefferson County, Arkansas
County and State

United States Department of the Interior National Park Service

National Register of Historic Places Continuation Sheet

Section number 7 Page 1

SUMMARY

The John Brown Watson Memorial Library Building is located on the northeast side of the University of Arkansas at Pine Bluff campus in Pine Bluff, Jefferson County, Arkansas. In 1939 it was known simply as the "Library Building" and was named after John Brown Watson in 1958. The John Brown Watson Memorial Library is a two-story art deco style cream brick and concrete structure designed by McAninch and Anderson, built in 1939 by Rock City Construction Company.

ELABORATION

The Watson Memorial Library is unique on the University of Arkansas Pine Bluff campus because it is the only building on campus clad in cream brick. The base of the building is defined by several courses of red brick with red mortar wrapping around the entire building. The building is also accented by two bands of alternating courses of cream and red brick sandwiched between limestone courses. These bands define the fline, massing, and floor levels as well as add style to the building façade. The Art Deco style is also carried out in sculptural relief panels, lintels, and frieze work found around the building. The building has replacement windows and doors which are reflective of the original configurations and have thus not gravely affected the historic appearance of the library. Presently, the building houses the University Museum, Title III Program, and University Relations office with a lounge, conference room, and break rooms.

South Elevation - Front

The south façade is the main façade of the building. A set of bronze lions set atop red brick columns with concrete caps followed by a small seating area (not attached to the building) lead to the front door. This façade is faced with matte-face cream brick. The two story building has several decorative masonry features. The base of the building is defined by trim of red brick and red tinted concrete. The façade is organized into three separate masses. Each sits on a different plane. The block to the far left sits forward the most. This block stands two stories high and has two decorative bands of brick defining the floor levels. The brick bands are composed of a pattern of horizontal limestone rows sandwiching seven alternating courses of red and cream brick. The first floor hosts a large window opening with six modern fixed-pane windows in a two-by-three configuration filling the space. An identical window fills the wall space on the second floor. Each window has a limestone sill and they are separated by a band of the patterned brick. The second patterned band is above the second story window and extends to the top of the building, much like a frieze.

The next section of the south façade is setback from the first, and is the main entrance to the building. It is nearly a half story higher than the previous section, helping to make it the focal point of the front façade.

patterned band of brick visually separating the first and second floors carries over to this block of the adding. However, the band remains on a continuous plane so it acts as a cover for the front door entrance. The band extends the length of this block of the building and terminates in a moderne curve at the far right corner. The front door is centered on this plane of the wall. The door is not original to the building, yet it

John Brown	Watson	Memorial	Library	Bldg.	
					-

Jefferson County, Arkansas
County and State

United States Department of the Interior National Park Service

National Register of Historic Places Continuation Sheet

Section number	7	Page	2	
section number	/	rage	4	

does reflect the original configuration of double doors, sidelights and transom. It consists of two tinted glass panel doors flanked by a grid of twelve glass panes and aluminum and a six pane glass transom above. The second story wall has a large window opening with limestone sill and eight modern fixed pane windows in a two-by-four configuration. A carved limestone band runs across the façade marking the height of the façade section to the left. A matching band runs across the top of the building on this section. There are four square art deco inspired limestone panels laid in the brick between the bands. The panels are centered above each of the four fixed window panes in the opening below.

The final section of the south façade is to the right of the main entrance and is only one and a half stories high. However, this section is longer than the combined length of the first two. Six large windows along this wall indicate that it was the intended reading room for the building when it served as a library. The windows presently consist of two fixed-pane modern windows with one sitting atop the other. The window openings are nearly a full story high and have limestone sills and lintels. The lintel on each window has a round sculptural element stylistically similar to the panels found in various locations on the façade. There

decorative limestone panels centered above the windows along this wall. The roofline also has limestone min matching that on the previous section. There is a small section of wall on the far left side of this façade that is taller than the rest. It is approximately an extra half story in height. This is the only visual evidence of since reversed alterations to the roofline done in the 1970s. The present addition remains as it accommodates stairs and an elevator inside the building.

West Elevation - Left Side

The west façade serves as the secondary entrance to the building, mainly serving those coming from the adjacent parking lot. This façade of the building has three visually distinct sections. The section to the far left is the shortest of the three. It is just one story high and is capped with a band of alternating courses of red and cream brick sandwiched between two rows of limestone. Centered on the wall are two window openings with four modern fixed-pane windows in a two by two configuration. Each has a limestone sill.

The section to the immediate right is the focal point of this façade. It extends forward from the remainder of the façade and stands a full two stories high. A door is centered on this section of wall on the first floor. The door is aluminum with a small tinted glass panel on the top right side and a maroon awning above. Centered between the first and second floor above the door is a window opening (the odd location of the window suggests that the door below leads into a stairwell). The opening contains two modern square fixed-pane windows. A small rectangular sculptured panel is laid in the brick above the window. This section is capped with a band of cream and red brick.

section of the façade to the far right is also a full two stories high. However, this section is set back nom the middle section and is on the same plane as the far left end. There are eight window openings along this section of the wall. There are four on the first floor and four on the second, all vertically aligned. The four

John Brown	Watson Memorial Library Bldg.	
Name of Pro	perty	_

Jefferson County, Arkansas

County and State

United States Department of the Interior National Park Service

National Register of Historic Places **Continuation Sheet**

Section number 7 Page 3

openings to the far left each contain two square modern fixed-pane windows stacked one atop the other. The remaining four windows are clustered on the right end of the façade and contain four square modern windows in a two by four configuration. All windows have limestone sills. This section is also defined by the bands of red and cream brick which wrap around from the front of the building. There is a band between the first and second floors which wraps around from the front and terminates at the middle section of this façade. Another band is at the top of the second floor continuing from the front side and onto the middle section. Historically, a larger limestone frieze was located on this façade, but it was later moved to the east façade after the renovation project around 1970.

North Elevation - Back

The north façade is the rear of the building. Like the other facades, it is a composition of various planes and wall heights. It has four defined sections. The section to the far left is set back the most and is plain. It is one and a half stories tall and has a single metal door to the right side. This section is a later addition and ases a stairwell. However, it is a seamless addition and nearly exactly matches the rest of the building. To the right of this section is another section that is one and a half stories high. This section has four window openings evenly spaced along the wall. Each has two modern square fixed-pane windows stacked on top of each other filling the window openings. They also each have concrete sills and lintels as well as rectangular sculptural panels centered in the wall space above. The wall is capped with a limestone frieze.

The next section of wall is slightly shorter than the previous two; however, it still accommodates one and a half stories. Centered on this section of wall are eight sets of narrow windows consisting of rectangular tinted glass panes above and below a rectangular concrete panel. There is a limestone frieze topping this section of wall as well

The final section of this wall is to the far right and is the shortest of the four sections on this side of the building. The band of cream and red brick continues from the west façade to this section and terminates at its left end. Beneath the band is a window opening centered in the wall space. This opening has six modern fixed pane windows in a two by four configuration. The window has a limestone sill.

East Elevation - Right Side

The east elevation is the most austere side of the building. Like the other elevations, it is characterized by several different planes. However, on the east side this is primarily the case due to the aforementioned stairwell addition, rather than intentional design. The addition is centered on the middle of the original east wall. The east face of the addition has a limestone sculptured panel that was on the original east wall, but removed when the addition was built and reaffixed to the new wall. There are no doors or windows

John Brow	n Watson Memorial Library Bldg.	

Jefferson County, Arkansas
County and State

United States Department of the Interior National Park Service

National Register of Historic Places Continuation Sheet

Section number	7	Page	4	

along this wall. The other notable feature of the east elevation is the decorative limestone frieze. It was moved from the west wall of the building, and it is more ornate than the frieze on the remaining sides of the building. It has a sun and sunray relief pattern. There is another east facing wall to the far right of the wall described above. This section of wall is one and a half stories tall. It has a large square vent opening on the far left side, with a metal louvered screen in the opening. There are four window openings on the right side of the wall. They are configured in identical sets of two. Each set has a lower and upper window opening. All have two modern fixed-pane windows set one atop the other within the opening. Each opening has a limestone sill.

Interior

In the early 1970s the library was renovated as part of a campus wide project to update facilities. These alterations were later reversed. According to the Nelson Architectural Group, the architectural firm that did the most recent renovation, a portion of the second floor that was added in the 1970s renovation was removed; a new HVAC system was installed along with new lighting, plumbing fixtures, piping, ceilings and or coverings. The Italian marble in the reception hall, molded plaster trim and ceilings, and the plaster rosettes in the lobby have also been restored. A wireless system, new signage and a new elevator has been installed along with handicap access on the south and west façades. The old reading room has been transformed into a reception hall and lounge. The other spaces have been transformed into office spaces, a conference room, gallery, and museum. The original aluminum handrail that is attached to the stairs (considered modern for the era) is still there.

INTEGRITY

The building has maintained much of its integrity through the years, but not without going through a great deal of change. The aforementioned renovation from the 1970s added a pitched metal roof that significantly changed the character of the building. The metal roof added weight that eventually caused structural damage. A transitional roof structure was added to facilitate access to the added second floor of the original second floor. A stairway was also added on the east end at that time. Windows and doors throughout the building were replaced, the Art Deco band articulating the roofline was disrupted, and the overall proportions of the structure were impacted by the addition of the pitched metal roof. However, much of the 1970s renovation has been reversed due to preservation efforts by the University of Arkansas at Pine Bluff. The restoration was completed in 2003. It included a return to the original roofline through removal and replacement of the pitched metal roof with a membrane roof. Windows and doors could not be identically replaced; however modern materials were used and installed in the original configuration. Additional work included restoration of masonry and stone and repair of structural damage caused by the metal roof. The entire current renovation was done by the Nelson Architectural Group and was contracted by Carson and Associates.

John Brown	Watson	Memorial Library	Bldg	

Jefferson County, Arkansas
County and State

United States Department of the Interior National Park Service

National Register of Historic Places Continuation Sheet

Section number 8 Page 1

SUMMARY

In 2000 the University of Arkansas at Pine Bluff (UAPB) began the process to nominate the John Brown Watson Library to the National Register of Historic Places. The Arkansas Historic Preservation Program determined that the building was not eligible for the National Register due to extensive alterations resultant from the 1970s building renovation. In response to this decision UAPB began a project to restore the building. The restoration was completed in 2003 and has made the building eligible for National Register listing. The John Brown Watson Memorial Library Building is being nominated to the National Register of Historic Places with **statewide significance** under **Criterion** A because it is the first free standing library to be built on the Arkansas Mechanical and Normal College (now the University of Arkansas at Pine Bluff) campus and is associated with education in Pine Bluff. The John Brown Watson Memorial Library is being nominated with **statewide significance** because of its association with the University of Pine Bluff which is widely considered the premier African American higher educational institution in the state of Arkansas. It is best example of a historic educational library with African American heritage in Arkansas.

ELABORATION

The first established settlement in Pine Bluff is recorded around 1819 when Joseph Bonne built a cabin on the south side of the Arkansas River on a bluff covered in pine trees. James Scull established himself on the north side of the river a few years later, and was appointed postmaster of Pine Bluff in 1828. The following year, Jefferson County was established from parts of Pulaski and Arkansas Counties, and Pine Bluff was the natural choice for county seat.

The city of Pine Bluff was incorporated on December 12, 1848, after which the city began more rapid development. Between 1850 and 1870, Pine Bluff grew immensely and industry became an important part of the local economy. In 1873 the Little Rock, Pine Bluff and New Orleans Railroad connected Pine Bluff to the Mississippi River, greatly improving their possibility of exporting manufactured goods.

The success and growth of Pine Bluff made it a logical place for a higher education facility. In 1873 the University of Arkansas at Pine Bluff was established by an act of the Legislature as a branch of the Arkansas Industrial University (now the University of Arkansas). It opened with seven students as Branch Normal College on September 27, 1875. In 1882 the state designated funds contributed to the construction of the school's first building on a fifty-acre plot just outside the city. The two-story brick structure operated as the whole of Branch Normal College until 1927 when the school began an expansion project.

governor appointed an independent board of trustees for the school. The state appropriated \$275,000 for construction of a new physical plant just outside of town. The remaining funds came from the General

John Brown	Watson	Memorial	Library	Bldg.	
Name of Pro	perty				

Jefferson County, Arkansas
County and State

United States Department of the Interior National Park Service

Aational Register of Historic Places Continuation Sheet

Section	number	8	Page	2	

Education Board and the Rosenwald Fund, giving \$183,000 and \$33,000 respectively. By 1929 the school became a standard four-year degree granting institution and was certified as a standard four-year college in 1933. In 1935 a new building program allowed for construction of new residences for instructors and a gymnasium. The John Brown Watson Memorial Library was built in 1938-1939 as part of the next building phase which included its construction along with two new dormitories. During the late 1940s a building project began which eventually doubled the size of the campus, and established it as an important educational facility in the state. The school was then called the Arkansas Agricultural, Mechanical and Normal College. In 1972 it merged with the University of Arkansas and became the University of Arkansas at Pine Bluff.

The John Brown Watson Memorial Library Building was part of a PWA construction project. A grant of \$89,960 was allotted for its construction, while the estimated cost was set at \$200,522. A contract of \$185,768 was awarded on August 29, 1938 and construction began September 2, 1938. The Art Deco style two-story structure of matte-face cream color brick was originally built as the library on campus. The library eks, reading room, periodical room and offices were located on the first floor. The second floor housed the department along with classrooms and offices. The rear wing contained the workroom with book stacks on the second level. The building was simply known as the Library Building until 1958 when it was renamed in honor of the late university president John Brown Watson.

The library effectively served the campus for nearly thirty years when talk of expansion began. After lengthy consultations, the estimated costs of an annex to the library sufficient to handle projections through 1980 were deemed impractical. It was then decided most feasible to construct a new building. After the library moved to its new facilities in 1968, the former library space (first floor) was used to house the Financial Aid offices and later other services including Student Affairs, University College, Counseling, Testing and Assessment. The building underwent a major renovation during the 1970s when the school began a renovation on all existing buildings on campus.

The building continued to serve the needs of students until the fall of 2003 when it was again renovated to house the University Museum, a conference room and a reception hall. The building also houses the Office of University Relations and Development and the Title III program. The facilities for each of these programs include a suite of offices, a workroom and break room. The museum also has a large exhibition room, archival document room and office spaces. The building received a new name as part of the 2003 renovation. It was rededicated as R.C. Childress hall after Dr. Rufus C. Childress, a prominent leader in education development and reform in Arkansas. The more recent 1968 library building now bears the name John Brown Watson Memorial Library. However, many people on campus still refer to the building as the Watson Library Building and took little notice of the name change.

John Brown	Watson	Memorial	Library	Bldg.	

Jefferson County, Arkansas

County and State

United States Department of the Interior National Park Service

National Register of Historic Places Continuation Sheet

Section number 8 Page 3

STATEMENT OF SIGNIFICANCE

In 2000 the University of Arkansas at Pine Bluff (UAPB) began the process to nominate the John Brown Watson Library to the National Register of Historic Places. The Arkansas Historic Preservation Program determined that the building was not eligible for the National Register due to extensive alterations resultant from the 1970s building renovation. In response to this decision UAPB began a project to restore the building. The restoration was completed in 2003 and has made the building eligible for National Register listing. The John Brown Watson Memorial Library Building is being nominated to the National Register of Historic Places with **statewide significance** under **Criterion A** because it is the first free standing library to be built on the Arkansas Mechanical and Normal College (now the University of Arkansas at Pine Bluff) campus and is associated with education in Pine Bluff. The John Brown Watson Memorial Library is being nominated with **statewide significance** because of its association with the University of Pine Bluff which is widely considered the premier African American higher educational institution in the state of Arkansas. It is the best example of a historic educational library with African American heritage in Arkansas.

John Brown	Watson Memorial Library	Bldg.

Jefferson County, Arkansas
County and State

United States Department of the Interior

National Park Service

National Register of Historic Places Continuation Sheet

Section number 9 Page 1

BIBLIOGRAPHY:

Archives of Mr. Henri Linton, UAPB Art Department, 1939.

Correspondence from Mr. Edward Fontenette, UAPB Library, 1939.

University Archives, University Museum and Cultural Center.

Correspondence from The Nelson Architectural Group.

	PRIV.				
John	Brown	Watson	Memorial	Library	Bldg.

Jefferson County, Arkansas
County and State

United States Department of the Interior National Park Service

National Register of Historic Places Continuation Sheet


Section number 10 Page 1


LEGAL BOUNDARY DESCRIPTION


From a point at the intersection of University Drive and John Kennedy Drive proceed westerly 165 feet along John Kennedy Drive to the point of beginning. From the point of beginning proceed southerly 103.1 feet, thence proceed westerly 123.7 feet, thence proceed northerly 103.1 feet, thence proceed easterly 123.7 feet to the point of beginning.


BOUNDARY JUSTIFICATION


This boundary includes the John Brown Watson Memorial Library and its immediate setting.











JOHN BROWN WATSOM MEMORIAL LIBRARY PINE BLUFF, JEFFER CO., AR PINE BLUFF QUADRANGLE UTM: 15/590213/378789 ARKANSAS-JEFFERSON CO. 7.5 MINUTE SERIES (TOPOGRAPHIC) 92000 R 10 W 2'30" R 9 W. 589: 1 990 000 FEET 1 590 34°15′ - 8-2 25 3790 Drive in OAKLAND PARK Townsend Sch 3789 ٦Ì GRACELAND CEMETERY Brump Bayou Park SARACEN 570 000 Oakland Maler Ch Com FEET Park T. 5 S 3788 West End 2 12TH Lakeside Sch