LISTED 09/05/91

United States Department of the Interior National Park Service

National Register of Historic Places Registration Form

This form is for use in nominating or requesting determinations of eligibility for individual properties or districts. See instructions in *Quidelines for Completing National Register Forms* (National Register Bulletin 16). Complete each item by marking "x" in the appropriate box or by entering the requested information. If an item does not apply to the property being documented, enter "N/A" for "not applicable." For functions, styles, materials, and areas of significance, enter only the categories and subcategories listed in the instructions. For additional space use continuation sheets (Form 10-900a). Type all entries.

and the second s			
. Name of Property	and the second s		
storic name	Woodson, Arthur W.,	House	
her names/site number	Resource # WH2286		
		- 70	
Location			A
			not for publication N/A
	sr Arch		
y, town Searcy			
Arkansas (code AR county White	code 1.	45 zip code 7214
A1 10 A			
Classification			
vnership of Property	Category of Property		ources within Property
private	x building(s)	Contributing	Noncontributing
public-local	district	_1	buildin gs
public-State	site		altes
public-Federal	structure		structures
	object		objects
		1	Total
	H-11	Alumbas at assi	
vme of related multiple proper			ributing resources previously
istoric and Architectof White County, Arka	neas Resources	listed in the Na	tional Register <u>N/A</u>
State/Federal Agency Co	rtification		
Cathun.	# Bright		5-13-90
Signature of certifying oficial Arkansas Hi	storic Preservation Program		Date
State or Federal agency and bur	Beu		
In my opinion, the property	meets does not meet the National	Register criteria. 🗌 See	continuation sheet.
Signature of commenting or other	r official		Date
State or Federal agency and burn	PAU		
National Park Service Co	rtification		
hereby, certify that this proper	ty ls:		
entered in the National Regis			
See continuation sheet.). (P) .		
_—	otional		
determined eligible for the N			
Register See continuation			
determined not eligible for th	e		_
Vational Register.	•		
- 1			
removed from the National F	egister.		
other, (explain:)			
	Clanatur	e of the Keener	Date of Action

6. Function or Use			
Historic Functions (enter categories from instructions) Domestic/ Single Dwelling	Current Functions (enter categories from instructions) Domestic/ Single Dwelling		
7. Description			
Architectural Classification (enter categories from instructions)	Materials (enter	r categories from instructions)	
Late 19th and 20th Century American Movements/ Craftsman	foundation walls	stone brick	
	roof	asphalt shingle	

Describe present and historic physical appearance.

8. Statement of Significance		
Certifying official has considered the significance of this	property in relation to other properties: statewide in the state of the properties is a state of the properties of the properties of the properties is a state of the properties of the	
Applicable National Register Criteria A B	☑c □D	
Criteria Considerations (Exceptions)	C D E F G	
Areas of Significance (enter categories from instructions ARCHITECTURE	Period of Significance Significance 1923 192	ant Dates 23
	Cultural Affiliation N/A	
Significant Person N/A	Architect/Builder Woodson, Arthur W.	

9. Major Bibliographical References	
See 'Historic and Architectural Resources	of White County, Arkansas," Section 뭐.
Previous documentation on file (NPS):	See continuation sheet
preliminary determination of individual lieting (36 CFR 67) has been requested previously listed in the National Register previously determined eligible by the National Register designated a National Historic Landmark recorded by Historic American Buildings Survey # recorded by Historic American Engineering Record #	Primary location of additional data: State historic preservation office Other State agency Federal agency Local government University Other Specify repository:
40. On a graphical Bake	
10. Geographical Data	
Acreage of property UTM References A	B Zone Easting Northing D See continuation sheet
Verbal Boundary Description	
Boundary Justification	X See continuation sheet
•	X See continuation sheet
11. Form Prepared By	
name/NNe Kenneth Story, National Regis	
organization Arkansas Historic Preservation Pro	
street & number 225 F. Markham, Suite 300	telephone <u>501-3/1-2/63</u> etale <u>Arkansas</u> zip code <u>7220</u>
city or townLittle Rock	

United States Department of the Interior National Park Service

National Register of Historic Places Continuation Sheet

Section	number	7	Page	1

Description

The Arthur W. Woodson House is a single story, structural brick wall Craftsman residence. The gable roof of the main house intersects with the perpendicular gable of the carport to form an irregular plan. A single, exterior brick chimney is placed against the side wall at the rear of the carport. The roof material is composition shingle, the walls are brick, and the continuous foundation is constructed from stone.

The northern or front elevation is composed of the symmetrical, gable end of the house, and in front of which a low, hipped roof porch extends to the east, a parallel, gable roof entrance porch projects near the edge of the western wall, and a perpendicular, gable roof carport extends toward the west. The front of the house features two entries, one directly behind the entrance porch and one to the east, and both have multi-pane wood doors. The wall is fenestrated with an assortment of eight-over-one wood sash windows and pairs of eight-pane casement windows. The porches are low, decorated with exposed rafters, and supported by pairs of squat wood columns with slanted sides and capitals set upon pairs of connected brick piers. The porch pediment is decorated with thin exposed beams in the comice and clearly displays the broad sills which rest upon the columns and support the porch roof. The porch roofs display various cornice lines.

The western elevation is fenestrated with one pair of casement windows to the north of the asymmetrically-stepped exterior brick chimney and an assortment of casement and wood sash windows to the south. The eastern elevation is similar, with the exception that a gable roof bay projects from the wall near the southern end of the building.

The southern elevation is seven bays in length, with four small windows to the east, two larger windows to the west, and an entry separating the two types.

The Arthur W. Woodson House has suffered virtually no alterations and is in excellent condition.

United States Department of the Interior National Park Service

National Register of Historic Places Continuation Sheet

Section number _	8	Page _	<u>1</u>

Significance Criterion C, local significance

The Arthur W. Woodson House (Part E, Historic Context #4) is the best example in this neighborhood of Searcy of a single story, structural brick wall Craftsman style bungalow. Though the plan of the house itself is actually rather balanced and symmetrical, it is the porches and carport which not only unbalance the plan but which transform the principal elevation of the house into a jumble of varying cornice lines, roof shapes, and unsettling intersections. The ultimately picturesque impression with which the viewer is left is the result of the deft handling of these forms and their placement relative to one another.

As such, the Arthur W. Woodson House, in addition to its obvious merits as a Craftsman design, stands as a particularly good example of the first phase of the evolution of Craftsman house design in White County, when the aesthetic was still relatively new and the resulting designs drew more directly from the design ethos which stressed rambling, functional plans, picturesque elevations of various indigenous materials, and low, spreading eaves which emphasized the design's site and inevitable relationship with the earth.

United States Department of the Interior National Park Service

National Register of Historic Places Continuation Sheet

Section number	10	Page1	

Acreage of property: Less than one

UTM References:


A 15/613950/3901280


Verbal Boundary Description:

The northern 203.94 feet of the eastern 79.5 feet of Lot 5, Baker Subdivision of the Jones Addition to the Town of Searcy.

Boundary Justification:


This boundary includes all the property historically associated with this resource.









Here all and all all all at the annual and all all and an annual an annual and an annual an an







1-3

