United States Department of the Interior

National Park Service

SE0329

For NPS use only

National Register of Historic Places Inventory—Nomination Form

received date entered

See instructions in How to Complete National Register Forms Type all entries—complete applicable sections

Name			
historic Mays General Store			
and or common Gilbert General	Store		
2. Location			
street & number Front Street, P.	0. Box 45	N	∠ A not for publication
city, town Gilbert 36	N/A vicinity of		
state Arkansas code	e 05 county	Searcy	code 129
3. Classification			Ġ.
Category Ownership A district public X building(s) private structure both site Public Acquisition object N/A in process being considered	Status _X_ occupied unoccupied work in progress Accessible yes: restricted _X yes: unrestricted no	Present Use agriculture commercial educational entertainment government industrial military	museum park private residence religious scientific transportation other:
name Vernon N. and Elizabet street & number P. O. Box 53	h A. Grove		
city.town Gilbert	N/A vicinity of	state	Arkansas
5. Location of Leg	al Description	on	
courthouse, registry of deeds, etc.	earcy County Courtho	ouse	
street & number Marshall Square	_		
city, town Marshall		state	Arkansas
6. Representation	in Existing 9	Surveys	
title N/A	has this pro	perty been determined eli	gible? yes no
date		federal stat	e county local
depository for survey records			
city, town		state	

Condition — excellent — good — ruins — unexposed Check one — voriginal site — moved date — moved date

Describe the present and original (if known) physical appearance

SUMMARY

Mays General Store, a one story red brick structure, actually consists of two buildings identical in plan and elevations, that were joined in 1906. The south building was constructed in 1901 and the north building was added in 1906, at which time the north wall of the 1901 store was removed. Though their symmetrical front facades are identical in their configuration, the brickwork of each storefront is detailed differently. Thus, while the store has been one large building since 1906, its front elevation reads as two individual storefronts.

ELABORATION

Erected for Billy Mays, the first half of Mays General Store in Gilbert was constructed in 1901. Because of his thriving business, Mays attached a second building in 1906, and by removing the north wall of the first building, achieved a large, undivided interior space for his store. The building has a flat roof that is gently sloped from the front to the rear. Each of the storefronts have slightly recessed central entrances with double wood and glass doors with three-light transoms. A fixed two-light window is positioned above each door transom. The angled walls of the recessed entrances have narrow one-over-one fixed windows with two-light transoms. Large four-light fixed windows rest on limestone sills on either side of the entrances. A continuous parapet joins the two storefronts, beneath which four buff brick designs embellish the 1901 storefront and a row of headers details the 1906 facade. The side elevations are continuous, uninterrupted brick walls without fenestrations. The rear of each storefront has a door with a two-light transom, flanked on either side by a four-over-four double-hung window.

The interior of the store was constructed with a wood ceiling and wood plank floor, the latter of which was replaced with concrete during the 1930's. The north and south walls are lined with hardwood shelves which are original, as are the tables, bins, display cases, glass show cases, cash register and safe, all of which are in use today.

Alterations to Mays General Store include the removal of the original porch and its replacement with a cement porch during the 1930's. Additions to the later porch include a tin roof in 1979 and oak steps and cedar handrails in 1981. Two partitions at the southeast corner of the store interior have been added to create a small office.

9. Major Bibliographical References

National Geographic, March, 1977

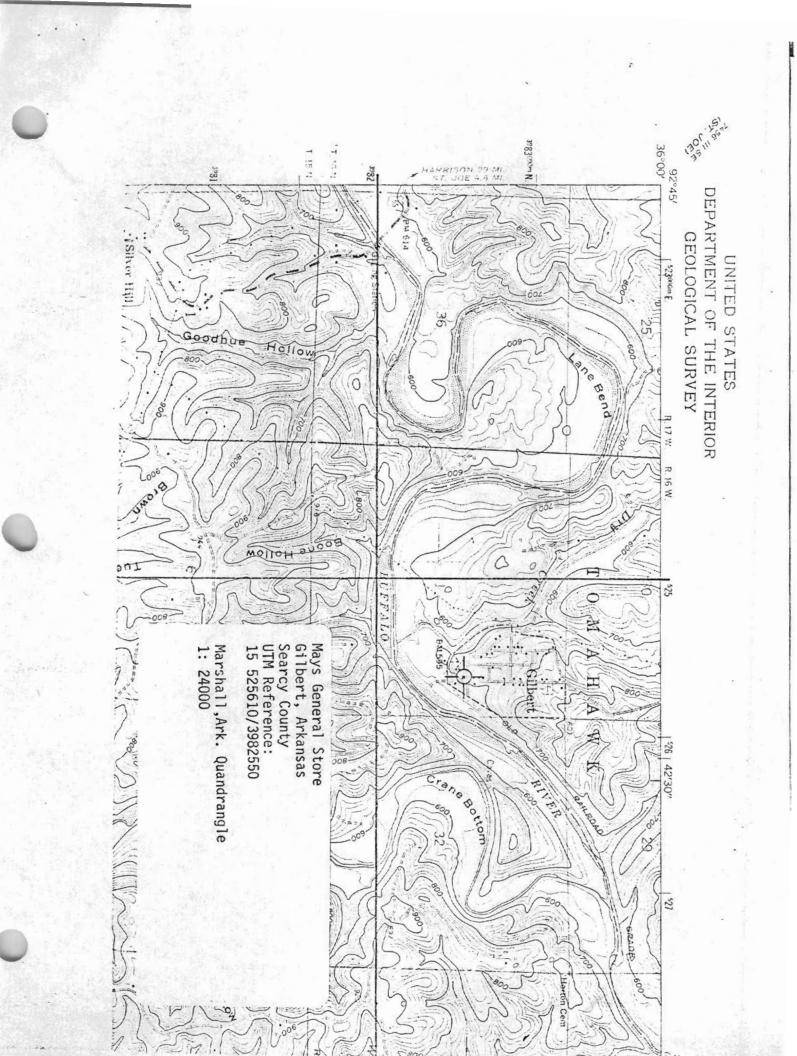
10. Geograph	ical Data			
Acreage of nominated property . Quadrangle nameGilbert UTM References	Less than 1 acre		Quadrang	1:24000
	orthing	B Zone Tolumber B Zone H	Easting .	Northing Lilian
Verbal boundary description	and justification			
Lots 11, 12, 13, of Gilbert, Arkans	14, 15, 16, 17, 18 sas	, 19, 20 of B1	ock 9 of the	original town
List all states and counties state N/A	for properties overlap code	ping state or cou	inty boundaries	code
state	code	county		code
11. Form Pres	Grove (ed. by AHPF	staff)		\
	Grove (ed. by AHPI	dat	4.000	1983 349-2648
name/title Vernon N. organization N/A	Grove (ed. by AHPI	dat	phone 501-	7
name/title Vernon N. organization N/A street & number P. O. Bo city or town Gilbert	Grove (ed. by AHPI	dat tele sta	phone 501- te Arkansas	7
name/title Vernon N. organization N/A street & number P. O. Bo city or town Gilbert 12. State Hist The evaluated significance of thi national As the designated State Historic	Grove (ed. by AHPI OX 53 OTIC Presel s property within the state stateX Preservation Officer for	tele sta Vation C le is: local the National Histori	phone 501- te Arkansas	349-2648 Certification ct of 1966 (Public Law 89-
name/title Vernon N. organization N/A street & number P. O. Bo city or town Gilbert 12. State Historic As the designated State Historic 665), I hereby nominate this propactording to the criteria and pro-	Grove (ed. by AHPI OX 53 COTIC Presel s property within the state state X Preservation Officer for serty for inclusion in the local contents of th	tele sta Vation C le is: local the National Histori	phone 501- te Arkansas Officer C	349-2648 Certification ct of 1966 (Public Law 89-
name/title Vernon N. organization N/A street & number P. O. Bo city or town Gilbert 12. State Hist The evaluated significance of thi	Grove (ed. by AHPI OX 53 COTIC Presel s property within the state state X Preservation Officer for berty for inclusion in the licedures set forth by the left er signature	tele sta Vation C le is: local the National Histori	phone 501- te Arkansas Officer C	349-2648 Certification ct of 1966 (Public Law 89-
name/title Vernon N. organization N/A street & number P. O. Bo city or town Gilbert 12. State Historic according to the criteria and pro- State Historic Preservation Office	Grove (ed. by AHPI OX 53 OFIC Presel s property within the state stateX Preservation Officer for berty for inclusion in the locatures set forth by the length of the le	tele sta Vation C re is: local the National Histori National Register a National Park Serv	Arkansas Officer Concerns of the Arkansas officer Concerns of the Arkansas	ct of 1966 (Public Law 89-
name/title Vernon N. organization N/A street & number P. O. Book city or town Gilbert 12. State Historic 665). I hereby nominate this propaccording to the criteria and pro- State Historic Preservation Office title State Historic Pre- For NPS use only I hereby certify that this pre-	Grove (ed. by AHPI OX 53 COTIC Prese s property within the state state X Preservation Officer for perty for inclusion in the local cedures set forth by the left servation Officer eservation Officer operty is included in the local cedures are considered as a servation of the left servation of the l	tele sta Vation C re is: local the National Histori National Register a National Park Serv	Arkansas Officer Concerns of the Arkansas officer Concerns of the Arkansas	ct of 1966 (Public Law 89-
name/title Vernon N. organization N/A street & number P. O. Bo city or town Gilbert 12. State Historic according to the criteria and pro- State Historic Preservation Office title State Historic Pre- For NPS use only	Grove (ed. by AHPI OX 53 COTIC Prese s property within the state state X Preservation Officer for perty for inclusion in the local cedures set forth by the left servation Officer eservation Officer operty is included in the local cedures are considered as a servation of the left servation of the l	tele sta Vation C re is: local the National Histori National Register a National Park Serv	phone 501- te Arkansas Officer C te Preservation And certify that it had be determined by the determ	ct of 1966 (Public Law 89-

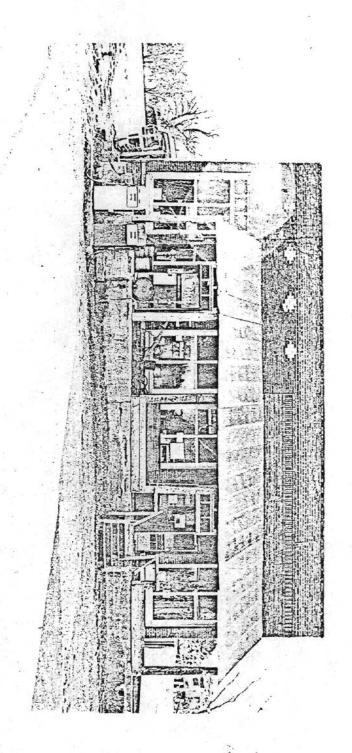
Specific dates	1901/1906	Builder/Architect		
Period prehistoric 1400–1499 1500–1599 1600–1699 1700–1799 1800–1899 X 1900–	Areas of Significance—C	_ community planning conservation _ economics	landscape architecture law literature military music philosophy politics/government	religion science sculpture social/ humanitarian theater transportation other (specify)

Statement of Significance (in one paragraph)


SUMMARY

The Mays General Store is the only commercial building remaining in the small community of Gilbert in north central Arkansas. Constructed in two phases, 1901 and 1906, by Billy Mays, the store originally served as an anchor around which other commercial buildings were constructed. A small building boom occurred in Gilbert in the early 1900's following a decision to make the town a stop on the Missouri and North Arkansas railroad line. The town's close proximity to the scenic Buffalo River had much to do with this decision, as well as the area zinc mines. The railroad caused such an increase in Gilbert's population that the town numbered 300 citizens by 1906. Mays' business prospered during the early decades of the 20th Century. Serving both the railroad and the farmers in the area, the store stocked feed, grain, tack, drygoods, groceries, and other assorted merchandise. Fuel such as kerosene, oil and gas for heating homes and powering machinery was a standard item as well. In the early 1920's the store was sold to Buck Mays and Tom Mite who continued to operate it as Mays General Store. However, by 1926 it was known as Baker's General Store following its purchase by W. Riley Baker. The Missouri and North Arkansas railroad ran its last train through Gilbert in 1945, and what had once been an active little trade center began to rapidly decline. The small shops and factories closed, leaving the general store as the only retail establishment by 1949. In 1950, the local post office moved into the store with Loucille Baker as the postmistress. The 1890's mail boxes were moved from their original site into the store as well. W. R. Baker retained ownership until 1979 when Mike Mills bought the store and changed its name to Gilbert General Store. The store is a lone reminder of the impact the coming of the railroad had on the rural landscape.







Mays General Store Gilbert, Arkansas Alice Jones, photographer November, 1982 Negative on file at AHPP Viewed from the East




Mays General Store Gilbert, Arkansas Alice Jones, photographer November, 1982 Negative on file at AHPP Viewed from the Northeast



Mays General Store Gilbert, Arkansas Alice Jones, photographer November, 1982 Negative on file at AHPP Viewed from the East



Mays General Store Gilbert, Arkansas Alice Jones, photographer November, 1982 Negative on file at AHPP View of the interior



Mays General Store Gilbert, Arkansas Alice Jones, photographer November, 1981 Negative on file at AHPP Viewed from the Northwest