NPS Form 10-900 (Rev. 8-86)

NR listed 8/18/93 OMB 1024-0018

United States Department of the Interior National Park Service

NATIONAL REGISTER OF HISTORIC PLACES

1. Name of Property	
historic name: Lynch, Thomas, House	
other name/site number: <u>SE 0324</u>	
======================================	
street & number: Approx. 2.5 mi. N. of Morning	
	not for publication: N/A
city/town: Morning Star	vicinity: X
	AR 129 zip code: <u>72650</u>
	=======================================
Category of Property: <u>Building</u>	
Number of Resources within Property:	
Contributing Noncontributing	
buildings sites structures objects	
<u>1</u> 0Total Number of contributing resources previously li Register: N/A	sted in the National

1			•
4. State/Federal Agency Certification			
As the designated authority under the 1 of 1986, as amended, I hereby certify request for determination of eligibilistandards for registering properties in Historic Places and meets the procedure set forth in 36 CFR Part 60. In my open does not meet the National Register.	that ty me n the al an inion	this <u>X</u> nomination not not not not not not not not not n	on on of irements meets
Signature of Certifying official		6-7-9	73
Arkansas Historic Preservation Program State or Federal agency and bureau			
In my opinion, the property meets Register criteria See continuation	on sh	does not meet the	National
Signature of commenting or other offic	ial	Date	
5. National Park Service Certification ====================================	=====		========
entered in the National Register See continuation sheet.	-		-
determined eligible for the National Register See continuation sheet determined not eligible for the National Register removed from the National Register			•
other (explain):			
	S	ignature of Keeper	Date of Action
Historic: Domestic		single family dwel	
Current : Vacant/Not In Use	Sub:		

Architectural Class	ification:			
N/A				
N/A				
Other Description:	log dogtrot			
Materials: foundation walls lo	on <u>stone</u>	roof <u>tin</u> other <u>wood</u>		
Describe present and sheet.	d historic phy	ysical appearance	e. <u>X</u> See	continuation
8. Statement of Signature Certifying official relation to other p	has considere	ed the significations		
Applicable National	Register Crit	teria: <u>C</u>		
Criteria Considerat	ions (Exception	ons): N/A		
Areas of Significan	ce: Architectu	ure		
nicub of bignition.				

Period(s) of Signif	icance: <u>c. 19</u>	00		
Significant Dates:	N/A			
Significant Person(s): <u>N/A</u>			
Cultural Affiliatio	n: <u>N/A</u>		-	
Architect/Builder:	Lynch, Thomas	s Albert		
			eria, crite	

9. Major Bibliographical References
See "Historic and Architectural Resources of Searcy County, Arkansas, Section H.
Information supplied by Bill and Janice Craig, January 1993.
See continuation sheet.
Previous documentation on file (NPS):
<pre>preliminary determination of individual listing (36 CFR 67) has been requested. previously listed in the National Register previously determined eligible by the National Register designated a National Historic Landmark recorded by Historic American Buildings Survey # recorded by Historic American Engineering Record #</pre>
Primary Location of Additional Data:
X State historic preservation office Other state agency Federal agency Local government University Other Specify Repository:
10. Geographical Data
Acreage of Property: <u>Less than one</u>
UTM References: Zone Easting Northing Zone Easting Northing
A 15 536260 3984390 B
Verbal Boundary Description: See continuation sheet.
Beginning at a point 10 feet south of the southern corner of the house (the porch post), proceed northeast along a line formed by, yet ten feet from, the southeast elevation to the intersection with a line formed by, yet ten feet from, the northeast elevation of the rear ell. Then proceed northwest to the intersection of said line and a line formed by, yet ten feet from, the northwest elevation of the building (this point is ten feet north of the northern corner of the ell). Then proceed southwest to the intersection of said line and a line formed by, yet ten feet from, the southwest elevation of the building. Then proceed southeast along said line to the point of

This boundary includes all of the property historically associated with this resource that retains its integrity.

Boundary Justification: ___ See continuation sheet.

beginning.

11	Form	Prepared	Bv
-	 LOTH	rrepared	2

Name/Title: Patrick Zollner, National Register Historian

Organization: Arkansas Historic Preservation Program Date: 04/30/93

Street & Number: 323 Center, 1600 Tower Bldg. Telephone: (501) 324-9880

City or Town: Little Rock State: AR ZIP: 72201

the second of th

United States Department of the Interior National Park Service

National Register of Historic Places Continuation Sheet

Section n	number	7	Page	1
-----------	--------	---	------	---

Summary

Located in the Morning Star vicinity, the Lynch House is a c. 1900 one-and-a-half story log dogtrot covered by a gable roof sheathed with corrugated tin. The building is constructed of small oak logs with square notching. Other than the historic addition of a kitchen and a small room on the rear elevation, the house is basically unaltered. There are no extant associated outbuildings.

Elaboration

Located in the Morning Star vicinity, the Lynch House is a c. 1900 one-and-a-half story log dogtrot covered by a rusty, corrugated-tin gable roof that was originally sheathed with wood shingles. The structure is supported by fieldstone piers and composed of small, square-hewn oak logs with square notching. Concrete has supplanted the original chinking material, which was possibly the red clay found on the site. Based on oral history and the presence of a metal patch on the roof ridge, there was originally a flue of unknown construction in the northern pen.

A full-facade front porch is created by an extension and slight pitch change in the main gable roof on the front or southwestern elevation. The porch roof is sustained by six unfinished wood posts. Underneath, each pen contains a single-leaf wood door and a four-over-four double-hung window. The northern pen has the door placed between the window and the breezeway, while the southern pen has the window positioned between the breezeway and the door. Each pen also has a single-leaf wood door that opens onto the breezeway.

Board-and-batten siding now covers the northwestern elevation wall, which is fenestrated by a central four-over-four double-hung window. The gable end is sheathed with wide, rough-sawn horizontal weatherboard and has had a wood-louvered vent added at some point.

The rear, or northeastern, elevation contains a c. 1930 shed-roof kitchen addition at the northern end. The board-and-batten covered walls are punctuated by a pair of small three-overone windows on both the rear and northwestern elevations. Ironically, the addition was constructed by George Jackson, who was considered a champion log hewer at the time. A small and simple shed-roof room was also added to the rear of the breezeway at this time. Built of a partial wall and screen wire, the addition was used as a dining room during the hot summer months. The unaltered southern pen on this elevation is lighted by a central four-over-four window.

United States Department of the Interior National Park Service

National Register of Historic Places Continuation Sheet

Section	number	~	Page	•
Dection	number		Page	

The exposed log wall on the southeastern elevation is interrupted only by a small, off-center three-over-one window. Like its counterpart, the gable end is covered with horizontal siding but does not contain a vent.

Although there was once a barn, smokehouse, outhouse, etc. on the property, no associated outbuildings survive.

Other than the aforementioned historic alterations, the Lynch House is basically unaltered. The building is currently unoccupied.

United States Department of the Interior National Park Service

National Register of Historic Places Continuation Sheet

Section nur	mber8	Page	11
-------------	-------	------	----

Significance

The Lynch House was constructed c. 1900 by Thomas Albert Lynch, a native Kentuckian born in 1849. Lynch had entered Arkansas in the late 1880's under the assumed name of "Ben Maloy." According to local tradition, Lynch had shot a man in Missouri during a card game and was fleeing not so much from the Missouri lawmen, but from the dead man's two brothers.

In 1889, still using the alias Ben Maloy, Lynch married Nicy Jane Williams, a local girl 21 years of age. They had five children together with the last one born in 1899. About this time, Lynch received word that his problems with the Missouri authorities were over. The local people, however, were too accustomed to calling him by his assumed name, and he was known by "Ben Maloy" by many for the rest of his life. During this time, Lynch was involved in zinc mining speculation, and he bought and sold numerous claims during the first decade of the twentieth century. Lynch was primarily a farmer though, and he and his family grew corn, beans, tomatoes, and strawberries for sale in addition to the garden products for their own use.

Nicy Jane Lynch died in 1903, and Thomas promptly married another local girl in her early twenties, Oma Viana McCarson. Four children were born to her and Lynch, adding to Thomas's five existing offspring.

Thomas Lynch was quite a colorful character. He claimed to have associated with the infamous James brothers and to have been a good friend of Cole Younger. Neighbors recounted hearing Lynch ride his horse, "Slim," down the South Maumee ridge late at night hollering the rebel yell. Later in his life, Lynch - the onetime outlaw - was a guard for a local mine and was given a silver star which he wore proudly. The star's appearance was realistic and many people believed he was a sheriff or deputy. Lynch died in 1932 and was buried in the casket he had made at least fifteen years earlier. The property had been sold to his youngest son, Tom, for one dollar in 1928. Tom and his family lived in the house and farmed the land until 1956. The house, currently vacant, is now owned by Bill and Janice Craig.


The Lynch House is eligible under Criterion C as an excellent example of a square-notched, log dogtrot constructed at the turn of the century.

10,000-foot grid based on Arkansas coordinate system, north zone 1000-meter Universal Transverse Mercator grid ticks, zone 15, shown in blue

Fine red dashed lines indicate selected fence and field lines where generally visible on aerial photographs. This information is unchecked




UTM GRID AND 1966 MAGNET DECLINATION AT CENTER OF




Thomas Lynch House Searcy Co., Arkonsas Photograph by Todd Feiguson December 1991 Negative on File at AHPP View from the northwest



Thomas Lynch House Searcy Co., Arkansas Photograph by Todd Ferguson December 1941 Negative on file at AHPP View of the northeastern elevation



Thomas Lynch House Searcy Co., Arkansas Photograph by Todd Feguson December 1991 Negostive on file at ALIPP View of central dog toot View of central dog toot



Thomas Lynch House Searcy Q., Arkansas Photograph by Todd Ferguson December 1991 Negative on File at AHPP Visus of southeastern elevation



Thoms Lynch House Searcy Q., Arkansas Photograph by Todd Fenguson December 1991 Negative on file at AHPP New of Front, or southwestern, elevation