NPS Form 10-900 (Rev. 8-86)

NR 12/02/93 OMB No. 1024-0018

Inited States Department of the Interior National Park Service

NATIONAL REGISTER OF HISTORIC PLACES

REGISTRATION FORM
1. Name of Property
historic name: Dr. Clay House
other name/site number: <u>SE0267</u>
2. Location
street & number: Walnut Street (State Highway 66)
not for publication: N/A
city/town: Leslie vicinity: N/2
state: AR county: Searcy code: AR 129 zip code: 72645
3. Classification
Ownership of Property: <u>Private</u>
Category of Property: <u>Building</u>
Number of Resources within Property:
Contributing Noncontributing
buildings sites structures objects Total
Number of contributing resources previously listed in the National Register: $\underline{\ N/A}$
Name of related multiple property listing: <u>Historic and Architectural</u> Resources of Searcy County, Arkansas

4. State/	Federal Agency Certification			
of 1986, a request for standards Historic I set forth	signated authority under the Ness amended, I hereby certify to determination of eligibility for registering properties in Places and meets the procedura in 36 CFR Part 60. In my opinot meet the National Register	hat the the had and ha	nis <u>X</u> nomination to the documentation of the later of the later of the professional requests of the property <u>X</u>	on .on of .irements _ meets
/ //	of certifying official		10-8.0	93
Arkansas I	of certifying official Historic Preservation Program Federal agency and bureau		Date 	
In my opin Register (nion, the property meets See conti	nuatio	does not meet the on sheet.	National
Signature	of commenting or other offici	al	Date	
State or 1	Federal agency and bureau			
5. Nationa	al Park Service Certification			
I, hereby	certify that this property is	:		
deter	ed in the National Register See continuation sheet. The mined eligible for the ional Register See continuation sheet. The mined not eligible for the			
Nat	ional Register ved from the National Register			
other	(explain):			
		·	gnature of Keeper	Date of Action
6. Function				25222
	DOMESTIC		Single dwelling	
Current:	DOMESTIC	Sub:	Single dwelling	

7. Description								
Architectural								
Folk Victorian	1							
Other Descript	ion: N/A							
Materials:	foundatio walls		ick OD/Weat	herboard	roof othe	r	balusti	wood costs and rade, and s a w n
Describe prese sheet.	ent and his	toric phy	ysical	appearanc	e.	<u>x</u>	See con	tinuation
8. Statement of	of Signific	ance						
Certifying off relation to ot	icial has	consider	ed the	significa	nce of			
Applicable Nat	ional Regi	ster Cri	teria:	c				
Criteria Consi	iderations	(Exception	ons):	N/A				
Areas of Signi	ificance:	ARCHITE	CTURE			-		
						-		
		54.				_		
Period(s) of S	Significanc	e: <u>19</u>	07					
Significant Da	ites: <u>1907</u>							
Significant Pe	erson(s):	N/A						
Cultural Affil	iation:	N/A						
Architect/Buil	der: <u>Unkn</u>	own						
State signif considerations X See conti		s and per						criteria

	====					=== ==		
9. Major Bibli	ograp	hical	Reference	:s		=====		
See "Historic Section H.	and	Archi	itectural	Resources	of	Searcy	County,	Arkansas
See conti	nuati	on sh	eet.					
Previous docum	entat	ion o	n file (NF	'S):				
requested previousl previousl	y lis y det d a N	ted in ermine ation	n the Nati ed eligibl al Histori	onal Regi e by the l c Landmar	ster Nation k	al Re	gister	67) has been
Primary Locati								
_ Other sta _ Federal a _ Local gov _ Universit _ Other	te aggency ernme y Speci	ency nt fy Rej	ervation o					
Acreage of Pro	=====	=====	Less than					
UTM References						Zone	Easting	Northing
	A C	<u>15</u> <u>15</u>	539810		B D	15 15		
	See	conti	nuation sh	eet.				
Verbal Boundar	y Des	cript	ion:	See cont	inuati	on she	eet.	
Beginning at a Walnut Street with the build the east ther approximately parallel with along said line with a perpen elevation; the approximately Street; thence Boundary Justi	(Stateling's eof, 100 fe the efor diculance 100 fe proce	e High east proce eet to a dis ar li proce eet to eed ea	hway 66) we ern elevated norther into interior interior interior interior interior all materials and souther asterly all	tith a perplication and larly along resection where the approximating paralled risection was continuous and the along paralled risection was continuous and the along processection was continuous and the along paralled along processection was continuous and the along processection was continuous and the along paralled along paralled along processection was continuous and the along paralled alon	pendictionated and the color of	ular in appropriate the state of the line he note the	line runnicoximately for a ndicular ince proce to its is building for a rthern edge point of	ing parallel 25 feet to distance of line running ed westerly intersection g's western distance of ge of Walnut
Promiser 1 amount					TITME OF	-11 -110		

This boundary includes all the property historically associated with these resource.

11. Form Prepared By

Name/Title: <u>Kenneth Story</u>. <u>Architectural Historian</u>

Organization: <u>Arkansas Historic Preservation Program</u> Date: <u>10/06/93</u>

Street & Number: 323 Center Street, Suite 1500 Telephone: (501) 324-9880

City or Town: Little Rock State: AR Zip: 72201



United States Department of the Interior National Park Service

National Register of Historic Places Continuation Sheet

Section	number	 Page	1_

Description

The Dr. Clay House is a one-and-one-half story, wood frame residence designed in a more high-style version of the Folk Victorian style. Its irregular plan is only enhanced by its complex, combination gable/hipped/shed roofline. The central, hipped roof block is augmented by the gabled wall dormer on the front, the gabled bays on the northwestern and southeastern elevations, and the shed roof front porch and later rear addition. Two large brick chimneys rise through the flat section atop the hipped roof. The asphalt shingle roof and wood weatherboarded walls rest upon a continuous brick foundation.

The principle entrance into the building is through the single-leaf entrance beneath the shed roof front porch on the southeastern elevation. The porch roof is supported by a row of six turned wood posts that are ornamented at their cornice intersections with decorative gingerbread and connected below with a turned wood balustrade. The wall dormer above is fenestrated with a grouping of three windows, the central of which is larger and taller than the two flanking windows. Another single-leaf entrance provides access into the northwestern elevation of the shed roof addition to the northeast, and another single-leaf entrance provides access through the northwestern wall of the shed roof addition. The fenestration throughout is largely limited to one-over-one wood sash windows of various sizes, the only exception to which are the two three-over-one Craftsman windows in the rear shed addition and a few single-pane fixed windows.

NPS Form 10-900-a (6-96)

United States Department of the Interior National Park Service

National Register of Historic Places Continuation Sheet

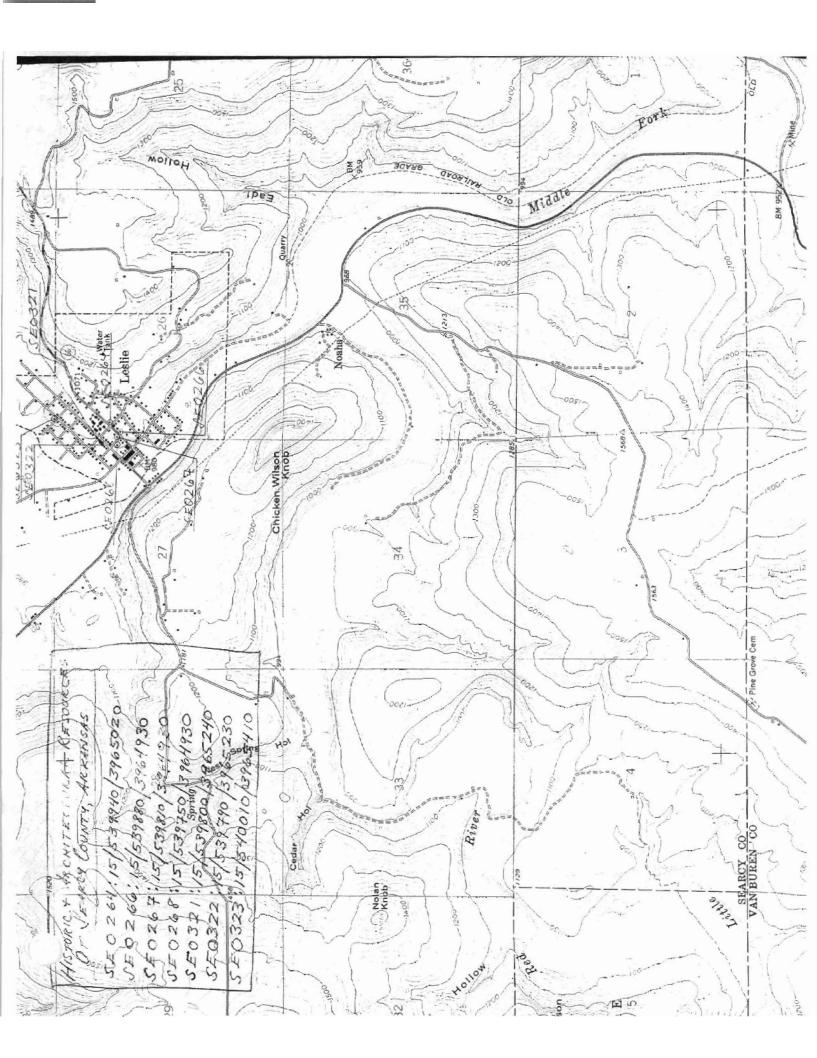
Castian	number	8	Done	1
Section	number		Page	


Significance

Criteria C, local significance


The Dr. Clay House was constructed in 1907 by an unknown builder for Dr. Clay, its first occupant. Dr. Clay was one of several local medical doctors in Leslie whose clientele consisted primarily of workers from both the Missouri and North Arkansas Railroad and the various timber-related industries that surrounded Leslie.

The Dr. Clay House was constructed as a residence in Leslie during the first decade of the twentieth century and as such represents the historic context Searcy County History, 1865-1910: Reconstruction, Railroads and Renewal. As noted in this context, this was a period of county-wide growth and prosperity, relatively speaking, and thus a period during which there was much new immigration, and so much new construction. The fact that a young medical doctor would settle here, in what up until that time had been one of Arkansas's most rural and isolated counties, speaks to the optimism attendant upon the growth of the various lumbering industries that flourished among the forests of Searcy County during the late nineteenth century and what many saw as the new era of development heralded by the arrival of the railroad. With this hope and prosperity, combined with the long-standing presence of the railroad, it was inevitable that new, national architectural styles would be reflected. As the finest example of the Folk Victorian style in Leslie, the Dr. Clay House is locally eligible under Criterion C.





Dr Clay House Lessensus Stangus on Scary Co., Arkansus sun Ankansus Sangle of Arkansus Sangle of Arkansus Seasoft Seas



De Clay Masses


Assire Sensely Co., A Ranguson

August 1991

View From West

SE0367

SE0367



Lestie, Series to, Alkusus s
Photographed by T. Perguson
Mayest 1991
Megative on the at MAR
View tem North west
55 0367