Pulaski County, Arkansas County and State

NPS Form 10-900 (Rev. 8-86)

OMB No. 1024-0018

NR LISTED

2. 1999

United States Department of the Interior National Park Service

NATIONAL REGISTER OF HISTORIC PLACES REGISTRATION FORM	AHPP
1. Name of Property	
Historic Name: Land's End Plantation	
Other Name/Site Number: James Robert Alexande	er House
2. Location	
Street & Number: <u>1 Land's End Lane</u>	Not for Publication: _N/A
City/Town: Scott	Vicinity: _X
State: AR County: <u>Pulaski</u> Code	e: AR Zip Code: _72142
3. Classification	
Ownership of Property: Private	
Category of Property: Buildings	
Number of Resources within Property:	
Contributing Noncontributing	
24	ligted in the National

Register: N/A

Name of related multiple property listing: N/A

Pulaski County, Arkansas County and State

Variable and the second	
4. State/Federal Agency Certification	
T. State/Federal Agency Certification	
As the designated authority under the National H of 1986, as amended, I hereby certify that this request for determination of eligibility meets t standards for registering properties in the Nati Historic Places and meets the procedural and proset forth in 36 CFR Part 60. In my opinion, the does not meet the National Register Criteri sheet. Signature of certifying official	X nomination he documentation onal Register of fessional requirements propertyX meets
a la	
Arkansas Historic Preservation Program State or Federal agency and bureau	
State of redefai agency and suread	
In my opinion, the property meets does Register criteria See continuation sheet.	not meet the National
Signature of commenting or other official	Date
Bignacare of commencing of contracting	,
State or Federal agency and bureau	
=======================================	
5. National Park Service Certification	
I, hereby certify that this property is:	
i, hereby certify that this property is.	
entered in the National Register	
See continuation sheet.	
determined eligible for the National Register	
See continuation sheet.	
determined not eligible for the	
National Register	
removed from the National Register	
other (explain):	
Signature of Keeper Date of Action	

Historic:		Sub:	Single Dwelling Farm-related buildings
Current :	Domestic Agriculture		Single Dwelling Farm-related buildings
7. Descrip	tion		
=======	ral Classification:		
Architectu	ral Classification:		roof tile

Summary

Land's End Plantation is an historic working plantation, located approximately twenty miles southeast of Little Rock in the Arkansas River Delta. Although the plantation in its entirety currently consists of over 5,000 acres, the nominated portion of the property is a T-shaped section of approximately fifty four acres which contains the centerpiece of the plantation—a large two and one-half story Tudor Revival style house, ancillary and stone site features, an historic pecan tree line leading to the entrance of the plantation, and twenty-three related outbuildings historically used in the day to day operations of the plantation. Together these comprise a remarkably intact example of an early twentieth century Arkansas plantation.

Elaboration

Land's End Plantation is located approximately twenty miles southeast of Little Rock, near the historic farming community of Scott, Arkansas. The Arkansas River runs near the area and the rich soil of the Arkansas River Delta is among the most productive soil in the country. Scott is located near the western edge of the Arkansas Delta where the altitude is less than 200 feet. A T-shaped area of Land's End Plantation contains a total of twenty-five buildings that are directly related to the significance of the historic working plantation. Although Land's End Plantation currently contains some 5,000 acres, the nominated T-shaped portion of the property consisting of approximately fifty four acres encompasses a concentration of existing resources associated with the operation of the historic plantation.

The centerpiece of Land's End Plantation is a large two and one-half story Tudor Revival style house and two-story garage and servants' quarters. Approximately one-half mile to the rear (west) of the house are twenty-three outbuildings, all closely associated with and the day to day business of this working plantation. When approaching Land's End Plantation on Arkansas Highway 161, the straight road through flat fields is dramatically transformed and shaded by a line of pecan trees on both sides of the road which have grown to form a canopy. These trees were planted by James Robert Alexander around 1900 and provide a striking contrast to the surrounding fields.

The beginnings of Land's End Plantation are found in the nominated T-shaped area. Although replaced by a newer structure, the site of the first Alexander plantation house (D) is contained in this nominated historic core of the plantation.

The Alexander family home, which was the second on the plantation, is the centerpiece of Land's End Plantation. On its own, it is an outstanding example of the Tudor Revival style of architecture. In 1925, J. R. Alexander commissioned noted Arkansas architect John Parks Almand, who is credited for the design of Little Rock's Central High School (National Register 8/19/77) to design a new home for his family which would reflect their business success. Construction of the house took almost two years and was completed in 1927 at a cost of \$85,000. Mr. Almand's plans for the house appear to have been carried out to the smallest detail. With the exception of the screening of a front porch and enclosure of a rear service porch, the house has remained virtually unaltered since its construction.

The house Almand designed for the J. R. Alexander family is a large two and one-half story residence in the Tudor Revival style of architecture. It is situated just off the main highway and approached by an historic line of pecan trees. Visible from the highway, the J. R. Alexander House is an imposing presence on landscaped grounds. Site features including brick and flagstone walkways, stone pillars and a low stone wall spanning the front of the property along the highway are accentuated by gardens and carefully landscaped grounds surrounding the

house. To the rear of the house is a two-story garage and servants' quarters in the same style as the house.

The long horizontally emphasized house features a steep hipped roof and multiple gabled roof planes covered in original tile shingles. Two hipped roof dormers are located on the north and rear (west) elevations and are also covered with tile shingles. Three tapered chimneys faced in stone, rise from the roof of the house. An interior chimney on the south gabled roof wing serves fireplaces in the living room and second floor master bedroom. Another chimney is located at the end of a rear facing two-story gabled bay. The third chimney extends from the gabled roof of the office wing.

Exterior walls of the house are clad in stone and measure one foot, eight inches thick. Gable end walls are covered in stucco with pseudo half-timbering made of rough cypress. According to architect John Parks Almand's son, Mr. Almand personally selected the stones to be used on the J. R. Alexander House from Pinnacle Mountain near Little Rock. It is also said that Mr. Almand dictated the placement of the stones on the exterior walls and on the mantle in the office.

The house is of frame construction with cypress joists and has two full stories of living space with full basement and a third floor billiard room and attic space. The facade, which faces east toward Highway 161 is shielded from view by lush plantings. Among the most prominent features of the exterior of the house is a steep double front-facing gable outlined with bargeboards, and pseudo half-timbering of rough cypress on stucco walls. Located at second floor level on the double front gable is an oriel window. This oriel window is surmounted by its original copper roof and contains a pair of double hung windows in the center bay with a single double-hung window on the side bays, all with multiple diamond-shaped panes of leaded glass.

The main entry to the house is centered on the first floor of the double gable. A pair of original screen doors open onto a small space covered by the second floor oriel window. Ornate double entry doors behind the screen doors feature arched leaded glass in their upper portion with small recessed wood panels in the lower one-half. A flagstone terrace with a low stone wall spans the south one-half of the facade of the house.

A shed roof porch, located to the south of the main entrance, is accessed through the entry screen doors and from interior rooms. Originally, the porch was open, although the eight-inch square rough cypress posts and framing is original and suggests that the architect may have foreseen the need for screening. It was not until 1990 that this porch was screened during a particularly bad year for mosquitoes.

The description of window treatments on the house are indicative of the Tudor Revival style, particularly in the rich picturesque detail so prevalent to the designs of John Parks Almand in this period of his career. Bands of tall, narrow casement windows topped by transoms are found on all four elevations on both first and second floors. The rear

(west) elevation features double-hung eight over eight windows on the office wing and on the second story over the kitchen. A rear service porch on the west elevation, which was originally screened on the top half with wainscoting below, has been enclosed and new six-over-six double hung windows installed.

Projecting from the rear (west) elevation is a one-story, gabled roof wing designed for and still used as the main office of the plantation. As such, it has a separate entrance onto a flagstone terrace. Projecting from the southwest corner of the office wing is an extension of the flagstone terrace covered by a gabled roof supported by square cypress posts with triangular brace supports.

Interiors remain as originally designed by John Parks Almand. Upon entering through the main entry doors into the entrance hall is a large arched plaster beam. Plaster cornices surround the room. Floors are teak over oak sub-flooring throughout the house. To the left (south) of the entry doors in this entrance hall is an approximately eight by seven foot alcove which contains two sets of French doors. One set leads to the covered terrace on the south portion of the front, while the other set leads to the living room. French doors to the right (north) of the entry lead to the dining room. The dominant feature of the entrance hall is the grand staircase leading to the second floor. This dramatic stairway is circular in shape and features hand carved wood balusters.

The large living room measures approximately twenty-one by thirty feet. Its walls are wood wainscoting and plaster and the ceiling is plaster. An elaborate fireplace features a travertine border, ornamental stone columns and tile hearth. The back wall of the fireplace is brick laid in a herringbone pattern. French doors on the front wall of the living room open onto the front covered terrace. Another set of French doors, located to the right of the fireplace opens into a sunroom. This southfacing room features three walls of windows with doors opening onto the front (east) terrace and back (west) terrace.

The dining room in the northeast corner of the house is elaborately detailed with wood paneled walls and cornices and a decorative plaster ceiling. A single swinging door from the dining room leads to the breakfast room featuring large expanses of built-in china cabinets. Double wood doors in the breakfast room originally concealed a built-in refrigerator complete with a drain designed into the floor of this space. Through the breakfast room is the kitchen which features an original 24 gauge galvanized iron hood over the range. The kitchen also contains a large pantry. A rear service porch, originally screened, has been enclosed. A rear interior stairway to the second floor is accessed from the service porch.

A long narrow rear hall spans the width of the house from the kitchen to the south wall. Stairs to a full basement are located off of this hall. Mr. Almand's design of the house included a central steam heating system and the basement was used to house the equipment. A first floor bathroom with tile flooring and wainscoting is also located off this hallway.

The southernmost room accessed from the back hall is the library. Built-in nine-foot tall bookshelves surround the room. The ceiling features decorative plaster designs. A fireplace is located on the west wall of the library. An exterior door from the library leads to a covered flagstone terrace along the south elevation of this wing of the house.

The office, or "Central Headquarters", of the plantation is accessed through a separate entrance on the covered terrace on the south elevation. A striking fireplace is highlighted by a massive horizontal stone in its design and contains an original painting by Little Rock artist Adrian Brewer above the mantel. Wood wainscoting and plaster cover the walls of the office.

The second floor of the J. R. Alexander House is dominated by a dramatic, eight foot in diameter, circular stairwell opening. The stair hall, as it is called on the original plans, contains a continuation of the circular stairway leading to the third floor. On the west wall of the stair hall, a door leads to the rear stairway on the rear service porch. The east wall of the stair hall features an original telephone niche.

Three bedrooms and two full bathrooms are located on the second floor. The master suite located on the south end of the house, features wood paneled walls and a large closet niche. A fireplace located on the south wall of the room is flanked by doors which lead to a second floor sunroom.

Part of the master suite includes the center front room containing the Oriel window. The window's multiple diamond-shaped leaded glass is a striking focus in the room. On the south wall of this room is a nine foot long built-in wardrobe behind sliding wood panels.

The other second floor bedrooms are slightly less elaborate, featuring plaster walls rather than wood panels. These bedrooms feature built-in closets and share a bathroom with original tile wainscoting and floors.

The third floor contains a wood paneled billiard room with window seating. A separate cedar-lined attic space is also located on this third level of the house.

To the rear (west) of the J. R. Alexander House is a two-story building designed by Almand in the same Tudor Revival style as the house. A steep gabled roof covered with tile shingles features two hipped roof dormers on both the east and west elevations. Gable ends are covered in stucco with pseudo half-timbering of rough-cut cypress. This building houses a three-car garage on the first floor and servants' quarters on the second floor. A modern one-story gabled roof addition on the south end of the building houses space for two additional vehicles.

Approximately one-half mile to the east of the house and its ancillary are twenty-three outbuildings historically associated with the

plantation and included in the nominated T-shaped portion of Land's End Plantation. Although none of these buildings are currently used, they are all part of what was called "Central Headquarters" of the plantation during its heyday. Of these twenty-three buildings, all but one contributes to the historic significance of Land's End Plantation.

- A. A long, three sectioned building constructed circa 1910 was used for the machine shop, blacksmith shop, and tack room. This building is rectangular in shape with vertical board and batten exterior walls. A metal roof covers the building. Inside contents include original blacksmith equipment and various other tools. The tack room still has the names and numbers of the mules. This building is a contributing historic resource in the nomination.
- B. & C. Two equipment sheds constructed circa 1900 are similar in size, measuring approximately 70 ft. by 35 ft., and have metal gabled roofs with open sides. Contributing to the historic plantation, these buildings are virtually unaltered.
- D. Although the current building is not a contributing historic structure, this is the site of the original Alexander plantation house. The site is currently occupied by a new residential building housing one of the last tenant farmers on the plantation.
- E. The oil and lubricant shed was constructed in the late 1940s. This 14 ft. by 10ft. building is covered by a metal roof. Although barely fifty years old, this building contributes to the historic working plantation.
- F. A small front-facing gabled roof building located behind the blacksmith and tack building (A) was used for storage of scrap metal and repairs of small equipment. Its exterior walls are of vertical wood plank. The building, which has remained basically unaltered since its construction in the early 1920s, also contributes to the nomination.
- G. Constructed in the late 1940s, a contributing equipment storage shed features a tall metal roof that is higher than the other equipment shed, indicative of the much larger combines and other farm equipment the plantation was using some forty years after J. R. Alexander began farming at this location.
- H. A storage shed constructed circa 1929 measures 45 ft. by 25 ft. and is covered by a gabled metal roof. Its walls are vertical wood planks. The shed now contains cypress timbers cut in the late nineteenth century which were used in the construction of tenant houses on Land's End Plantation that have since been dismantled and stored in this contributing historic building.
- I. The pecan shed was constructed circa 1920. It is a rectangular 40 ft. by 15 ft. building with vertical board walls. Ends of the gabled roof face the front of the building and feature square windows. All windows on the building are barred and the entire inside is lined with metal web wire to keep out varmints. Picturesquely set away from the

collection of work buildings, the pecan shed is a contributing structure to the historic plantation.

- J. & K. Equipment sheds dating from around 1900 are similar to sheds B and C. Supported by wooden posts, these buildings have exposed rafters, metal gabled roofs with vertical board in the gable ends, and are contributing to the history of the operation of the plantation.
- L. The gin building was the "heart of the plantation operation". Constructed circa 1928, this 82 ft. by 44 ft. building houses a fuel-powered gin which replaced an original steam powered one built on the same location in the nineteenth century. The gin was last operated in 1958 when Mr. Alexander is reported to have greased all the parts, then closed the doors of the building. The gin in this contributing building still has all of its working parts.
- M. Standing perpendicular to the gin is the building that housed the seed warehouse. This contributing building was constructed in 1927 and measures 132 ft. by 40 ft. A long "spout" which extends upward from the gin to the warehouse transported the seed to the warehouse once it was separated from the cotton. Boarded sections in the bottom of the warehouse could be opened for ventilation.
- N. A hay barn, constructed circa 1930, measures 70 ft. by 30 ft. The barn is covered by a metal gabled roof and walls are of vertical wood plank. This barn is a contributing building to the historic Land's End Plantation.
- O. Five grain storage sheds dating from the early 1920s are similar in size and appearance. Each measures 44 ft. by 14 ft. and have front facing metal gabled roofs and walls of vertical wood plank. All five buildings have remained unaltered and contribute to the historic significance of the plantation.
- P., Q., R., S. A one-story, side-gabled single pile house is the last of the one hundred fifty tenant houses that were once found on Land's End Plantation. Of frame construction, the house has board and batten siding and a rear ell. Though the house has been modernized, it is a contributing structure in its representation as the only remaining tenant house on the plantation. To the rear of the tenant house is a flat-roofed privy with horizontal board walls, a chicken house with flat tin roof and original interior roost, and a feed and equipment shed with tin gabled roof and vertical board walls. The tenant house and its three outbuilding were constructed circa 1920.

Land' End is an extraordinary historic working plantation. The owner's residence is itself an exemplary work of architectural design by one of the foremost architects in the state. The existence of twenty-three buildings historically associated with the operation of the plantation and the dramatic line of pecan trees leading to the property, form a highly significant example of an Arkansas Delta plantation in its heyday during the early decades of the twentieth century.

8. Statement of Significance
Certifying official has considered the significance of this property in relation to other properties: Local Significance
Applicable National Register Criteria: A & C Criteria Considerations (Exceptions): Areas of Significance:Agriculture Architecture
Period(s) of Significance: 1900-1947 Significant Dates: 1925-1927 Significant Person(s): James Robert Alexander
Cultural Affiliation:

Summary

Land's End Plantation is significant as an example of an early twentieth century working plantation. This plantation is owned and operated by the grandson of James Robert Alexander, who began Land's End Plantation in 1882. The nominated property is a T-shaped portion of the plantation. The centerpiece of the plantation is a two and one-half story Tudor Revival style house designed by distinguished Arkansas architect John Parks Almand in 1925 and completed in 1927. A two-story ancillary building in the same style is situated to the rear of the main house. In addition to the house and ancillary there are twenty-three outbuildings historically used in conducting the business of the plantation, and an historic line of pecan trees leading to the entrance of Land's End Plantation. The property is being nominated under Criteria A and C with local significance.

Elaboration

Land's End Plantation encompasses approximately 5,000 acres of rich farmland near Scott, Arkansas, some twenty miles southeast of Little Rock, along the Arkansas River. A concentration of historic buildings related to the historic workings of the plantation, a line of pecan trees and the 1925-1927 Tudor Revival style house and ancillary built for James Robert Alexander comprise the nominated T-shaped portion of the plantation.

The history of the community of Scott, Arkansas is a picturesque combination of pre-history (Toltec Indian Mounds; Plum Bayou) with a rich heritage as an agricultural center. Early settlers came to the area, enticed by rich Arkansas River bottomland. The Arkansas River once flowed near the community, but shifting patterns of the river have led it away from the area. Establishment of the railroad through the settlement in 1870 caused the center of activity to move from the river to the railroad crossing which ran through the property of Conoway Scott. A sign was put up at the railroad crossing which read "Scott's Crossing". Part of the sign was torn down, but "Scott's" remained for years and the community eventually became known as Scott.

One of the earliest settlers in the Scott vicinity was Chester Ashley. Ashley was a well known attorney and United State Senator from Arkansas, 1844-1848. He owned much of the land in the Scott area and maintained a residence there called the "Ashley Mill Plantation" (see Alexander House, National Register 06/18/76). Prior to the coming of the railroad in 1870, the community was often referred to as "Ashley Mill". In 1898 the Ashley property was purchased by Arthur Lee Alexander, who with three Alexander cousins had come to Arkansas in the mid-1880s.

One of the Alexander cousins who came to Arkansas in the 1880s was James Robert Alexander. J. R. Alexander was born in Asheville, North Carolina in 1860. He was educated in the rural schools near Asheville. Upon arriving in Arkansas by train in the mid-1880s, J. R. Alexander worked as an overseer on one of the plantations near Scott. He eventually saved enough money (combined with some he borrowed from Civil War veteran, Colonel Thomas William Steele, a large landowner in the area), to purchase his first 640 acres of land of what is today known as Land's End Plantation, seven miles south of Scott.

In 1901 James Robert Alexander and Evelyn May Crump, a native of Virginia, were married. Three children were born to the couple. Oldest son, Robert, was educated at Vanderbilt College and upon completion of his education in chemistry, returned home to operate the family plantation until his death. It is Robert Alexander's son, James R. Alexander, who now owns and operates Land's End Plantation. Another son, John Alexander, died at an early age. Daughter Evelyn Crump Alexander was the third child born to the couple.

Originally from Scotland, the North Carolina Alexander family had been residents of the United States since the mid-1700s. J. R. Alexander's great-grandfather, James Alexander, was a captain in the Revolutionary war. Other members of the family also distinguished themselves in service to their country during this war. Alexander family members who remained in North Carolina were leaders in the public arena. Nathaniel Alexander served as governor of North Carolina, while others in the Alexander family were elected to the state senate and House of Representatives. Another Alexander descendent was James K. Polk, who served as president of the United States 1845-1849.

The Alexanders who settled in Scott, Arkansas also carried on the family tradition of strong public service and enterprise in business matters. James Robert Alexander was not only the owner of one of the largest working plantations in Arkansas, but served in leadership roles in many statewide agricultural organizations including the Arkansas Chapter of the American Cotton Association, the Cooperative marketing Association, Arkansas Livestock Association, Arkansas Fence Commission and State Planters Board. He was nationally recognized for his expertise in agriculture and livestock and was often invited to speak on the subjects at conventions throughout the country.

James R. Alexander served several terms in the Arkansas legislature and was encouraged to run for a state wide senate position in the early 1920s, but declined, stating that he had decided to perform his public duty as a private citizen. His personal goal of promoting educated agricultural practices in the state was exemplified through his hosting of tours with state legislators through the state's agricultural colleges, encouraging stronger emphasis on teaching agriculture in the rural state.

Land's End Plantation has grown from J. R. Alexander's initial 640 acres to approximately 5,000 acres. Land's End derives it name from Alexander's wife Evelyn, who commented upon arriving at the plantation from her native Virginia, that this must be the "end of the land". The imposing Tudor Revival style house, which is now the centerpiece of the plantation, was Mrs. Alexander's dream. After many years of living in the original modest plantation house (now razed), the Alexanders sought the professional services of distinguished Arkansas architect John Parks Almand to design a home befitting their success. Plans for the two and one-half story house with a matching two-story garage and servants' quarters were drawn by Almand in August, 1925. Tragically, Mrs. Alexander died the following month, never seeing her dream come to fruition.

Despite the death of Mrs. Alexander, construction of the massive Tudor Revival style house was begun in late 1925. Construction was completed in 1927, at a cost of \$85,000. The house and two-story garage/servants' quarters have remained virtually unaltered since their construction.

Architect John Parks Almand (1885-1969) is most noted for his design of Little Rock's Central High School (National Register 8/19/77). A native of Georgia, Almand graduated from Columbia University in 1911, where he

was second in his class. After graduation he worked for an American firm in Havana, Cuba, as head of their architectural division. He came to Little Rock in 1912 to work with the architectural firm of Charles L. In 1915 Almand left Thompson's firm and established a private practice. Almand was particularly gifted at church design and his work is found throughout Arkansas. Another of Mr. Almand's best known designs is the Medical Arts Building in Hot Springs, Arkansas. Listed on the National Register in 1978, the sixteen-story Art Deco style design was constructed in 1929-1930 and was the tallest building in Arkansas until the late 1950s. In 1934 Almand was selected as one of twenty-one architects in the country to work with the supervising architect's office of the U. S. Treasury Department in Washington, D.C. He later worked with a developer in Washington who planned several large buildings in downtown Washington, but the prospect of war in 1941 significantly slowed private construction. For a short time during World War II, Almand worked as construction engineer for naval air stations in Michigan and Texas. In 1943 John Parks Almand returned to Little Rock and re-established his private practice which he operated until 1963 when he retired for health reasons. Almand died in 1969, only a few weeks from his 85th birthday.

John Parks Almand loved architecture and loved to design. He was guided by an idealistic nature and believed being an architect was a special calling, with obligations not only to the client, but also to the future. In his design of the imposing Tudor Revival style house and ancillary for plantation owner J. R. Alexander, Almand's attention to detail is highly visible. According to his son, Almand personally selected the stones that face exterior walls of the house from Pinnacle Mountain, near Little Rock. It is said that he was even involved in the placement of the stones on the walls. The J. R. Alexander House at Land's End Plantation is undoubtedly one of Almand's finest residential designs.

Almand's attention to detail carried through to the grounds surrounding the house. His drawings and plans for the Alexanders included stone walls, flagstone terraces, and brick walkways, designed to compliment the house. A two-story building to the rear of the house in the same Tudor Revival style was designed as a garage on the first floor with servants' quarters on the second story. Interiors of the main house feature extensive use of teak wood in floors and paneling, ornamental plasterwork, and an impressive circular staircase. Closets and storage in the bedrooms were designed behind sliding wood panels in walls. A central steam heating system and colorful tiled bathrooms were just part of the amenities of Almand's design for the Alexander family.

Twenty-three outbuildings whose construction dates range from 1900 to 1949 are located about one-half of a mile to the west of the house. All of these buildings are historically associated with the day to day operation of the plantation. The buildings include grain bins, an historic cotton gin and warehouse, equipment sheds, barns, blacksmith shop, wagon shed and repair shops.

Pulaski County, Arkansas County and State

This collection of buildings is all part of what was called "Central Headquarters" of the plantation. During its heyday (1900-1930), Land's End Plantation was a sharecropping system with approximately 150 families living and working on the land. Only one of the original tenant houses remains and is included in the nominated property.

Although none of the twenty-three outbuildings are currently used, they are a significant part of the plantation's history and have been carefully retained by the grandson of their builder.

The significance of Land's End Plantation under Criterion A is in its representation of an historic working plantation. The ensemble of twenty-three buildings associated with the historic operations of the plantation, the impressive Tudor Revival style home of the plantation owner and its ancillary, and the line of pecan trees leading to the entrance of Land's End Plantation form a remarkably intact representation of a large Arkansas Delta cotton plantation during its peak from 1900 to 1930. As one of the outstanding examples of architect John Parks Almand, the house and ancillary are significant historic buildings under Criterion C.

9. Major Bibliographical References

Alexander, J. R., Interview by Sandra Taylor Smith, June 12, 1996, Land's End Plantation, Scott, Arkansas

- Almand, Colonel A. J., "John Parks Almand." <u>Pulaski County Historical</u>
 Review, Volume XXXVII, Number 2 (Summer, 1989); pgs.36-44.
- Architect's plans for <u>"Residence for J. R. Alexander"</u> by John Parks Almand, August, 1925; in personal collection of J. R. Alexander.
- Arkansas Gazette, articles on the following dates: September 25, 1925; February 11, 1996.
- Dunnahoo, Patrick, Cotton, Cornbread & Cape Jasmines: Early Day Life on the Plantations of the Arkansas River Delta. Benton, Arkansas: self-published, 1985.
- Fletcher, Mrs. W. J., "A Brief History of Scott, Arkansas", <u>Pulaski</u>
 <u>County Historical Review</u>, Volume XIV, Number 4 (December, 1966):
 pgs. 55-60.
- Herndon, Dallas T., <u>Centenial History of Arkansas</u> Volume II; Chicago-Little Rock: S. J. Clarke Publishing Company, 1922.
- Martin, Floyd W. "Eight Downtown Little Rock Churches: An Architectural History". <u>Pulaski County Historical Review</u>, Volume XXXIV, Number 4 (Winter, 1986): pgs 74-87.

Pulaski County, Arkansas County and State

McAlester, Virginia and Lee McAlester. A Field Guide to American Houses. New York: Alfred A Knopf, 1984.

Sizemore, Jean, PHd., University of Arkansas at Little Rock Art History Class, "Field Survey of Land's End Planttion", July 20, 1996.

Previous documentation on file (NPS):

<pre>preliminary determination of individual listing (36 CFR 67) has been requested. previously listed in the National Register previously determined eligible by the National Register designated a National Historic Landmark recorded by Historic American Buildings Survey # recorded by Historic American Engineering Record #</pre>
Primary Location of Additional Data:
X State historic preservation office Other state agency Federal agency Local government University Other Specify Repository:
10. Geographical Data
Acreage of Property: Approximately 54 acres

Activity of Troposof.

UTM References: Zone Easting Northing Zone Easting Northing

580860 3829980 580820 3828330 B 15 15 15 580780 3829230 15 580850 3829980 D 3829230 F 15 579000 3828960 15 579000 E 3828960 H 15 580340 3929060 15 580340 15 3929060 J 15 580780 3828330 580780

Verbal Boundary Description:

The eastern boundary of the nominated property follows a line along the eastern edge of Arkansas Highway 161 beginning at a point (A) one-half mile south of the J. R. Alexander House and running north for one mile to a point (B); then west for approximately sixty-five feet to a point (C); then south approximately 2,400 feet to a point (D); then west one-half mile to a point (E) on Old Eagle Church Road; then south on Old Eagle Church Road approximately one-sixth of a mile to a point (F); then east approximately one-fifth of a mile to a point (G) just east of tenant house P; then north approximately two-hundred ten feet to a point (H) that intersects with Flat Lake Lane; then east on Flat Lake Lane to

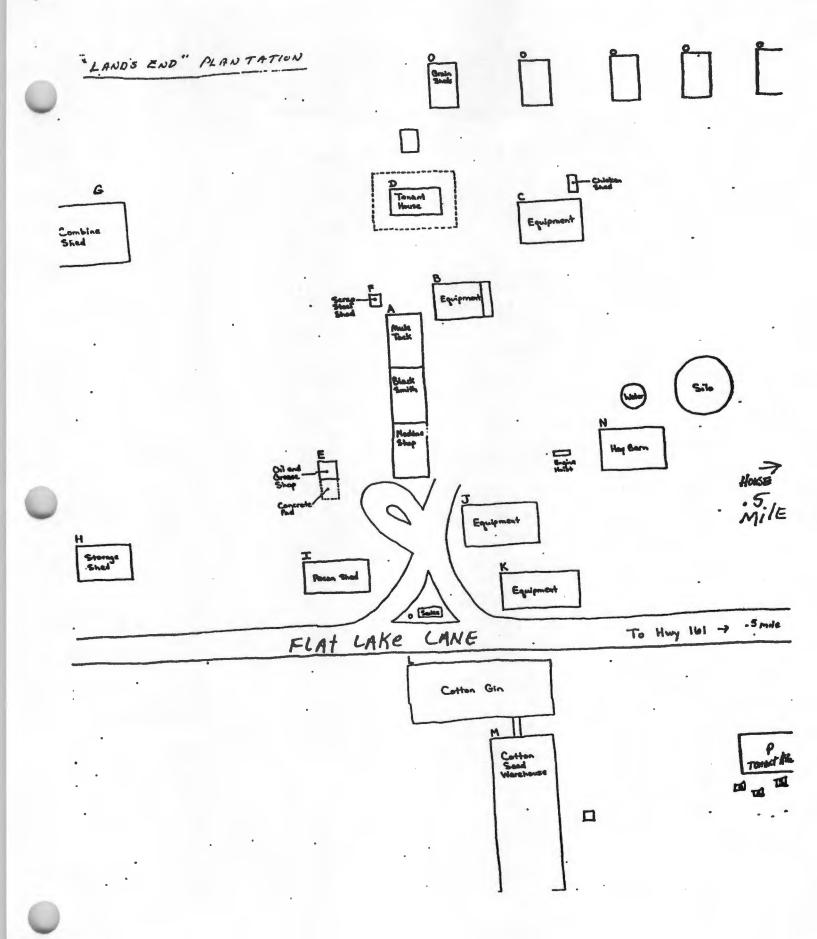
Pulaski County, Arkansas County and State

its intersection with Arkansas Highway 161 (I); then south along Arkansas Highway 161 approximately 1900 feet to a point (J); thence east to point of origin.

Boundary Justification:

This boundary contains all of the surviving structures historically associated with Land's End Plantation as well as the historic tree line leading to the entrance of the plantation.


11. Form Prepared By						
Name/Title: Sandra Taylor Smith						
Organization: Arkansas Historic Preservation Program Date: December 18, 1998						
Street & Number: 1500 Tower Bldg., 323 Center St. Telephone: (501) 324-9880						
City or Town: Little Rock State: AR ZIP: 72201						



UNITED STATES DEPARTMENT OF THE INTERIOR **GEOLOGICAL SURVEY** 34° 37′ 30″ #--581000mE 582 583 18 16 3831000m 19 LANDSEND PLANTATION W60 PWASKi County Alexander Cem Este A 16/580820/3828330 B 15/580860/3829980 c 15/500 850/3829 980 3029 30 D 15/540 180 / 3829230 G15/580340/3828960 H 15/580340/3924060 I 15/580780/3929060 1 15/58078 /3828 330 Well -?2/ 31 35

11/ 5

WOODSON QUADRANGLE **ARKANSAS** 7.5 MINUTE SERIES (TOPOGRAPHIC) 578 13 Chenault Island 3831 710 000 BM 241 FEET 19 REPORT loodgate Floodgate and . Nelson Cem TAND'S END Old Eagle Ch PLANTATION PULNSKI COUNTY SCOTT 3829 E 15/5 79000/3829230 F 15/579000/3828960 3028 Floodgate 31 35'



3. Photo By S. T. Smith
3. Photo By S. T. Smith
5. negatives tile AHPP
6. View of MHIN house from EAST



6. VIEW of MAIN HOUSE from SouthEAST 5. MESATIVE ON FILE AHAP 4. 9-20-96 3. Pullaski Courty, AR 3. Photo By S. T. Smith 1. LANDS END PLAINTHTION



1. LAND END PLANTATION

2. PULASLICOUNTY, AR

3. Photo BY S.T. SMITS


4. 9-20-96

5. MEGATINE ON FILE AHPP


5. DIEW OF MAIN house tem North



6. View of MAIN house from Southwest 1. LANDS OND PLANTATION
2. PullASKI COUNTY, AR
3. Photo By S. T. SMITS
4. 9-20-96
4. YESATINE ON FILE AHPO




2. Pullaski Powish, Amedinsan 3. Photo By S. T. Smith 4. 9-20-96 5. negative on file AHDD 5. view of main howe from scrithwest 6. view of main howe from scrithwest 1. LAND SEND STUNTATION



or view of EARAGE/SCHUARTS GUARTAS From EAST 4. 9-20-96 MEGATIVE ON FILE AHPP , photo By S.T. Smith Pulaski County, AR



6. View of garage / sevents guarters from west 5. MESOTIVE ON FILE AHPP 4, 9-20-96 3. Photo By S.T. Smith 1. LAKE EKS PLANTATION
2. Pulaski County, AR




6. View of MAIN housE office Armex from South 5. megative ON file MHPP 4. 9-20-96 1. LAND END PLANTATION

a. Pulashi County, AR

3. Photo By S.T. Sauth



1. LAND END PLANTATION
2. Pulashi Gunt, AR
3. Photo By S.T. Smith
4. 9-20-96
5. Diew of MAIN house from west
6. Diew of MAIN house from west



6. Detail of Leaves Glass Exiting clocks 5. MEGATINE ON FIRE HHAPP 2. Pultish County And



LAND END PLANTATION

2. Pulaski County, AR

2. photo by Smold My a Smill

4. 9-20-96

4. mesative on file H. Hap

5. man Stancase - culturinal



1. LAND'S OND PLANIATION

2. Philaski County, AR

3. Philosy Syndia Taylor Sini...

4. 9-20-96

5. MEGATNE ON THE AHAP

5. SINING ROSINI



1. LANDS END PLANTHTION

2. PULASKI COUNCY, THE

3. Photo by SANDA TAYLOR SMITH,

4. 9-20-96


5. Megative on File AHPP

5. Megative on File AHPP

6. dmans Boom ceiling - whim house



6. Window detail downie room - worth 5. megative on file AHAP 4. 9-20-96 2. Photo By SANDIA TAJIN SNITS 3. Pulashi County, ARC 1. LAND END PLANTATION



LAND NO PLANTITION

PULLASKI COUNTY, AR

Motor of Sandia Taylor Smith,

negative on tile Attor


paneled walls-coming room



5. MEGATIC ON FILE -AMPO 4. 9-20-96 1. LAND END PLANTATION

2. PULLASKI County, AR

3. photo By SAIDIH TAYOU SAITH



1. LANDS END PLANTATION


2. PULLASKI COUNTY, THE

3. Photo by SANDIA THYLOR SMITH

4. 9-2096

5. Megative on file AHAP

6. LISHMY-THAN HOUSE




LAMOS OD PLANTATION

PULLASKI COUNTY, AR


PHOTO BY SANDIA TAYOU SMIT!,

ACCATIVE ON FILE AHAP

LIUMG ROOM



t. neckinconfile AMA 2. Pulaski County, the 3. Pulaski County, the 4. S-20-96 Floor -SUNCOON - 1st ibar souls






6. view of northongin (L) & sees whichouse (m) 5. NESOCIUE ON FILE AHAA 4. 9-20.96 3. Photo by S. T. Smith 1. LAND OND PLANTATION



6. View of cotions in (1) & seed whenouse (m) from west 5. Thegative on file AMPP 4. 9-20-96 1. LAND END PLANTATION
2. Pullishi County, AR
3. Photo By S. T. Smith



6. Equipment shed "B" viewed him the south 3. Pulliski County, AR.
3. Photo by SAND AT THYLOS SMITH,
4. 9-20-96
5. Megative on File AHPP 1. LAND'S IND PLANTATION




6. storage shep (H) view from north, RAST 5. negative on file AHAPP LAKID'S KD PLANTATION

Dullaski County, AR

3, Photo By S. T. Smith

4. 9-20-96

4. 9-20-96



1. LAND'S ND PLANTHION

2. PULASICI COUNTY, AK

3. Photo by SANDIN THINGSOUTH

4. 9-70-96

5. negative on File AHPP

5. negative on File AHPP

6. OIL SMD(E) AND STOURGE ShED(G) I is the Front the South

6. OIL SMD(E) AND STOURGE SHED(G)



6. michmeshop, +Ackroom, Blacksmill, shop (A) 5. Megatine on file AHAP 4. 9-20-96 J. LAXIOS END PLANTATION J. PWAShi County, AR 3. Ohoto By S.T. Smith



6. Equipment shed (1) died from west 4, 9-20-96 5. negative on File AMNID 8, photo by S.T. Smith 2. Pulashi pounty, AR



1. LAND'S OND PLANTHTION
2. PUNDEN COUNTY, AR
3. Photo By SANDEN TAYLOR SMIT!
4. 9-20-96
5. The Sative ON File AHPP
6. HAY BARN (N) VIEW From west