United States Department of the Interior National Park Service

NR LISTED

NATIONAL REGISTER OF HISTORIC PLACES REGISTRATION FORM

MAY 03 1996

MIGIDITATION 1 OIGI					
1. Name of Property					
historic name: <u>Little Ro</u>					
other name/site number:	PU5271				
2. Location ====================================					
		1	not for pub	lication:	 N/A
city/town: <u>Little Ro</u>	ck			vicinity:	N/A
state: AR county: Pula	ski	code: A	<u>R 119</u> zi	p code: <u>72</u>	206
3. Classification					
Ownership of Property:			=======================================		386
Category of Property:	Object				
Number of Resources with	in Property:				
Contributing Nonce	ontributing				
1	buildings sites structure objects 0 Total				
Number of contributing re Register: <u>N/A</u>	esources previou	ısly listed	in the Nati	onal	
Name of related multiple Holy: " Civil War Commemo	property listin	ng: <u>"Somet</u> e in Arkansa	<u>hing So Di</u> s, 1886-193	m It Must	<u>Be</u>



=======================================		*========	=====		
4. State/F	ederal Agency Cert	ification			
of 1986, a request fo standards Historic E set forth	ignated authority is amended, I hereker determination of for registering prolaces and meets the in 36 CFR Part 60. not meet the Natio	oy certify the cligibility coperties in the procedural in the line my oping the control of the c	nat the meet the N and and in	is <u>X</u> nominations the documentations Register professional require the property <u>X</u>	vation Act n on of irements meets
Signature	of certifying offi	icial		Date	
State or F	ederal agency and	bureau			
Register of Signature Arkansas F	of commenting or of description and descriptin and description and description and description and description	_ See continother officiation Program	nuatio	on sheet.	National
5. Nationa	l Park Service Cercertify that this	rtification	# 		=======================================
deter Nati deter	ed in the National See continuation as mined eligible for conal Register See continuation as mined not eligible conal Register red from the Nation	sheet. r the sheet. e for the			
other	(explain):				
			Sig	nature of Keeper	Date of Action
6. Function					
Historic:	FUNERARY		Sub:	Graves/burials	
'urrent:	FUNERARY		Sub:	Graves/burials	

ľ

7. Description	#6000000000000 #######################								
Architectural	Classification:								
<u> </u>		_							
		_							
Other Description: N/A									
Materials:	foundation	CONCRETE	roof	N/A					
	walls	STONE/Granite	other						
Describe prese sheet.	nt and historic	physical appearance	ce	See continuation					

Summary

The Little Rock Confederate Memorial is located in the overflow area of Little Rock National Cemetery adjacent to Oakland Fraternal Cemetery at 21st and Barber Streets. It is a standard obelisk structure, made of granite with a conglomerate concrete base. Its dimensions are 18'x67"x67".

Elaboration

The Little Rock Confederate Memorial is located in the overflow area of Little Rock National Cemetery adjacent to Oakland Fraternal Cemetery at 21st and Barber Streets. It is a standard obelisk structure, made of granite with a conglomerate concrete base. Its dimensions are 18'x67"x67".

"U.D.C." is written in raised lettering midway up the shaft on the west side of the monument. Inscribed on the bottom of the shaft on the same side is "1913." The main face of the west side of the base contains the inscription "IN MEMORY OF / THE NINE HUNDRED CONFEDERATE SOLDIERS / BURIED WITHIN THIS ENCLOSE, MOST / OF WHOM DIED IN THE / HOSPITALS IN LITTLE ROCK, ARKANSAS / IN 1863." At the bottom of the west base "OUR CONFEDERATE SOLDIERS" is written in raised lettering.

Inscribed on the face of the north base is "GATHER THE SACRED DUST / OF THE WARRIORS TRIED AND TRUE / WHO BORE THE FLAG OF A NATION'S TRUST / AND FELL IN A CAUSE, THOUGH LOST STILL JUST / AND DIED FOR ME AND YOU. / AND THE DEAD THUS MEET THE DEAD, / WHILE THE LIVING O'ER THEM WEEP. / AND THE MEN BY LEE AND STONEWALL LED, / AND THE HEARTS THAT ONCE TOGETHER BLED / TOGETHER STILL THEY SLEEP."

The south face of the base contains the inscription "ALL LOST! BUT BY THE GRAVE / WHERE MARTYRED HEROES REST / HE WINS THE MOST WHO SAVES / SUCCESS IS NOT THE TEST. / IT RECKS NOT WHERE THEIR BODIES LIE / BY BLOODY HILLSIDE, PLAIN OR RIVER, / THEIR NAMES ARE BRIGHT ON FAME'S PROUD SKY / THEIR DEEDS OF VALOR LIVE FOREVER."

1994 survey indicates that the monument is currently in good condition but is surrounded by trees that will lead to quicker deterioration.

8. Statement of Significance	<u>. </u>		======
Certifying official has cons relation to other properties	sidered the significance of statewide .		
Applicable National Register	Criteria: <u>A</u>		
Criteria Considerations (Exc	eptions):F		
Areas of Significance: SOC	CIAL HISTORY	_	
		_	
		-	
Period(s) of Significance:	1913		
Significant Dates: 1913			
Significant Person(s): N/A			
Cultural Affiliation: N/A	4		
Architect/Builder: Unknown			
State significance of considerations, and areas an See continuation sheet.	nd periods of significance	criteria, c noted above.	riteria

Summary

Criterion A, statewide significance Criterion Consideration F

The Little Rock Confederate Memorial is associated with the historic context "Something So Dim It Must Be Holy": Civil War Commemorative Sculpture in Arkansas, 1886-1934 as a commemorative monument financed and erected through the efforts of an ancestral organization in Arkansas. As such, it is eligible under Criterion A with statewide significance for its associations with the efforts of the Memorial Chapter No. 48 of the United Daughters of the Confederacy to reflect members' perception of the noble character and valor of their veterans and their cause. Thus, it also meets the eligibility requirements of Criteria Consideration F: Commemorative Properties.

Elaboration

The Little Rock Confederate Memorial was erected by the Memorial Chapter No. 48 of the United Daughters of the Confederacy at a cost of \$650. Several other U.D.C. chapters contributed funds, but the Memorial Chapter paid for the large majority of the cost. The monument was dedicated on Decoration Day, May 11, 1913, with a ceremony before several hundred spectators in Little Rock's Oakland Fraternal Cemetery. Featured speaker Judge W. C. Ratcliffe praised both Northerners and Southerners for their efforts in

healing the rift between the regions, using the federal government's acquisition of and care for the Oakland Cemetery as an example. He noted that this was the first example of the U.S. government assuming responsibility for a formerly Confederate cemetery and credited the U.D.C. for encouraging the arrangement. "When the women who are supposed to be the leaders in maintaining the old spirit of prejudice take the lead in such a movement, it proves conclusively that all hatred has died, that all barriers between the North and South have been removed," he said of the U.D.C. He closed his oration by stating that "these men whose memory we honor here have not died in vain....It was for the making of a better nation." In addition to the unveiling of the monument, the day's festivities included the decoration of each of the 855 Confederate graves with roses by local schoolchildren.

The Little Rock Confederate Memorial is associated with the historic context "Something So Dim It Must Be Holy": Civil War Commemorative Sculpture in Arkansas, 1886-1934 as a commemorative monument financed and erected through the efforts of an ancestral organization in Arkansas. As such, it is eligible under Criterion A with statewide significance for its associations with the efforts of the Memorial Chapter No. 48 of the United Daughters of the Confederacy to reflect members' perception of the noble character and valor of their veterans and their cause. Thus, it also meets the eligibility requirements of Criteria Consideration F: Commemorative Properties.

*****P?P?\$\$\$\$\$\$\$\$\$\$**\$\$\$\$\$\$\$\$\$\$\$\$\$\$\$

9. Major Bibliographical References Arkansas Gazette, May 12, 1913, p. 2. Minutes of the 1913 Arkansas Division of the United Daughters of the Confederacy state meeting, p. 85, on file at the Arkansas History Commission. See continuation sheet. Previous documentation on file (NPS): preliminary determination of individual listing (36 CFR 67) has been requested. previously listed in the National Register previously determined eligible by the National Register designated a National Historic Landmark recorded by Historic American Buildings Survey recorded by Historic American Engineering Record # Primary Location of Additional Data: State historic preservation office Х

10. Geographical Data


University


Other state agency Federal agency Local government


Acreage of Property: Less than one

Other -- Specify Repository: ____

		UTM References	:	Zone	Easting	Northing		Zone	Easti	ng	North	ing
	40		A C	<u>15</u> 15	568120	3842690	B D	<u>15</u> <u>15</u>		_		_
		<u></u>	See	conti	nuation sh	eet.						
		Verbal Boundar	y Des	cript.	ion:	See conti	nuati	on sh	eet.			
	The obelisk the boundaries of which form a circle with a radius of 50 fe centered on the obelisk itself.							feet				
Boundary Justification: See continuation sheet.												
		This boundary resource.	inclu	ides a	all the pr	operty his	torio	ally	assoc	iated	l with	this
	11. Form Prepared By											
Name/Title: <u>John Slater, Special Projects Intern/AHPP Staff</u>									a <u>ff</u>			
		Organization:		<u>Arka</u>	nsas Histo	ric_Preser	<u>vatio</u>	n_Pro	gram	Date	: <u>02/</u>	13/96
		Street & Numbe	er:	323	<u>Center Str</u>	eet, Suite	1500	Tele	phone:	(50	1) 324	<u>-9880</u>
		City or Town:		<u>Litt</u>	le Rock			_ st	ate: A	IR_	Zip:	<u>72201</u>







DAVID D. DOD CAPITOL BUAND 750 000 MEMBERS ONFEDERATE 7とはたった!なて #44 Company A, LIFTLE ROCK *45 15/566630 F) MINNESOTA 15/567280, Monument 101.0895/51 92°15′ FEET J 342 7.5 MINUTE SERIES (TOPOGRAPHIC) RIVER ROCK QUADRANGLE CORP ARKANSAS +Mile 118 MPS ARKANSAS 1934 Biddle 1886 BM 271(30) SEARCY 45 MI. IVIA U. S. 67 & 167 1,7 MI. TO INTERSTATE 40 LITTLE ARKANS 45 ON FROMRATE WOMEN 1.1 MI. TO INTERSTATE 40 0062286/001595/51 CUIPTO B) Mowumant -0a つなら 日から不るドノノ田 3 Monument 8 A) CONFRORRETE VO. DIRES % | 1910 000 FEET 15/565200/3845060 BAR #1 35 ROCK