United States Department of the Interior National Park Service

National Register of Historic Places Registration Form

This form is for use in nominating or requesting determinations for individual properties and districts. See instructions in *How to Complete the National Register of Historic Places Registration Form* (National Register Bulletin 16A). Complete each item by marking "x" in the appropriate box or by entering the information requested. If an item does not apply to the property being documented, enter "N/A" for "not applicable." For functions, architectural classification, materials, and areas of significance, enter only categories and subcategories from the instructions. Place additional entries and narrative items on continuation sheets (NPS Form 10-900a). Use a typewriter, word processor, or computer, to complete all items.

storic name Samuel P. Taylor	Service Statio	on					
her names/site number Audio	Visual Com	munication	1				
Location							
reet & number 1123 W. 3 RD St.						not for p	ublication
ty or town Little Rock						□ vi	icinity
ate Arkansas co	de AR	county	Pulaski	code	119	zip code	72201
State/Federal Agency Certifica	ion					_	
does not meet the National Register crit ☐ nationally ☐ statewide ☒ locall Signature of certifying official/Title	eria. I recomme . (See continua	nd that this	r in 36 CFR Part 60. property be considered additional comment	d significant	property [M INECES [
nationally statewide locall	eria. I recomme	and that this pation sheet fo	property be considered additional comment Date	d significant s.) 28/3			
In my opinion, the property ⋈ meets	eria. I recomme	and that this pation sheet fo	property be considered additional comment Date	d significant s.) 28/ See Continuation			
In my opinion, the property meets comments.)	eria. I recomme	and that this pation sheet fo	property be considered additional comment Date	d significant s.) 28/ See Continuation			
In my opinion, the property meets comments.)	does not med	and that this pation sheet fo	property be considered additional comment Date	d significant s.) 28/ See Continuation			
In my opinion, the property Signature of certifying official/Title State or Federal agency and bureau In my opinion, the property meets comments.) Signature of certifying official/Title State or Federal agency and bureau National Park Service Certificate cereby certify that the property is: □ entered in the National Register. □ See continuation sheet	does not med	and that this pation sheet fo	property be considered additional comment Date	d significant s.) 28/ See Continuation			Date of Action
In my opinion, the property Imeets comments.) Signature of certifying official/Title State or Federal agency and bureau In my opinion, the property Imeets comments.) Signature of certifying official/Title State or Federal agency and bureau National Park Service Certificate ereby certify that the property is: entered in the National Register. See continuation sheet determined eligible for the National Register. See continuation sheet	does not med	and that this pation sheet fo	property be considered additional comment Date	See Continuation			Date of Actio
In my opinion, the property Imeets comments.) Signature of certifying official/Title State or Federal agency and bureau In my opinion, the property Imeets comments.) Signature of certifying official/Title State or Federal agency and bureau National Park Service Certificatereby certify that the property is: □ entered in the National Register. □ See continuation sheet □ determined eligible for the National Register.	does not med	and that this pation sheet fo	property be considered additional comment Date	See Continuation			Date of Actio

Name of Property	ation	County and State			
5. Classification					
Ownership of Property teck as many boxes as apply)	Category of Property (Check only one box)	Number of Resources within Property (Do not include previously listed resources in count.)			
private	building(s)	Contributing Noncontributing			
public-local	district				
public-State	site	1	_ buildings		
public-Federal	structure		sites		
	object		structure		
			objects		
		1	_ Total		
Name of related multiple p (Enter "N/A" if property is not part		Number of Contributing resources previously in the National Register	y listed		
Arkansas Highway and Tran	nsportation Era Architecture	N/A			
6. Function or Use					
Historic Functions (Enter categories from instructions)		Current Functions (Enter categories from instructions)			
COMMERCE/TRADE: Spe	ecialty Store	COMMERCE/TRADE: Specialty Store			
•					
7. Description					
Architectural Classification (Enter categories from instructions)		Materials (Enter categories from instructions)			
Art-Deco		foundation CONCRETE			
		Walls BRICK			
		Roof ASPHALT			
		Other			

Narrative Description (Describe the historic and current condition of the property on one or more continuation sheets.)

Samuel P. Taylor Service Station Name of Property	Pulaski, Arkansas County and State			
8. Statement of Significance				
Applicable National Register Criteria fark "x" in one or more boxes for the criteria qualifying the property ror National Register listing.)	Levels of Significance (local, state, national) Local			
A Property is associated with events that have made a significant contribution to the broad patterns of our history.	Areas of Significance (Enter categories from instructions) TRANSPORTATION ARCHITECTURE			
☐ B Property is associated with the lives of persons significant in our past.	ARCHITECTURE			
C Property embodies the distinctive characteristics of a type, period, or method of construction or represents the work of a master, or possesses				
high artistic values, or represents a significant and distinguishable entity whose components lack individual distinction.	Period of Significance 1938-1950			
D Property has yielded, or is likely to yield, information important in prehistory or history.				
Criteria Considerations (Mark "x" in all the boxes that apply.) Property is:	Significant Dates 1938			
A owned by a religious institution or used for religious purposes.				
B removed from its original location.	Significant Person (Complete if Criterion B is marked) N/A			
C moved from its original location.				
D a cemetery.	Cultural Affiliation (Complete if Criterion D is marked) N/A			
☐ E a reconstructed building, object, or structure.				
☐ F a commemorative property	Architect/Builder			
G less than 50 years of age or achieved significance within the past 50 years.	John Saunders			
Narrative Statement of Significance (Explain the significance of the property on one or more continuation sheets	s.)			
9. Major Bibliographical References				
Bibliography (Cite the books, articles, and other sources used in preparing this form on or	ne or more continuation sheets.)			
Dixon, Richard. To Zac Cothren. 11 July 200 Lette Program.	r in possession of Arkansas Historic Preservation			
Horton, Ken. Interview by Zac Cothren. 5 July 200	0.			
revious documentation on file (NPS): preliminary determination of individual listing (36 CFR 67) has been requested previously listed in the National Register Previously determined eligible by the National	Primary location of additional data: State Historic Preservation Office Other State Agency Federal Agency Local Government			

Previously determined eligible by the National Register designated a National Historic Landmark recorded by Historic American Buildings Survey #	Local Government University Other Name of repository: Arkansas Historic Preservation Program
recorded by Historic American Engineering Record #	

		County an	A Ctota	
ame of Property		001111, 111	d State	
0. Geographical Data				
Acreage of Property Less than 1 acre.				
UTM References (Place additional UTM references on a continuation sheet.)				
1 15 565580 3845080		3 Zone	Easting	Northing
Zone Easting Northing		4	Easting	Horning
			See continuation sh	eet .
		□.	see continuation sir	cci
Verbal Boundary Description				
(Describe the boundaries of the property on a continuation sheet.) West 50' of Lots 1&2 Block 293, Original City of Little Rock, Pu	laski County A	R		
Boundary Justification	Lania County, 11			
The boundary includes all property historically associated with the	Samuel P. Tay	lor Service	Station.	
11. Form Prepared By				
name/title Zac Cothren			0/10/00	
organization Arkansas Historic Preservation Program		date	8/18/00	
street & number 1500 Tower Bldg. 323 Center Street				
		telephone	(501) 324-9	
	State	AR_	(501) 324-9° zip code	789
city or town Little Rock				
city or town Little Rock Additional Documentation				
Additional Documentation Submit the following items with the completed form:				
Additional Documentation Submit the following items with the completed form: Sontinuation Sheets				
Additional Documentation Submit the following items with the completed form: Continuation Sheets Maps	State	AR		
Additional Documentation Submit the following items with the completed form: Sontinuation Sheets	State	AR		
Additional Documentation Submit the following items with the completed form: Sontinuation Sheets Maps	State	AR	zip code	
Additional Documentation Submit the following items with the completed form: Continuation Sheets Maps A USGS map (7.5 or 15 minute series) indicating the pro-	State	AR	zip code	
Additional Documentation Submit the following items with the completed form: Sontinuation Sheets Maps A USGS map (7.5 or 15 minute series) indicating the pro-	State	AR	zip code	
Additional Documentation Submit the following items with the completed form: Ontinuation Sheets Maps A USGS map (7.5 or 15 minute series) indicating the pro A Sketch map for historic districts and properties having Photographs	operty's location	AR	zip code	
Additional Documentation Submit the following items with the completed form: Ontinuation Sheets Maps A USGS map (7.5 or 15 minute series) indicating the pro-	operty's location	AR	zip code	
Additional Documentation Submit the following items with the completed form: Ontinuation Sheets Maps A USGS map (7.5 or 15 minute series) indicating the pro A Sketch map for historic districts and properties having Photographs Representative black and white photographs of the properties.	operty's location	AR	zip code	
Additional Documentation Submit the following items with the completed form: Ontinuation Sheets Maps A USGS map (7.5 or 15 minute series) indicating the pro A Sketch map for historic districts and properties having Photographs	operty's location	AR	zip code	
Additional Documentation Submit the following items with the completed form: Ontinuation Sheets Maps A USGS map (7.5 or 15 minute series) indicating the pro A Sketch map for historic districts and properties having Photographs Representative black and white photographs of the properties (Check with the SHPO or FPO for any additional items.)	operty's location	AR	zip code	
Additional Documentation Submit the following items with the completed form: Ontinuation Sheets Maps A USGS map (7.5 or 15 minute series) indicating the pro A Sketch map for historic districts and properties having Photographs Representative black and white photographs of the properties.	operty's location	AR	zip code	
Additional Documentation Submit the following items with the completed form: Ontinuation Sheets Maps A USGS map (7.5 or 15 minute series) indicating the pro A Sketch map for historic districts and properties having Photographs Representative black and white photographs of the properties (Check with the SHPO or FPO for any additional items.) Property Owner (Complete this item at the request of SHPO or FPO.)	operty's location	AR	zip code	
Additional Documentation Submit the following items with the completed form: Ontinuation Sheets Maps A USGS map (7.5 or 15 minute series) indicating the pro A Sketch map for historic districts and properties having Photographs Representative black and white photographs of the properties (Check with the SHPO or FPO for any additional items.) Property Owner (Complete this item at the request of SHPO or FPO.)	operty's location	AR	zip code	

with the National Historic Preservation Act, as amended (16 U.S.C. 470 et seq.)

Estimated Burden Statement: Public reporting burden for this form is estimated to average 18.1 hours per response including time for reviewing instructions, athering and maintaining data, and completing and reviewing the form. Direct comments regarding this burden estimate or any aspect of this form to the Chief, dministrative Services Division, National Park Service, P. O. Box 37127, Washington, DC 20013-7127; and the Office of Management and Budget, Paperwork Reductions Projects (1024-0018), Washington, DC 20303.

National Register of Historic Places Continuation Sheet

ection number	7	Page	1

Description

Located on the corner of West Third and Cross Street in Little Rock, the Samuel P. Taylor Service Station is being nominated under Criterion C with local significance for its distinctive Art Deco characteristics. Built in 1938, the brick building with its black structural tiles and its decorative zig zag detailing is an excellent example of an Art Deco commercial building.

Elaboration

The Samuel P. Taylor Service Station, located at 1123 West Third Street in downtown Little Rock, is an excellent example of Art Deco architecture. The building is constructed of brick with black structural glass tile used as a decorative boarder at the base of the storefront; that in conjunction with the zig zag pattern at the top of the building gives the building a very distinct Art Deco feeling. The building sits atop a continuous concrete foundation and is topped by a flat roof with a small parapet.

West/Front

The building fronts west facing Cross Street. The façade is composed of two bays. The primary bay faces Cross street and contains the principle storefront. The main entryway is beveled in the northwest corner of the building racing the street corner. The entryway is the most highly ornamented section of the building with glass structure tile from foundation up to the zig zag pattern that boarders the rooftop. The doorway is flanked on each side by seven vertical glass blocks and is topped by a metal, Art Deco door hood. Located directly above the hood is a three panel by eight panel section of glass blocks. The main feature of the entryway is a florescent clock that is original to the building and is still operational. To the south of the door is a single pane picture window covered by a non-historic cloth awning.

Three garage work stations originally were located on the south end of the building. The original garage doors were removed on two of the workstations in 1989. The opening to the first space is now filled with a single pane glass door flanked on each side by non-historic two over one windows and also covered by an awning. The center workstation is infilled with six stationary windows. The final workstation still features its original wooden garage door, but has been capped with an awning. Today there is a neon sign above each of the three former workstations that read "Audio", "Visual", and "Communications" the current name of the building. Historically the neon signs had read "oil", "truck", and "brake". The left and right hand work areas have lights that still hang over the entryways. Bay two faces West Third Street and is the location of the third workstation mentioned in the above paragraph. The side of the bay faces west toward Cross Street, and is fenestrated by a panel of glass blocks that is twelve blocks tall by fifteen blocks wide.

South/Side

The buildings southern elevation is devoid of any ornamentation. There are no black glass structural tiles or glass block. The only decorative detailing is the transition is made from the lighter colored brick to a more common red brick. It is also fenestrated with two sixteen pane windows.



The east elevation displays brick on the southernmost end of the building and white brick comprises the remainder of the building. The area with red brick has two sixteen pane windows. In the northern end of the eastern side the Art Deco influence returns with two glass block panels. Both panels are four panes tall and three panes wide.

North/Side

The north elevation mimics the Art Deco detailing located on the façade as the ziz zag detailing accents the top of the building. There are also two parallel stripes made of glass structural tile that extend across the building above the wood door and picture window that fenestrate the north elevation.

According to Mr. Horton, some damage due to neglect occurred while in use by the Safeway Company. Mr. Horton made repairs to the building, which included the roof being resealed and repairs to the interior of the building due to water damage from the leaky roof. He also removed an original garage door and replaced it with picture windows and a glass door for his business. He also said that some of the glass structural tiles had been damaged when the building was recently hit by a car, but he is going to repair the damage with material consistent with that on the building.

Integrity

Even though alterations have occurred to the building it still maintains integrity. The wooden doors have been placed on two of the work areas and awnings have been added, but the original black structural tile and original orescent clock still remain. Also the zig zag pattern that borders the roof line and the original glass block panels emphasize the building's integrity and significance as an Art Deco commercial building.

National Register of Historic Places Continuation Sheet

Section number	8	Page	1		

SUMMARY

Constructed in 1938, the Smuel P. Taylor Service Station is being nominated for its local significance under Criterion C because it embodies the distinctive characteristics of Art Deco architecture. It is also being nominated under Criterion A as a contributing resource to the historic context "Arkansas Highway History and Architecture, 1910-1965."


ELABORATION


The Samuel P. Taylor Service Station is located at the corner of Cross Street and West Third Street in downtown Little Rock. The building was constructed in 1938 on a lot previously owned by the Cross Street Christian Church. The church built a basement in 1935 and had planned to construct a church on the site, however money could not be raised and the church disbanded circa 1937. A man known as Mr. Saunders was hired to build a service station on the site. In 1938 the Samuel P. Taylor Service Station opened its doors to motorists.


The Samuel P. Taylor Service Station served motorists as a garage and gas station from its opening in 1938 until 1947. In 1947 the building was purchased by Paul Williamson and the name of the business was changed to Cross Town Gulf Service Station. Mr. Williamson served as the owner and operator of the Gulf Oil Company franchise until the business went out of operation in 1972. The building was purchased by the Safeway Corporation in 1973 and was used as storage by the Safeway Bakery Division located at 1111 West Third Street in Little Rock. It mained in the hands of the company until it was purchased by current owner Ken Horton in 1989. During the summer of 1989 he opened the building for business under the name Audio-Visual Communications. Although the building no longer serves as a service station it still greatly resembles its historic appearance and reminds those passing by of its original use.


SIGNIFICANCE

The Samuel P. Taylor Service Station is being nominated to the National Register of Historic Places with **local** significance under Criterion C as the best extant Art Deco design service station in downtown Little Rock. It is also being nominated under Criterion A for its association with the development of Arkansas highway culture, which is documented extensively in the multiple property listing. The Samuel P. Taylor Service Station is being submitted under the multiple property nomination "Arkansas Highway and Transportation Era Architecture, 1910-1965" in conjunction with the historic context "Arkansas Highway History and Architecture 1910-1965."









William William William

Ю 6 Samuel P. Taylor Service Station Pulaski Co., AR UTM 15/56580/3845080

MAIN. SELVER

LITTLE ROCK G

