60-109-N100-73

UNITED STATES DEPARTMENT OF THE INTERIOR NATIONAL PARK SERVICE

RECEIVED

# ONAL REGISTER OF HISTORIC PLACES

NVENTORY NOMINATION FORM		DATE ENTERED	ATE ENTERED			
SEE INSTRUCTIONS IN	HOW TO COMPLETE	NATIONAL REGISTER FOR PPLICABLE SECTIONS	RMS			
NAME			•			
HISTORIC						
St. Joseph's Home						
AND/OR COMMON St. Joseph's Orph	anage					
2 LOCATION						
STREET & NUMBER		p <sup>a</sup>				
Camp Robinson Roa	d	NOT FOR PUBLICAT				
CITY, TOWN		CONGRESSIONAL	DISTRICT			
North Little Rock		Second	CODE			
STATE Arkansas	CODE 05	Pulaski	119			
32 CLASSIFICATION						
CATEGORY OWNERSHIP	STATUS	Р	RESENT USE			
	*OCCUPIED	AGRICULTU				
DISTRICTPUBLIC	UNOCCUPIED					
XBUILDING(S) X_PRIVATESTRUCTUREBOTH	WORK IN PRO					
SITE PUBLIC ACQUI		0011200				
OBJECTIN PROCESS	XYES: RESTRIC					
BEING CONSIDERED	YES: UNREST					
BEING CONSIDERED	NO	MILITARY	OTHER:			
4 OWNER OF PROPERTY			T's			
		1.5,12.07				
NAME Catholic Diocese	of Little Rock	<u> </u>	( )			
STREET & NUMBER						
2415 North Tyler	. *.					
CITY, TOWN		STATE				
Little Rock	· VICINITY OF	Arkai	nsas			
LOCATION OF LEGAL D	ESCRIPTION					
COURTHOUSE. REGISTRY OF DEEDS, ETC. Circuit	Clerk's Office					
STREET & NUMBER						
	County Courthouse	STATE	•			
CITY, TOWN		Arka	·			
Little Ro			1001200			
6 REPRESENTATION IN I	EXISTING SUR	VEIS				
TITLE						
. ,						

\_\_FEDERAL \_\_STATE \_\_COUNTY \_\_LOCAL

DEPOSITORY FOR SURVEY RECORDS

CITY, TOWN

STATE



#### CONDITION

X\_EXCELLENT \_\_GOOD

\_FAIR

\_\_DETERIORATED

\_\_RUINS
\_\_UNEXPOSED

CHECK ONE

\_\_UNALTERED

CHECK ONE

X ORIGINAL SITE

\_\_MOVED DATE\_

#### DESCRIBE THE PRESENT AND ORIGINAL (IF KNOWN) PHYSICAL APPEARANCE

St. Joseph's Orphanage is a massive three-storey structure of pressed brick resting on a foundation of cut stone. In addition to the three storeys, the eighty-room building contains a full attic and basement. St. Joseph's Orphanage was constructed in 1910 at a cost of \$ 150,000, which amount was furnished by the Little Rock Catholic Diocese. The building is self-sufficient, containing the original electric plant and water system installed in 1910.

The building is topped with a hipped, red-tile roof, which features unusual miniature dormers with circular-shaped air vents. Four tall, slender chimneys project from the roof on its front slope. Rows of finial-like projections extend from the roof along the ridge lines.

St. Joseph's Orphanage consists of a large, recessed center section and a projecting wing on either side. Two-storey wooden porches are found on the extreme east and west elevations of the building. The upper levels of each porch are supported by one-storey Doric-capital columns and feature very slender turned balusters. The roof of each porch features a deck surrounded by a railing.

The building is surmounted by a cupola, which rests on a square base set into the ridge line at the center of the building. A wooden railing with starshaped designs surrounds the round-roofed cupola. The cupola is topped by a white cross.

The four corners of the two projecting wings are marked by quions. A string course follows the third-storey line. The third-storey brick is laid in such a way as to give the appearance of wood planks.

Windows are rectangular, with cast stone lugsills. First- and second-storey windows in the center of the facades of the projecting wings are marked by brickwork in a segmental-arched pattern.

The most distinctive feature of the building is the main entry, located in the center of the facade. The projecting entry is set under a wooden semi-circular arch. The bay containing the main entry is of cast stone with brick trim. It features rectangular pilasters resting on paneled bases. Set above a multi-lite window over the double entry doors is a rounded, multi-lite fanlight. The entry doors are flanked by rectangular pilasters, over which is a semi-circle with keystone.

The projecting wing on the north of the building contains the chapel which was completed a few months later than the other sections of the building. The focal points in the chapel are the tall, arched, stained-glass windows and, inside, the altar, which is set into an arched bay.

Form No. 10-300a (flev. 10-74)

## UNITED STATES DEPARTMENT OF THE INTERIOR NATIONAL PARK SERVICE

# IONAL REGISTER OF HISTORIC PLACES INVENTORY -- NOMINATION FORM

FOR NPS USE ONLY	
RECEIVED	
DATE ENTERED	

**CONTINUATION SHEET** 

ITEM NUMBER

PAGE

1

Interiors of the building utilize black veined marble in floors and walls. Oak woodwork abounds. Mantels feature engaged columns and brass hearth covers.

There have been no major alterations or additions to St. Joseph's Orphanage. Minor alterations include the replacement of the original oak double doors in the entry with modern glass doors and the addition of screening to the second-storey porch on the west elevation.

St. Joseph's Orphanage rests on the crest of a hill overlooking North Little Rock and Little Rock. The building remains well preserved and is in excellent condition.

DE	RI	0	0
FE	пι	U	u

#### AREAS OF SIGNIFICANCE -- CHECK AND JUSTIFY BELOW

PREHISTORIC	_ARCHEOLOGY-PREHISTORIC	COMMUNITY PLANNING	_LANDSCAPE ARCHITECTURE	X_RELIGION
1400.1499	_ARCHEOLOGY-HISTORIC	CONSERVATION	LAW	SCIENCE
1500-1599	AGRICULTURE	ECONOMICS	LITERATURE	SCULPTURE
1600-1699	XARCHITECTURE	EDUCATION	MILITARY ·	X_SOCIAL/HUMANITARIAN
1700-1799	ART	ENGINEERING	MUSIC	THEATER
1800-1899	COMMERCE	_EXPLORATION/SETTLEMENT	PHILOSOPHY	TRANSPORTATION
X 1900-	COMMUNICATIONS	INDUSTRY	POLITICS/GOVERNMENT	_OTHER (SPECIFY)
		INVENTION		

SPECIFIC DATES

#### BUILDER/ARCHITECT

#### STATEMENT OF SIGNIFICANCE

From many points in the cities of North Little Rock and Little Rock, the three-storey St. Joseph's Orphanage may be seen commanding the crest of a hill on the edge of North Little Rock. Built in 1910, St. Joseph's Orphanage has long been an architectural and historical landmark in the area. The edifice is constructed of pressed brick and cut stone and is surmounted with a red-tile roof. The building is topped by a cupola, from which rises a white cross, signifying the Christian basis of the Orphanage. The function of the building as an orphanage makes it representative of the humanitarian aspect of life in America. Orphanages have played a vital role in the American social system. As a religious institution, St. Joseph's Orphanage has achieved distinction in its duration and success. The establishment of St. Joseph's Orphanage was a direct result of the efforts of Bishop John B. Morris of the Little Rock Catholic Diocese. Bishop Morris was one of the most important figures in Catholicism in this country.

John Baptist Morris was born in 1866 in Hendersonville, Tennessee. He attended St. Mary's College in Kentucky and American College in Rome, Italy. Morris was ordained to the priesthood in 1892 and was appointed pastor of St. Mary's Catholic Church in Nashville, Tennessee. In 1901 he was made Vicar-General of the diocese in Nashville. In 1905 Pope Pius X elevated him to the rank of Domestic Prelate. In 1906 Morris was consecrated Bishop Coadjutor of the Little Rock diocese. In 1907 he was appointed Preconized Bishop of Acmonia and Coadjutor - Bishop of Little Rock.

The appointment of Morris as Bishop of the Little Rock Diocese marks and era of enterprise in the diocese. Bishop Morris is credited with the establishment of Little Rock College in 1908 and, in 1920, the opening of the first normal school for Catholic teachers. In 1921 Bishop Morris organized the Catholic Lay Council of Arkansas, an organization of all the Catholic laity of the state for the purpose of developing Catholic organizations in outlying parts of the state. Bishop Morris was responsible for opening a Protectory for Boys in White County in 1921. Under Bishop Morris' direction St. Mary's Academy was completed and St. Vincent's Infirmary was expanded.

A part of the religious philosophy of Bishop Morris was "No church can hope for permanent success or growth that does not actively identify itself with works of charity." This philosophy is reflected in Morris' establishment of St. Joseph's Orphanage. On July 1, 1907, Bishop Morris bought 720 acres

Form No. 10-300a (Sev. 10-74)

## UNITED STATES DEPARTMENT OF THE INTERIOR NATIONAL PARK SERVICE

# IONAL REGISTER OF HISTORIC PLACES INVENTORY -- NOMINATION FORM

,	 
St.	
	***

CONTINUATION SHEET

ITEM NUMBER 8

PAGE 1

DATE ENTERED

of land four miles north of North Little Rock (then called "Argenta"). A few frame buildings were on the land, and orphans were housed in them immediately. The Benedictine Sisters of Shoal Creek, Arkansas, took charge of the operations. The Sisters established a school there for the orphans and for children of neighboring families.

In July, 1908, construction of St. Joseph's Orphanage was begun and in April, 1910, was completed. The cost was \$150,000. The sole source of the money was diocesan funds.

Bishop Morris believed that the atmosphere of a farm was the best situation in which to live. Thus, he kept over three hundred acres in cultivation. The government maintained an agricultural experiment station on the land for a number of years. Ninety acres is still devoted to a fruit orchard.

St. Joseph's Orphanage (the building) has been in continuous operation since its construction in 1910. For three years during World War I the building was turned over to the United States Army for housing Camp Pike (now Camp Robinson) military personnel. Bishop Morris relocated the children at another site for the duration.

Today the orphanage is still serving in the capacity for which it was constructed. St. Joseph's Orphanage stands as a monument to Bishop John B. Morris. It is also one of Arkansas' finest symbols of the humanitarianism which has ennobled life in America. The grand design and hill-crest prominence of St. Joseph's seem in accord with the nobility of the building's purpose and of its builder.

MAJOR BIBLIOGI	RAPHICAL REFER	ENCES	
Arkansas Gazette. M J. "Bishop John B. Morr	ay 15, 1910. uly 11, 1954. is", The Guardian, Vo		ver Jubilee Number),
June 16, 1917 Brockman, Sister Jan Arkansas, Oct	e Frances. Interview	at St. Joseph's Homo	e, North Little Rock,
<b>OGEOGRAPHICAL</b>	DATA		
UTM REFERENCES	PERTY Less than one acr		
A 115 5 616 6141 ZONE EASTING	5 318 512 71410 NORTHING	B ZONE EASTING	NORTHING
VERBAL BOUNDARY DES	CRIPTION	DII LILI	
VERBAL BOORDANT DES			
	•		
LIST ALL STATES AN	ND COUNTIES FOR PROPERTIE	S OVERLAPPING STATE OR	COUNTY BOUNDARIES
		•	CODE
STATE	CODE	COUNTY	CODE
STATE	CODE	COUNTY	CODE
SIAIL			
TODAK DOEDADE	יח pv		
FORM PREPARE	ם עם עו		·
	Taylor, Historian		
ORGANIZATION			DATE
Arkansas	s Historic Preservation	on Program	12-9-75
STREET & NUMBER			TELEPHONE (501) 371-1639
	t Markham		STATE
CITY OR TOWN Little	Rock		Arkansas
STATE HISTORI		OFFICER CERTI	FICATION
MSTATE HISTORI	CPRESERVATION	THE PROPERTY WITHIN THE	STATE IS:
THE EV	ALUATED SIGNIFICANCE OF		OCAL \(
NATIONAL			
As the designated State Histor	ic Preservation Officer for the N	ational Historic Preservation A	ct of 1966 (Public Law 89-665). I
hereby nominate this property	for inclusion in the National R	egister and certify that it has	been evaluated according to the
criteria and procedures set fort	th by the National Park Service.		D X
		- Lan	end
STATE HISTORIC PRESERVATIO	NOFFICER SIGNATURE Anne Ba	-	
TITLE State Histor	ic Preservation Offic	er	DATE 12-9-75
DR NPS USE ONLY			
I HEREBY CERTIFY THAT T	HIS PHOPERIT IS MIGEORED	HT THE PATIONAL REGIOTES	
			DATE
	CHEOLOGY AND HISTORIC PR	IESERVATION	DATE
grant and the second se			00% - 10% - 10% - 10% - 10% - 10% - 10% - 10% - 10% - 10% - 10% - 10% - 10% - 10% - 10% - 10% - 10% - 10% - 10%
TITLE State Histor FOR NPS USE ONLY I HEREBY CERTIFY THAT T	ic Preservation Offic	er IN THE NATIONAL REGISTER	DATE

Form No. 10-300a (Rev. 10-74)

UNITED STATES DEPARTMENT OF THE INTERIOR NATIONAL PARK SERVICE

# INVENTORY -- NOMINATION FORM

FOR NPS USE ONLY

RECEIVED

DATE ENTERED

**CONTINUATION SHEET** 

**ITEM NUMBER** 

PAGE

1

Herndon, Dallas T. Centennial History of Arkansas. Little Rock: S. J. Clarke Publishing Company, 1922.

Marquis, Albert Nelson, ed. Who's Who In America. Vol. XVI. Chicago: A. N. Marquis Company, 1930-31.

# NATIONAL REGISTER OF HISTORIC PLACES PROPERTY PHOTOGRAPH FORM

FOR NPS USE ONLY

RECIEVED

DATE ENTERED

SEE INSTRUCTIONS IN HOW TO COMPLETE NATIONAL REGISTER FORMS
TYPE ALL ENTRIES -- ENCLOSE WITH PHOTOGRAPH

11

NAME

HISTORIC

St. Joseph's Home

AND/OR COMMON

St. Joseph's Orphanage

2

LOCATION

North Little Rock

CITY, TOWN

\_VICINITY OF

STATE

COUNTY

Arkansas

Pulaski

3

**PHOTO REFERENCE** 

PHOTO CREDIT Sandra Taylor

DATE OF PHOTO 1975

NEGATIVE FILED AT Arkansas Historic Preservation Program

4

**IDENTIFICATION** 


DESCRIBE VIEW, DIRECTION, ETC. IF DISTRICT, GIVE BUILDING NAME & STREET

DESCRIBE VIEW, DIRECTION, ETG. II DIGITION, GITT DOLLENG IN MILE DE

Facade viewed from the south

**РНОТО NO.** 

1



## NATIONAL REGISTER OF HISTORIC PLACES PROPERTY PHOTOGRAPH FORM

FOR NPS USE ONLY

RECIEVED

DATE ENTERED

SEE INSTRUCTIONS IN HOW TO COMPLETE NATIONAL REGISTER FORMS

TYPE ALL ENTRIES -- ENCLOSE WITH PHOTOGRAPH

II.

### NAME

HISTORIC

St. Joseph's Home

AND/OR COMMON

St. Joseph's Orphanage

2

#### LOCATION

CITY, TOWN

\_\_\_VICINITY OF

STATE

COUNTY

North Little Rock

Arkansas

Pulaski

3

#### **PHOTO REFERENCE**

PHOTO CREDIT Sandra Taylor

DATE OF PHOTO 1975

NEGATIVE FILED AT Arkansas Historic Preservation Program


4

#### **IDENTIFICATION**

DESCRIBE VIEW. DIRECTION, ETC. IF DISTRICT, GIVE BUILDING NAME & STREET North elevation, viewed from the northwest

PHOTO NO.

2



### NATIONAL REGISTER OF HISTORIC PLACES PROPERTY PHOTOGRAPH FORM

FOR NPS USE ONLY
RECIEVED

DATE ENTERED

SEE INSTRUCTIONS IN HOW TO COMPLETE NATIONAL REGISTER FORMS

TYPE ALL ENTRIES -- ENCLOSE WITH PHOTOGRAPH

1

### NAME

HISTORIC

St. Joseph's Home

AND/OR COMMON

St. Joseph's Orphanage

2

### LOCATION

CITY, TOWN

\_\_\_VICINITY OF

STATE

COUNTY

North Little Rock

Arkansas

Pulaski

3

#### PHOTO REFERENCE

PHOTO CREDIT Sandra Taylor

DATE OF PHOTO

1975

NEGATIVE FILED AT Arkansas Historic Preservation Program


4

#### **IDENTIFICATION**

DESCRIBE VIEW, DIRECTION, ETC. IF DISTRICT, GIVE BUILDING NAME & STREET East elevation, viewed from the east

PHOTO NO.

3



### NATIONAL REGISTER OF HISTORIC PLACES PROPERTY PHOTOGRAPH FORM

FOR NPS USE ONLY

RECIEVED

DATE ENTERED

SEE INSTRUCTIONS IN HOW TO COMPLETE NATIONAL REGISTER FORMS TYPE ALL ENTRIES -- ENCLOSE WITH PHOTOGRAPH

**NAME** 

HISTORIC

St. Joseph's Home

AND/OR COMMON

St. Joseph's Orphanage

LOCATION

CITY, TOWN

VICINITY OF

STATE

COUNTY

North Little Rock

Arkansas

Pulaski

PHOTO REFERENCE

PHOTO CREDIT

Sandra Taylor

DATE OF PHOTO

1975

**NEGATIVE FILED AT** 


Arkansas Historic Preservation Program

**IDENTIFICATION** 

DESCRIBE VIEW, DIRECTION, ETC. IF DISTRICT, GIVE BUILDING NAME & STREET

Entry, viewed from the south

PHOTO NO.



### NATIONAL REGISTER OF HISTORIC PLACES PROPERTY PHOTOGRAPH FORM

FOR NPS USE ONLY

RECIEVED

DATE ENTERED

SEE INSTRUCTIONS IN HOW TO COMPLETE NATIONAL REGISTER FORMS TYPE ALL ENTRIES -- ENCLOSE WITH PHOTOGRAPH

NAME

HISTORIC

St. Joseph's Home

AND/OR COMMON

St. Joseph's Orphanage

LOCATION

CITY, TOWN

VICINITY OF

STATE

COUNTY

North Little Rock

Arkansas

Pulaski

PHOTO REFERENCE

PHOTO CREDIT Sandra Taylor

DATE OF PHOTO 1975

NEGATIVE FILED AT Arkansas Historic Preservation Program


**IDENTIFICATION** 

DESCRIBE VIEW, DIRECTION, ETC. IF DISTRICT, GIVE BUILDING NAME & STREET

PHOTO NO.

5

Mantel with brass hearth cover



### NATIONAL REGISTER OF HISTORIC PLACES PROPERTY MAP FORM

FOR NP	s us	EON	ILY		
RECEIVI	<b>.</b>				
III GEI					

SEE INSTRUCTIONS IN HOW TO COMPLETE NATIONAL REGISTER FORMS

TYPE ALL ENTRIES -- ENCLOSE WITH MAP

NAME

HISTORIC

St. Joseph's Home

AND/OR COMMON

St. Joseph's Orphanage

LOCATION

CITY, TOWN

\_\_\_VICINITY OF

COUNTY

STATE

North Little Rock

Pulaski

Arkansas

MAP REFERENCE

SOURCE United States Geological Survey

SCALE

1:24000

DATE 1961 (photo revised 1970)

**REQUIREMENTS** 

TO BE INCLUDED ON ALL MAPS

- 1. PROPERTY BOUNDARIES
- 2. NORTH ARROW
- 3. UTM REFERENCES

INT: 3464-75

