
im tis. 10-200 (P.ov. 10-14)

60-116-6100-74 UNTIED STATES DEPARTMENT OF THE INTERIOR NATIONAL PARK SERVICE

JATIONAL REGISTER OF HISTORIC PLACES . VENTORY -- NOMINATION FORM



SEE INSTRUCTIONS IN HOW TO COMPLETE NATIONAL REGISTER FORMS TYPE ALL ENTRIES -- COMPLETE APPLICABLE SECTIONS

NAME

HISTORIC Walnut Grove Methodist Church

AND/OR COMMON

LOCATION

STREET	Ł	NUMBER

Road	-NOT FOR PUBLICATIO	N
	CONGRESSIONAL DIS	TRICT
	Second	
CODE	COUNTY	CODE
05	Pulaski	039
	CODE	CONGRESSIONAL DIS VICINITY OF Second CODE COUNTY

CLASSIFICATION

CATEGORY	OWNERSHIP	STATUS	PRES	ENTUSE
_DISTRICT	PUBLIC	OCCUPIED	AGRICULTURE	MUSEUM
X-BUILDING(S)	XPRIVATE	UNOCCUPIED	COMMERCIAL	PARK
STRUCTURE	вотн	X_WORK IN PROGRESS	EDUCATIONAL	PRIVATE RESIDENCE
SITE	PUBLIC ACQUISITION	ACCESSIBLE	ENTERTAINMENT	X_RELIGIOUS
_OBJECT	IN PROCESS	X_YES: RESTRICTED	GOVERNMENT	SCIENTIFIC
/	BEING CONSIDERED	YES: UNRESTRICTED	INDUSTRIAL	TRANSPORTATION
		NO	MILITABY	OTHER:

OWNER OF PROPERTY

Δ.	M	F

United Methodist Church, Dr. Ed Dunlap, District Superintendent

STREET & NUMBER		
715 Center		
CITY, TOWN		STATE
Little Roc	VICINITY OF	Arkansas
LOCATION OF	FLEGAL DESCRIPTION	
COURTHOUSE. REGISTRY OF DEEDS, ETC.	Pulaski County Courthouse	
STREET & NUMBER		
	Markham and Spring	
CITY, TOWN		STATE
Activity in the second second	Little Rock	Arkansas
	TION IN EXISTING SURVEY	ζS
DATE	FEDER/	ALSTATECOUNTYLOCAL
DEPOSITORY FUR	.	
CITY, TOWN		STATE

DESCRIPTION

CONDITION

EXCELLENT	DETERIORATED
X_600D	RUINS
FAIR	UNEXPOSED

__UNALTERED

XALTERED

CHECK ONE

XORIGINAL SITE

DESCRIBE THE PRESENT AND ORIGINAL (IF KNOWN) PHYSICAL APPEARANCE

Walnut Grove Methodist Church, located on Walnut Grove Road (a short connecting road between Kanis and Burlingame Roads) about twelve miles west of Little Rock, is the oldest original Methodist Church building in Pulaski County.

The congregation began as a loosely structured Methodist Society that met for - no telling how long - in the old White Oak Grove Public School House nearby. A Quarterly Conference of Methodist Churches officially chartered the Walnut Grove Methodist Church on March 8, 1885, but the Church continued to meet at the White Oak School building.

The first pastor was the Reverend W. W. Mills, the secretary was Mrs. Paralee Bland White, the Presiding Elder was either the Reverend A. W. Winfield or the Reverend Andrew Hunter, and Charles Galloway was Bishop of Arkansas Methodism.

The property, consisting of one acre of land located on the west bank of Fletcher Creek,was deeded to the first trustees - Josiah Anderson White, James Motes, and Thomas Bland - by Moses and Rebecca Bland. The secretary, Paralee Bland, was the daughter of the Moses Blands.

Shortly afterward, the present building was erected and has remained unaltered except for the addition in the 1950's of two small classrooms at the rear of the one-room church.

After a period of high water, the bank of the creek eroded toward the church, making it necessary to ease the building over several feet from the creek, but it sets on the original foundation of field stone.

From the beginning it has been known far and wide as the Walnut Grove Church. The building, an original one-room rural house of worship, faces west. The exterior is of slightly rough-sawn clapboard that has always been painted white. It is representative of the typical, rural public building of this area constructed near the turn of the century. The original roof was handriver wood shingles, but has been replaced with composition shingles.

The front double doors, located in the facade of the center west wall, provide the only entrance into the sanctuary. They are paneled, with beveled upper and lower insets. Above them is a top pointed louvre that gives attic circulation.

The ten windows - five on each side of the building - are long-paned ones with the lower sash for raising to air out the building.

The front steps, made of heavy planks, are three treads and three risers high.

Form No. 10-300a (Rev. 10-74)

> UNITED STATES DEPARTMENT OF THE INTERIOR NATIONAL PARK SERVICE

FOR NPS USE ONLY	2-19 - 197	*	
RECEIVED			

TIONAL REGISTER OF HISTORIC PLACES INVENTORY -- NOMINATION FORM

DATE ENTERED

CONTINUATION SHEET

ITEM NUMBER 7 PAGE 1

The interior is walled and ceiled, entirely with wood planks and have been painted white. A wall ladder provides access to the attic.

The old pews are the real hallmark of the authenticity of this landmark. They are made of wide pine planks, one each for the seat and back, and are put together with square nails, and neatly finished with plain smooth molding sawed by a local saw mill. They remain in the natural, never having been stained, painted or varnished. All told, they provide seating for about 80 or 90 persons.

The floors are of old, four-inch, planed plank flooring.

There is an old brick flue for a wood-burning stove against the inside west wall.

The chancel is a simple homemade country style, the top railing being a wood beam, with vertical rungs attached to it. A lower beam secured to the floor of a ten-inch high platform, extends forward a bit to provide a kneeling altar.

The pulpit in the center of the platform, is made from the wooden parts of the original church organ.

Several lovely church appurtenances, or furnishings, the old wall reflectorbacked kerosene lamps, the central hanging oil lamp, and an antique secretary used for keeping records and literature, have been preserved, though vandalism has caused some destruction.

Most of the records of the church, which includes the names of ministers, presiding elders, bishops, members and financial and other data, from the beginning, are in good condition.

An old black walnut tree, about as old as the church, stands in the yard, as well as numerous redbud and dogwood trees. Many wild flowers such as oristata iris, deer tongue, Indian pinks grew along the creek bank.

The creek itself, continues to flow the year around, and is the water source of several swimming holes and clubs along the country side. Form No. 10-300a (Rev. 10-74)

UNITED STATES DEPARTMENT OF THE INTERIOR NATIONAL PARK SERVICE

FOR NPS USE ONLY

RECEIVED

NATIONAL REGISTER OF HISTORIC PLACES **INVENTORY -- NOMINATION FORM**

DATE ENTERED

CONTINUATION SHEET

ITEM NUMBER PAGE 7 2

These were the days of the early circuit riders, and since none of the small rural churches could support a minister by itself, several churches were ministered to by one pastor, having one Sunday morning worship service each month, and a summer revival each year. Sunday school was an every Sunday event, held by the members themselves. Community singing, an occasional funeral service, prayer meeting and Bible study classes have been the orders of the day from time to time. An evening vesper service is held every third Sunday evening at 6:00, at this time.

SIGNIFICANCE

PERIOD	AF	EAS OF SIGNIFICANCE CH	IECK AND JUSTIFY BELOW	
PREHISTORIC 400-1499 J0-1599 600-1699 1700-1799 x.1800-1899 1900-	ARCHEOLOGY-PREHISTORIC ARCHEOLOGY-HISTORIC AGRICULTURE ARCHITECTURE ART COMMERCE COMMUNICATIONS	COMMUNITY PLANNING CONSERVATION ECONOMICS EDUCATION ENGINEERING EXPLORATION/SETTLEMENT INDUSTRY INVENTION	LANDSCAPE ARCHITECTURE LAW LITERATURE MILITARY MUSIC PHILOSOPHY POLITICS/GOVERNMENT	XRELIGION SCIENCE SCULPTURE SOCIAL/HUMANITARIAN THEATER TRANSPORTATION OTHER (SPECIFY)

SPECIFIC DATES 1880 to 1888

BUILDER/ARCHITECT

The people themselves .

1.10

STATEMENT OF SIGNIFICANCE

During this bicentennial year, when authentic history is so much in our thinking, the Methodist deonomination is restoring hundreds of its historic edifices in America, not for those values alone, but for continued community and church use. The aesthetic and nostalgic are also values to be cherished and preserved.


Walnut Grove is in the process of a face-lifting, being completely restored to its original appearance with as many of its original furnishings as possible. Since the denomination is connectional in its origin and policy, others are providing some money, skill and manpower to bring this about. First Methodist Church of downtown Little Rock is at present financing and working with some of the local people to complete this effort during this historic year.

The state of preservation of this authentic place of worship, in a completely rural setting, is excellent.

Walnut Grove Methodist Church has stood on this plot alongside Fletcher Creek for nearly a century, as a sentinel of the Christian faith, and has been open to all people at all times for community and religious purposes.

Many descendants of these early families living in Arkansas and elsewhere, as well as local residents, are interested in preserving this historic landmark, believing as they do, in its authentic worthiness.

Arkansas Gazette, F		RENCES ,	
Henker, Fred O., "F		ulaski County."	
Pulaski County Histo	orical Review, Vol.	XXI, March, 1973	
Newport Independent	, March 31, 1976.		
Walnut Grove Church	Records, 1888-1950	-	
State and the second	and the second	in the second	
GEOGRAPHICALI	DATA		
ACREAGE OF NOMINATED PROPER			
UTM REFERENCES			
Alust Island 71 or of	اعروا معتام مرما	B1. 1. 1	
ZONE EASTING	NORTHING	ZONE EASTING N	IORTHING
			111111
VERBAL BOUNDARY DESCR	IPTION		
		states in the second second	
6870	198	· · · · · · · · · · · · · · · · · · ·	· · · · · · · · ·
LIST ALL STATES AND	COUNTIES FOR PROPERTI	ES OVERLAPPING STATE OR COUNTY	BOUNDARIES
STATE .	CODE	COUNTY	CODE
STATE	CODE	COUNTY	CODE
FORM PREPARED	BY		
Sarah Galloway			· · · · · · · · · · · · · · · · · · ·
ORGANIZATION Mathadiat Church	•	DATE 0_20_7	c
Methodist Church STREET & NUMBER		9-20-7 TELEPHON	the second se
Route 3, Box 260	anan dinizanti .du a		371-2763
CITY OR TOWN		STATE	
Little Rock		Arkans	as .
STATE HISTORIC	PRESERVATION	OFFICER CERTIFICAT	TION
		HIS PROPERTY WITHIN THE STATE	
NATIONAL	STATE	· · · · · · · · · · · · · · · · · · ·	
	inclusion in the National Re	tional Historic Preservation Act of 1966 gister and certify that it has been eval	
STATE HISTORIC PRESERVATION OF		rtley Thhese	an
	ic Preservation Off	ana daladaria ta successive a state and a successive and	12-14-76
FDP. NPS USE ONLY			
HEREBY CERTIFY THAT THIS		NTHE NATIONAL REGISTER	5. s
		DATE	
DIRECTOR, OFFICE OF ARCHE	DLOGY AND HISTORIC PRE	SERVATION DATE	
KEEPER OF THE NATIONAL RE	GISTER		



UNITED STATES DEPARTMENT OF THE INTERIOR NATIONAL PARK SERVICE

NATIONAL REGISTER OF HISTORIC PLACES PROPERTY PHOTOGRAPH FORM

100	-	Mars O	ALC:	ON		• •
- I⊦O	ж	NP5	USE	υ	NL	ľ

RECEIVED

DATE ENTERED

SEE INSTRUCTIONS IN HOW TO COMPLETE NATIONAL REGISTER FORMS TYPE ALL ENTRIES --JENCLOSE WITH PHOTOGRAPH


1	NAME	
	NISTORIC Walnut Grove Methodist Church	
	AND/OR COMMON	
2.	LOCATION	
	CITY. TOWN FerndaleVICINITY OF COUNTY Pulaski STA	TE Arkansas
5	PHOTO REFERENCE	
Marca d	PHOTO CREDIT BOD DUNN DATE OF PHOTO 1976	
	NEGATIVE FILED AT Arkansas Historic Preservation Program	
	IDENTIFICATION	Barlan (aspergels and 1996) 1995 1996 1994 199
	DESCRIBE VIEW, DIRECTION, ETC. IF DISTRICT, GIVE BUILDING NAME & STREET PHOTO	ND
	view of west elevation 1	

INT: 2983-75

2 6



G



Form No. 10-301a (Rev. 10-74)

C . S . M

° .

UNITED STATES DEPARTMENT OF THE INTERIOR NATIONAL PARK SERVICE

NATIONAL REGISTER OF HISTORIC PLACES PROPERTY PHOTOGRAPH FORM

FOR NPS USE ONLY


RECEIVED

DATE ENTERED

SEE INSTRUCTIONS IN HOW TO COMPLETE NATIONAL REGISTER FORMS TYPE ALL ENTRIES -- ENCLOSE WITH PHOTOGRAPH

£	NAME HISTORIC Walnut Grove Methodist Church	
	AND/OR COMMON	- 1
	LOCATION CITY. TOWN FerndaleVICINITY OF COUNTY Pulaski STATEArkansas	
	PHOTO REFERENCE PHOTO CREDIT BOD Dunn DATE OF PHOTO 1976 NEGATIVE FILED AT Arkansas Historic Preservation Program	- ! !
	DENTIFICATION DESCRIBE VIEW, DIRECTION, ETC. IF DISTRICT. GIVE BUILDING NAME & STREET view of south elevation 3	

INT: 2983-75



UNITED STATES DEPARTMENT OF THE INTERIOR NATIONAL PARK SERVICE

NATIONAL REGISTER OF HISTORIC PLACES PROPERTY PHOTOGRAPH FORM

FOR NPS USE ONLY

RECEIVED

DATE ENTERED


.

SEE INSTRUCTIONS IN HOW TO COMPLETE NATIONAL REGISTER FORMS TYPE ALL ENTRIES --IENCLOSE WITH PHOTOGRAPH

	NAME									
	HISTORIC	Waln	ut Grove	Methodis	t Church					
	AND/OR COMMON									
Z	LOCA	non	V.						,,,,,,,,,,,,,,,,,,,,,,,,,,,,,,,,,,,,,,	
	CITY, TOWN	Fern	dale		VICINITY OF		COUNTY Pulask	i	STATEArkansas	
8	PHOT	ORE	FEREN	CE					1997 - Charles Control of Control	
	PHOTO CREDIT BOD Dunn				DATE OF PHOTO 1976					
	NEGATIVE FILED AT Arkansas Historic Preservation Program									
21	IDENTIFICATION									
	DESCRIBE VIEW, DIRECTION, ETC. IF DISTRICT, GIVE BUILDING NAME & STREET view of north elevation							PHOTO NO.		
							4			

INT: 2983-75





UNITED STATES DEPARTMENT OF THE INTERIOR FOR NPS USE ONLY NATIONAL PARK SERVICE RECEIVED NATIONAL REGISTER OF HISTORIC PLACES PROPERTY PHOTOGRAPH FORM DATE ENTERED SEE INSTRUCTIONS IN HOW TO COMPLETE NATIONAL REGISTER FORMS TYPE ALL ENTRIES -- IENCLOSE WITH PHOTOGRAPH NAME Walnut Grove Methodist Church HISTORIC AND/OR COMMON **LOCATION**

CITY, TOWN	Ferndale		COUNTY	Pulaski	L STATE	Arkansas
 PHOTO CREDI		oric Preservation Pro	DATE OF	рното]	1976	
	IFICATION W. DIRECTION, ETC. IF DISTRICT. view of east eleva	GIVE BUILDING NAME & STREET			рното но. 2	

INT: 2983-75


٤

3. 1

G

Form No. 10-301a (Rev. 10-74)

51



UNITED STATES DEPARTMENT OF THE INTERIOR NATIONAL PARK SERVICE

NATIONAL REGISTER OF HISTORIC PLACES PROPERTY PHOTOGRAPH FORM

FOR NP	S USE	ONLY
--------	-------	------

RECEIVED

DATE ENTERED

SEE INSTRUCTIONS IN HOW TO COMPLETE NATIONAL REGISTER FORMS TYPE ALL ENTRIES -- ENCLOSE WITH PHOTOGRAPH


NAME Walnut Grove Methodist Church HISTORIC AND/OR COMMON LOCATION CITY. TOWN Ferndale _VICINITY OF COUNTY Pulaski STATE Arkansas **PHOTO REFERENCE** PHOTO CREDIT Bob Dunn DATE OF PHOTO 1976 NEGATIVE FILED AT Arkansas Historic Preservation Program IDENTIFICATION DESCRIBE VIEW, DIRECTION, ETC. IF DISTRICT, GIVE BUILDING NAME & STREET PHOTO NO. view of interior 5

INT: 2983-75

£,

а

G -



Form No. 10-301 (Rev. <u>1</u>0-74)

UNITED STATES DEPARTMENT OF THE INTERIOR NATIONAL PARK SERVICE

NATIONAL REGISTER OF HISTORIC PLACES PROPERTY MAP FORM

FOR NPS	USE ONI	.Υ		
RECEIVE)			
DATE EN	TERED		,	

SEE INSTRUCTIONS IN HOW TO COMPLETE NATIONAL REGISTER FORMS TYPE ALL ENTRIES -- ENCLOSE WITH MAP

NAME

	HISTORIC	Walnut Grove 1	Methodist Chur	ch				
	AND/OR COM	MON						
ž.	LOCAT	ION Ferndale	VICINIT	YOF	COUNTY	Pulaski	STATE 2	Arkansas
	MAP R	EFERENCE U.S.G.S.						
	SCALE	1:24,000	DATE	1963				
<u>0</u> 0	TO BE INCL	REMENTS UDED ON ALL MAPS BTY BOUNDARIES			81	*****		208675

1. PROFERST BOOM

2. NORTH ARROW 3. UTM REFERENCES INT: 2986-73



3