NPS	Fo	rm	1	0-90	0
(Rev	•	8-8	6)	

NATIONAL REGISTER OF HISTORIC PLACES REGISTRATION FORM

1. Name of Property			
historic name: <u>Jeffries House</u>			
other name/site number: <u>PU 0084</u>			
2. Location			
street & number: <u>415_Skyline_Drive</u>			
		not for	publication: <u>N/A</u>
city/town: North Little Rock		-	vicinity: <u>N/A</u>
ate: <u>AR</u> county: <u>Pulaski</u>	code:	<u>AR 119</u>	zip code: <u>72116</u>
3. Classification			
Ownership of Property: Private		INT CLEES;	▋▇▆▙▖▖▖▖▖▖▖▖▖▖▖▖
Category of Property: <u>Building</u>			
Number of Resources within Property:			
Contributing Noncontributing			
2 buildings			

2	buildings
	sites
1	structures
	objects
2	<u> </u>

Number of contributing resources previously listed in the National Register: $\underline{N/A}$

Name of related multiple property listing: <u>Pre-Depression Houses and</u> <u>Outbuildings of "Edgemont in Park Hill"</u>

4. State/Federal Agency Certificati	on
of 1986, as amended, I hereby certi request for determination of eligib standards for registering propertie Historic Places and meets the proce set forth in 36 CFR Part 60. In my	ility meets the documentation s in the National Register of dural and professional requirements
Signature of certifying official	<u>4-2-92</u> Date
Arkansas Historic Preservation Prog State or Federal agency and bureau	ram
In my opinion, the property me Register criteria See continu	ets does not meet the National ation sheet.
Signature of commenting or other of	ficial Date
State or Federal agency and bureau 5. National Park Service Certificat	ion
I, hereby certify that this propert	y is:
<pre> entered in the National Registe See continuation sheet. determined eligible for the National Register See continuation sheet. determined not eligible for th National Register removed from the National Regi other (explain):</pre>	e
	Signature of Keeper Date of Action
6. Function or Use	╾╾╾ ┈┎┎┎┎┎┎┎┎┎┎┎┎┎┎╓╓╖┰┇┇┇┇┇╔╓ ┙┙
Historic: <u>Domestic</u> Domestic	Sub: <u>Single Dwelling</u> <u>Secondary Structure</u>
Current : Domestic	Sub: <u>Single Dwelling</u> .

7. Description	
chitectural Class	sification:
Late 19th and 20 C	entury Revivals/Colonial Revival
Other Description:	
	ion <u>Stone/Fieldstone</u> roof <u>Other/Composition Shingles</u> tone/Fieldstone other
Describe present an sheet.	nd historic physical appearance. <u>X</u> See continuation
8. Statement of Sid	
Certifying officia	l has considered the significance of this property in properties: <u>Locally</u> .
Applicable Nationa	l Register Criteria: <u>A.C</u>
Criteria Considera	tions (Exceptions): <u>N/A</u>
reas of Significa.	nce: <u>Architecture</u> <u>Community Planning and Development</u>
Period(s) of Signi:	ficance: <u>1928-1942</u>
Significant Dates:	1928-1942
Significant Person	(5): <u>N/A</u>
Cultural Affiliatio	on: <u>N/A</u>

Name of Concession, Name of Street, or other

State significance of property, and justify criteria, criteria considerations, and areas and periods of significance noted above. <u>X</u> See continuation sheet.

≈≠≈≈≠≈≈≈≈≈≈≈≈≈≈≈≈≈≈≈≈≈≈≈≈≈≈≈≈≈≈≈≈≈≈≈≈
9. Major Bibliographical References
<u>X</u> See continuation sheet.
Previous documentation on file (NPS):
<pre>preliminary determination of individual listing (36 CFR 67) has been requested. previously listed in the National Register previously determined eligible by the National Register designated a National Historic Landmark recorded by Historic American Buildings Survey # recorded by Historic American Engineering Record #</pre>
Primary Location of Additional Data:
_ State historic preservation office _ Other state agency _ Federal agency _ Local government University _ Other Specify Repository:

Acreage of Property: <u>Less than one</u>
UTM References: Zone Easting Northing Zone Easting Northing
A <u>15 568080 3848760</u> B C D D
See continuation sheet.
Verbal Boundary Description: See continuation sheet. Lots 12, 13, 14 and west half of 15; block 106 of the Park Hill Addition to the City of North Little Rock
Boundary Justification: See continuation sheet. This boundary includes the two lots originally parceled for the construction of this resource, plus an additional lot-and-a-half that have been added to the property since the construction of the historic buildings.
II. IVIM HEphten Dj II. IVIM HEphten Dj
Name/Title: Cheryl G. Nichols/consultant/edited by AHPP staff
Organization: <u>History, Inc.</u> Date: <u>3/31/92</u>
Street & Number: 1721 S. Gaines St. Telephone: (501; 375-2686
City or Town: Little Rock State: AR ZIP: 72206

National Register of Historic Places Continuation Sheet

Section number ____ Page __1___

Summary

An unusual fieldstone-veneered example of the Colonial Revival style, the Jeffries House occupies an elevated site originally comprised of two lots. Symmetrical in design, the central two-story section of the house is flanked by one-story wings. The original fieldstone-veneered two-car garage still stands behind the house.

Elaboration

Although its fieldstone veneer is out of the ordinary for the Colonial Revival style, the Jeffries House otherwise displays many typical characteristics of that style: a symmetrical main facade with a center doorway, a side-gabled roof, and multi-paned windows with double-hung sashes. One-story wings on either side of the central two-story section of the house add to the symmetrical balance of the main (south) facade, as do the chimneys that are located at each end of the central section.

The central doorway is another rather unusual feature because it is recessed rather than being sheltered by a portico, as is typical of the Colonial Revival style. A denticulated entablature spans the top of the recessed entry. The original front door and sidelights have been replaced.

Directly above the entry, an iron balcony is another departure from the standard Colonial Revival style. Opening onto the balcony is a pair of windows with triple-hung sashes. A similar triple-hung window is used in the rear (north) facade, where it marks the location of the interior stairway. Otherwise, the windows of the Jeffries House have six-over-six, double-hung sashes, except for those in the east wing. This wing encloses a sunroom, and its windows are multi-paned casements. French doors open from the front of this wing onto a small terrace.

Remnants of the original landscaping remain around the Jeffries house. A fieldstone wall runs perpendicular to the east end of the house; another wall runs between the house's west wing and the original two-car garage. A small decorative concrete pool remains in the yard directly behind the house.

The gable-roofed garage has the same fieldstone veneer as the main house. It was designed to house automobiles only; the maid's quarters were located in the west wing of the main house.

The highlight of the interior of the Jeffries House is the entry hall, where a stairway with

.

United States Department of the Interior National Park Service

National Register of Historic Places Continuation Sheet

Section number _7 Page _2

.

Colonial detailing curves gracefully to the second floor.

National Register of Historic Places Continuation Sheet

Section number <u>8</u> Page <u>1</u>

Summary Criteria A and C, local significance

Built speculatively by the Justin Matthews Company in 1931, the Jeffries House was the last of sixteen residences completed in "Edgemont in Park Hill" before the Depression brought construction to a halt. As such, it represents the end of developer Justin Matthew's first attempt at catering to affluent homebuyers. Architecturally, the Jeffries House is significant as an unusual fieldstone-veneered example of the Colonial Revival style.

Elaboration

The Jeffries House was purchased for \$10,000 late in 1931 by T. Wade Jeffries, a salesman, and his wife, Lois Crafton Jeffries. Unfortunately, as the Depression dragged on, Mr. and Mrs. Jeffries increasingly were unable to make their mortgage payments; they finally lost the house about 1937.

In a pattern that was common for the houses in Edgemont, the Jeffries House was not sold again until the close of World War II. In the meantime, it was occupied by a renter. About 1944, the house was purchased by Dr. and Mrs. Aura C. Clark, and it remained Mrs. Clark's residence for the next forty years.

As the last of the Edgemont houses to be constructed, the Jeffries House holds a special place in the history of the area's development. As a work of architecture, the house is of note mainly because of its fieldstone veneer, which is unique among the Edgemont houses and unusual for a house obviously intended to be Colonial Revival in style.


National Register of Historic Places Continuation Sheet

Section number __9 Page __1


Bibliography

Little Rock-North Little Rock city directories for the year 1928 through 1987.

Pulaski County Deed Records: Book 215, p. 174; Book 245, p. 437; Book 221, p. 31.




Jeffries House, 415 Skyline Dr. ru (64) North liftle Rock, AR Cheryl Nichels Februany 14, 1991 View looking wortherst at main Facade



Jeffries Howen, 415 Skyline Dr. (PU COSH) North Little Rock, AR Cheryl Nichols Februny 14, 1991 View looking hor thwest NEGATIVE ON FILE AT ARIPS



Jeffrics House, 415 Skyline Br. (1) 000) North Little Rock, AR Chenyl Nichols Chenyl Nichols February 14, 1991 View looking southwest at rear facade



Jeffries House, 415 Skyline Dr. (PU 0054) North Little Rock, AR Chery Nichols February 14, 1991 View northeast into antry hall NEGATIVE ON FILE AT ALPO



Jeffries House, 415 Skyline Dr. North Little Rock, AR Churyl Nichols Fels, 14, 1991 Garage, looking Northeast McKning Northeast (~ ~ ~)