NR 1-21-88

United States Department of the Interior National Park Service

National Register of Historic Places Inventory—Nomination Form

received date entered

See instructions in How to Complete National Register Forms
Type all entries—complete applicable sections

Type all entries	s—complete applica	able se	ctions					
1. Nam	1e							
historic Alti	man House							
and or common	Altman-Sellers	House	9					/
2. Loca							/	
						N		
street & number	1202 Perry Str	eet				17	/A not for pub	lication
city, town He	elena	7.3		ricinity of				
state Ar	kansas	code	05	county	Phillips	ر استوانستو الرائد المان ال	code	107
3. Clas	sification							
Category district building(s) structure site object	Ownership public _X_ private both Public Acquisitio in process being consider		Accessil	cupied in progress	Presentagriccomieducentergoveindusmilita	culture mercial ational rtainment rnment strial	museur park X private religiou scientif transpo	reside nce is ic
4. Owr	er of Pro	per	ty					
name Mr. &	Mar Laurence D	oul So	llong III					
	Mrs. Lawrence P		ners, m					
street & number		eet	· · - ·					
city, town	Helena,			/icinity of		state	Arkansas	
5. LOC	ation of L	ega	Des	cripti	on	-		
courthouse, regi	istry of deeds, etc.	Phillips	s County	Courthous	e			
street & number		Cherry	Street					
city, town		Helena	1			state	Arkansas	
6. Rep	resentation	on i	n Exi	sting	Survey	/S		
4144a 37/4				has this are	perty been de	termined all	igible?	
title N/A				nas mis pro	<u>, , ,</u>		· · · · · · · · · · · · · · · · · · ·	
date					feder	al stat	e county	loca
depository for s	urvey records							
city, town						state		

7. Description

Condition X excellent good tair	deteriorated ruins unexposed	Check one unaltered altered	Check one X. original site moved date	N/A
---------------------------------	------------------------------------	-----------------------------	---------------------------------------	-----

Describe the present and original (if known) physical appearance

SUMMARY

The Altman House, located in Helena, Phillips County, was built in 1914. A one-and-one-half-story single family dwelling, it is an excellent example of a prominent upper-middle class house constructed in the early twentieth century. It is a unique design, not because it follows one of the latest styles of the period, but rather because it borrows from several of the "high-fashion" styles of the era, as its eclectic appearance reveals. The two most prominent influences are the Arts and Crafts movement and the Classical Revival.

ELABORATION

The Altman House is a one-and-one-half-story structure with wide projecting eaves and an irregular plan. It is situated on a terrace on Crowley's Ridge which naturally allows for several flights of impressive steps to descend the steeply terraced lawn in connecting the front entrance to the street below. Approaching the house, the most prominent feature of the facade is the recessed entry, which is surrounded by a segmental pediment and Ionic columns. The door has a full glass panel with diamond panes and is flanked by single-pane bevelled glass sidelights and, more unusually, has an elliptical arch transom of solid bevelled glass that is 119 inches long. Another prominent feature of the facade are the three dormers which break up the roofline. Adding to the emphasis on the entrance is the large gable dormer with triangular pediment that is located directly above the doorway. To either side are smaller lunette dormers.

To either side of the entrance there are rectangular bays that each contain two pairs of casement windows, which have diamond-shaped leaded glass panes and are topped by leaded glass transoms. The combination of leaded glass casement windows with transoms is used throughout the house.

Although the main block of the house is symmetrical, to the east or right side is a projecting sunporch wing. At each corner of the projection there are engaged ionic columns. The sunporch has a set of French doors on the front facade that access the wide tiled front terrace, which provides a transition between interior and exterior. At one time surrounded by a classical balustrade, the terrace reveals an Italian Villa influence in the design.


At the rear of the house there is an attached carport that is supported by three arches and is covered with stucco. The arch motif is echoed in the lattice-work that covers the windows of the solarium which look out onto the carport. The solarium was originally a screened porch.

On the interior of the Altman House, several styles are mixed, similar to the exterior. The plan is very open, with the public spaces flowing into one another. The open feeling is created through the use of colonnades (in which Ionic columns support arched beams) to create doorways between rooms. Upon entering the front door, there is a large hall or foyer. It is separated from the livingroom and diningroom by the aforementioned colonnades. All three rooms are distinguished by raised-panel wainscoting and exposed ceiling beams.

The livingroom is directly in line with the front door. It is separated from the hall by the colonnade and by being raised up one step. The columns are standing on built-in leaded-glass bookcases, which are reminiscent of the Arts and Crafts period. This period is also reflected

United States Department of the Interior National Park Service

National Register of Historic Places Inventory—Nomination Form



Continuation sheet

Item number

Page 9

in the built-in settles that are located in the fireplace alcove. The fireplace is faced with large tiles. One of the more interesting features of the house is located in the livingroom above the fireplace. This is the plaster fresco of several women with the inscription across the bottom that reads "Home is Where the Heart is", which gives the interior an Italian flavor.

Another unique feature of the livingroom is the elliptical bay that projects into the solarium. Like the other windows of the house, the windows of the bay have diamond panes. In the center of the bay are French doors with a pair of casement windows to each side, all of which are topped by transoms. The individual panes of glass are curved to create the larger curve. The solarium is separated by the glass bay as well as being one step down on a lower level. The rear exterior wall of the solarium is the glassed-in arches with lattice described earlier. The room also has a shed skylight that is original to the house.

The diningroom is to the right off the hall. Built-in leaded-glass china cabinets serve as the bases for the colonnade. Another built-in feature is the windowseat below the front windows. French doors with diamond panes open onto the sunporch.

The bedrooms are all on the west side of the house and have had no structural changes. The bathroom also has its original fixtures, including a pedestal sink and tiles on the floors and walls. The upstairs rooms were originally servants quarters, as is evidenced by the traditionally narrow service stairway that is located in the small hallway between the front hall and the kitchen. The service stair is the only way to reach the second floor.

8. Significance

1700–1799 1800–1899	Areas of Significance—C archeology-prehistoric agricultureX architecture art commerce communications		law literature military music	re religion science sculpture social/ humanitarian theater transportation other (specify
Specific dates	1914	Builder/Architect p	Estelle Altman	

Statement of Significance (in one paragraph)

SUMMARY

The Altman House is a unique interpretation of early twentieth-century architectural styles. It is significant as a blend of the Classical Revival and the Arts and Crafts movement, with the result producing a structure of very successful eclectic design.

ELABORATION

The Altman House was constructed in Helena (population 9,000) in 1914 for Gustave Altman, a prominent member of what was then a large Jewish community in the city. Reportedly the unique design of the house can be attributed to Altman's wife, Estelle, who served as her own "architect."

The city of Helena has more than the average number of historic resources, including two residential historic districts (Beech Street, NR 3/30/87, and Perry Street NR 11/26/86). However, while many of the contributing structures in these districts are of either Colonial Revival or Craftsman styles, with some earlier examples of Queen Anne, no other residence in the city exhibits the unique combination of styles found in the Altman House.

Classical features are evident in the basic symmetry of the facade, including Ionic columns supporting segmental pediment over the entrance and gable dormer flanked by lunette dormers piercing the hipped roof. However, the Arts and Crafts influence of wide eaves and multipaned diamond-light windows is unmistakable. Hints of the Italian Villa style are even present in the tiled front terrace and the arcade treatment of the carport at the rear.

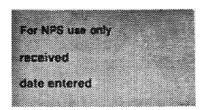
The blend of styles continues to the impressive interior of the house, which is virtually intact. Classical colonnades separate open spaces, while wainscoting and heavy exposed beams again denote Arts and Crafts influence. Particularly distinctive features include an elliptical bay with leaded glass diamond pane windows and a fresco, original to the house, above the main fireplace.

The Altman House is being nominated under Criterion C as an unusual example of early twentieth century architecture which successfully blends popular styles of the time.

9. N	lajor B	ibliog	aphica	i Referenc	es
Altman Helena	Family Let	ters. ories: 1900,	1906, 1909,	Company, Helena. 1917 de Mann, Ge	orge. "Helena: The Ridge, the
10.	Geogr	aph ica	I Data		
Acreage of Quadrang	gle name <u>Hel</u>	ena, Ark	than 1 acre		Quadrangle scale 1:24000
A 1,5 Zone	7 2 0 5 4 Easting	410 3 18 2 Northin	3 110	B Zone Ea	esting Northing
C E G		1 1 1 1 1 1 1 1 1 1		D	
Verbal b	oundary des	cription and	justification		
west of	of the inte e proceed w	rsection of est 66 feet	f Perry Stre t, thence pr	et and First Street	ansas, begin at a point 554 fe et. Thence proceed north 206 eet to Perry Street, and thence ty boundaries
state N//	4		code	county	code
state			code	county	code
11.	Form F	Prepar	ed By		
name/title	Annetta	Beauchamp	, edited by A	AHPP staff	
organizati	ion N/A			date	May 1987
street & n	umber 804	Columbia S	treet	telepi	hone 338-3607
city or tov	vn Hele	ena		state	Arkansas
Manager of the last of the las			c Pres	ervation Of	fficer Certification
The evalu	ated significan	ice of this prop	erty within the	state is:	
	natio	nai	state	X local	
As the de	eby nominate t	this property fo	or inclusion in t	or the National Historic he National Register and he National Park Servic	Preservation Act of 1966 (Public Law 69 I certify that it has been evaluated •
according	•		1.	lein M. Hal	
State Hist	oric Preservati	ion Officer sig	nature Will	eservation Officer	data lai 14 AM
State Hist title Bill For N	toric Preservati 1 Hall, Act	ion Officer sign	Historic Pre	eservation Officer	data 14 . 4 . 4 . 4 . 4 . 4 . 4 . 4 . 4 . 4
State Hist title Bill For N	toric Preservati 1 Hall, Act	ion Officer sign	Historic Pre	lin M. Hal	data 14 . 4 . 4 . 4 . 4 . 4 . 4 . 4 . 4 . 4
State Hist title Bill For Nf	toric Preservati 1 Hall, Act	ion Officer sign	Historic Pre	eservation Officer	date 12.18.87
State Hist little Bill For No	1 Hall, Act use only reby certify the	ion Officer sign	Historic Pre	eservation Officer	date 12.18.87

United States Department of the Interior National Park Service

National Register of Historic Places Inventory—Nomination Form



Continuation sheet


Item number


10


Page 2

VERBAL BOUNDARY DESCRIPTION CONT.

proceed east 66 feet along the Perry Street right-of-way to the point of origin.










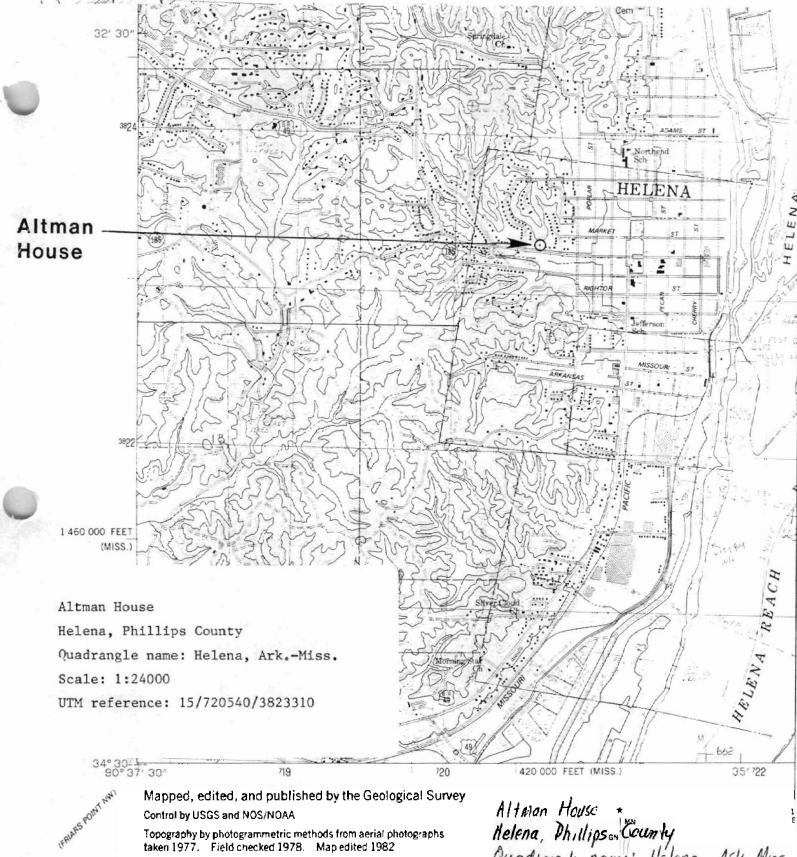












taken 1977. Field checked 1978. Map edited 1982

Projection: Mississippi coordinate system, west zone

(transverse Mercator)

10,000-foot grid ticks based on Mississippi coordinate system, west zone and Arkansas coordinate system, south zone 1000-meter Universal Transverse Mercator grid, zone 15 1927 North American Datum

To place on the predicted North American Datum 1983 move the projection lines 8 meters south and 9 meters east as shown by dashed corner ticks

There may be private inholdings within the boundaries of the National or State reservations shown on this map

Helena, Phillips on County Quadrangle name: 344 Helena, Ark-Miss. Scale: 1:24000 UTM: 15/729540/3823310

UTM GRID AND 1982 MAGNETIC NORTH DECLINATION AT CENTER OF SHEET