National Register of Historic Places Registration Form

This form is for use in nominating or requesting determinations for individual properties and districts. See instructions in National Register Bulletin, *How to Complete the National Register of Historic Places Registration Form.* If any item does not apply to the property being documented, enter "N/A" for "not applicable." For functions, architectural classification, materials, and areas of significance, enter only categories and subcategories from the instructions.

1. Name of Property	Januar
Historic name: Wilson Community H Other names/site number: Wilson Cooperative Cl	
Name of related multiple property listing:	du Building witson club House
N/A	
(Enter "N/A" if property is not part of a multiple	property listing
2. Location Street & number: 10 Lake Drive City or town: Wilson State: AR County: Miss Not For Publication: Vicinity:	sissippi
3. State/Federal Agency Certification	7
As the designated authority under the National H	istoric Preservation Act, as amended,
I hereby certify that this X nomination re the documentation standards for registering proper Places and meets the procedural and professional	erties in the National Register of Historic
In my opinion, the property X meets do recommend that this property be considered significance:	
nationalstatewideX Applicable National Register Criteria:	local
$\underline{X}A$ \underline{B} $\underline{X}C$ \underline{D}	
Staget Hungt	3-19-15
Signature of certifying official/Title:	Date
Arkansas Historic Preservation Program	
State or Federal agency/bureau or Tribal	Government
In my opinion, the property meets de	oes not meet the National Register criteria.
Signature of commenting official:	Date
Title:	State or Federal agency/bureau

Wilson Community House Mississippi County, AR County and State Name of Property 4. National Park Service Certification I hereby certify that this property is: __ entered in the National Register determined eligible for the National Register ___ determined not eligible for the National Register ___ removed from the National Register ___ other (explain:) _____ Signature of the Keeper Date of Action 5. Classification Ownership of Property (Check as many boxes as apply.) Private: Public - Local Public - State Public - Federal Category of Property (Check only **one** box.) Building(s) District Site Structure Object

National Park Service / National Register of Historic Places Registration Form NPS Form 10-900 OMB No. 1024-0018

NPS Form 10-900 Mississippi County, AR Wilson Community House Name of Property County and State Number of Resources within Property (Do not include previously listed resources in the count) Contributing Noncontributing ____1 0 buildings sites structures objects 0 Total Number of contributing resources previously listed in the National Register _____0 6. Function or Use **Historic Functions** (Enter categories from instructions.) EDUCATION/School_ RELIGION/Church SOCIAL/Clubhouse, Civic **Current Functions** (Enter categories from instructions.) SOCIAL/Clubhouse, Civic

OMB No. 1024-0018

United States Department of the Interior

National Park Service / National Register of Historic Places Registration Form

Materials: (enter categories from instructions.)

Wilson Community House Name of Property	Mississippi County, A County and State
7. Description	
Architectural Classification	
(Enter categories from instructions.) LATE 19 th & EARLY 20 th CENTURY REVIVAL/Colonial Revival	
LATE 19 ⁴¹ & EARLY 20 ⁴¹ CENTURY REVIVAL/Colonial Revival	
· ·	

Narrative Description

(Describe the historic and current physical appearance and condition of the property. Describe contributing and noncontributing resources if applicable. Begin with a summary paragraph that briefly describes the general characteristics of the property, such as its location, type, style, method of construction, setting, size, and significant features. Indicate whether the property has historic integrity.)

Principal exterior materials of the property: WOOD/Weatherboard; BRICK;

Summary Paragraph

Built in 1906, the Wilson Community House is located at 10 Lake Drive, immediately north of the public square. It was designed in the Colonial Revival style and its façade features a hippedroof portico with square, paired Doric-motif columns. Of frame construction, the one-story building retains much of its original fabric, including weatherboard siding and four-over-four wood-sash windows. On the interior, the building features its original floor plan along with original doors, wainscoting, and light fixtures. The interior also retains original wall, ceiling and floor finishes. It is furnished with original bookshelves, a desk which was once owned by President Woodrow Wilson, and a Steinway piano purchased for the building in 1923. The Wilson Community House possesses a high degree of integrity, retaining most of its original architectural fabric and remains in use under its historic function.

Wilson Community House
Name of Property

Mississippi County, AR
County and State

Narrative Description

Built in 1906, the Wilson Community House is located at the corner of Lake Drive and Adams Street in the city of Wilson, Arkansas. It faces Lake Drive to the northeast. The one-story frame building was constructed in the Colonial Revival style and has an exterior of original weatherboarding siding and original four-over-four wood-sash windows. The building has a hip roof of asphalt shingles. Its original brick and stone pier foundation is covered with a metal skirt. The floor plan is rectangular.

On the main (northeast) façade there is a one-bay portico with a hipped roof supported by paired square, wood Doric-motif columns. The entrance was originally designed with wood steps and railing but these were replaced ca. 1980 with brick steps in an elliptical design and with a wrought iron railing. At that same time, metal storm/security doors were installed over the original, five-panel, wood double doors. Above the entrance doors is a gable pediment with brackets. The portico has side walls which contain original four-over-four wood sash windows. Flanking the portico on either side are paired, original four-over-four wood-sash windows. These windows have original wooden shutters that feature a quarter moon cut-out design.

Extending from the southeast elevation of the building is an enclosed side porch, which was originally designed as an open side porch. It was enclosed with siding materials and sliding-track windows ca. 1950. On the main (northeast) façade the porch section has two pairs of six-light sliding track windows. On the southeast elevation there are four bays, from front to the back of the building: the first bay has a pair of six-light sliding track windows; the second bay is infilled with wood panels; the third bay has a pair of six-light sliding track windows; the fourth bay has a secondary entrance with block steps and an original screen door leading into a rear hallway that accesses both the porch and the kitchen on the interior. This side porch has a shed roof of asphalt shingles and exposed rafter tails.

The rear (southwest) elevation has seven original four-over-four wood-sash windows. The northwest elevation has an exterior, sloped-shoulder chimney of running-bond brick. Approximately five feet from the ground, the chimney has a basket-weave course with a soldier course above and below. The chimney is flanked on each side by a pair of original four-over-four wood-sash windows.

The main entrance opens into an open floor plan with compartmentalization in its southeast corner. The open space consists of a large sitting area centered on the fireplace on the northwest wall and a smaller sitting along the southeast wall. The flooring material of these areas is continuous, original hardwood. The walls have their original plaster finish above original wainscoting. The floor to ceiling height is just over twenty feet and the ceilings have their original beadboard finish. The large sitting area has added ceiling fans. The fireplace on the north wall is exposed brick with an arched hearth opening. Opposite this wall in the sitting area, the interior wall has original wood bookshelves.

Wilson Community House
Name of Property

Mississippi County, AR County and State

In the serving area there is an original metal light fixture hung from the ceiling. The original windows and doors to the now-enclosed porch are intact and visible. Leading to the porch are fifteen-light, wood double-doors. The porch, enclosed ca. 1950, has an added acoustical tile ceiling and florescent light fixtures. The porch retains its original wood floor. At the rear of the porch is a narrow passage between a rear corner entrance and the kitchen.

The Wilson Community House's kitchen is located to the center-rear of the building. It is accessed from the front serving area. The kitchen has an original wood and metal flue and original beadboard walls and ceiling. The kitchen has a floor surface of added resilient sheet flooring and replacement cabinets, added in 1960. A narrow stairwell runs up the interior wall between the kitchen and the serving area. These stairs access a small landing that overlooks the kitchen and has two small rooms that were fitted into the high ceilings. These rooms have original six-panel wood doors. They are currently used for storage. The building has a bathroom in its central portion, next to the kitchen. This half-bath retains original hardwood flooring and beadboard walls and ceiling. The bathroom fixtures are ca. 2000 replacements.

The building is sited on a rectangular lot and has landscaping consisting of several hardwood trees, crepe myrtles and boxwood hedges along the front of the building. There are no outbuildings associated with the building.

Wilson Community House

Name of Prop	Cour	nty and State
8. St	ment of Significance	
	e National Register Criteria in one or more boxes for the criteria qualifying the property for Natio	nal Register
X	Property is associated with events that have made a significant contribroad patterns of our history.	ribution to the
	Property is associated with the lives of persons significant in our pas	st.
X	Property embodies the distinctive characteristics of a type, period, or construction or represents the work of a master, or possesses high ar or represents a significant and distinguishable entity whose compone individual distinction.	tistic values,
	Property has yielded, or is likely to yield, information important in phistory.	orehistory or
	Considerations in all the boxes that apply.)	
	Owned by a religious institution or used for religious purposes	
	Removed from its original location	
	A birthplace or grave	
	. A cemetery	
	A reconstructed building, object, or structure	
	A commemorative property	
	. Less than 50 years old or achieving significance within the past 50 y	ears

Mississippi County, AR

Wilson Community House

me of Property	
Areas of Significance (Enter categories from ARCHITECTURE COMMUNITY DEVE	instructions.) _ LOPMENT & PLANNING -
	- - -
Period of Significance	
Significant Dates 1906	- - -
Significant Person (Complete only if Crite N/A	erion B is marked above.)
Cultural Affiliation N/A	- -
Architect/Builder Unknown	-

Mississippi County, AR
County and State

Wilson Community House
Name of Property

Mississippi County, AR
County and State

Statement of Significance Summary Paragraph (Provide a summary paragraph that includes level of significance, applicable criteria, justification for the period of significance, and any applicable criteria considerations.)

The Wilson Community House is significant on the local level under Criteria A and C. It is a key building in the community development of the town of Wilson, serving first as a schoolhouse and church, then for most of its life as the primary place of social gatherings, civic events, and even business meetings of the Wilson Company. Its Colonial Revival style is expressed in its exterior design with its entrance portico and efficient interior plan. The period of significance for the Wilson Community House is from 1906, the year of its construction, through 1965, the latest date of use that falls within the fifty-year rule for National Register nomination. The Wilson Community House retains a high degree of integrity in location, design, setting, materials, workmanship, association, and feeling. It has long been used as a gathering place in the community and continues to meet that need. A majority of its original fabric remains intact, and its design continues to express the Colonial Revival style. Its location a short distance from the public square remains a quiet setting within walking distance from the historically busy commercial/public center. The building's association with the town of Wilson remains strong as a gathering place of a closely-knit community active in civic events.

Narrative Statement of Significance (Provide at least one paragraph for each area of significance.)

Wilson was founded as a company town by agricultural entrepreneur Robert Edward Lee Wilson (1865-1933). As a teenaged orphan, Wilson inherited 400 acres in Mississippi County, Arkansas, and expanded his holdings into a 40,000+-acre working landscape that included his eponymous company town. Harvesting timber, buying up tracts of seemingly barren wasteland, and installing drainage ditches and levees, Wilson transformed swampland into productive cotton fields. Forging his own New South business model, Wilson capitalized on innovative methods and practices in farming and finances and established a family dynasty that spanned over a century. The town of Wilson was praised as a model of Progressivism, with above average amenities for a rural community and numerous civic-minded social clubs. The Wilson Community House was at the center of social and business meetings that defined life at Wilson, the town and company.

Wilson is located in northeastern Arkansas, in Mississippi County which was established in 1833. The first population census for the county occurred in 1840, when there were 1,410 (900 white residents and 510 slaves) living in its borders. Among the pioneers arriving in this decade was Josiah Wilson, accompanied by his wife and two daughters. In 1846, Wilson laid claim to 160 acres of cypress forest. Residents living in the swampy delta contended with mosquito-

² "The Wilson Family," in *The Delta Historical Review*, Spring 1998, 3.

¹ "Mississippi County," at Arkansas Encyclopedia of History and Culture web page accessed January 8, 2015 http://www.encyclopediaofarkansas.net/encyclopedia/entry-detail.aspx?search=1&entryID=791.

Wilson Community House
Name of Property

Mississippi County, AR County and State

transmitted disease, which claimed the life of Josiah Wilson's wife. Yet for many westward settlers, the prospects of fertile land outweighed the threat of disease, and Mississippi County's population increased to 2,368 by 1850. Over the next decade, cotton prices soared, and the delta lands west of the Mississippi River continued to draw new settlers. Wilson expanded his land holdings by 1850 to 900 acres, on which he raised food crops, but no cotton. Over the next decade, Wilson grew his farming operation to 2,300 acres and began growing cotton. During the same period, Wilson also increased his number of slaves from twenty-one to forty. By 1860, the county's population was 3,898, and there were 17,584 acres of land in cultivation.³

With the Civil War, Mississippi County's agriculture declined, as did the wealth of its farmers. During the 1860s, Josiah Wilson moved to Memphis, placing his son-in-law Napoleon Lafont in charge of operations at his Arkansas plantation. Wilson died in 1870 without a will in place, leaving his heirs to divide his assets. His youngest son, Robert Edward Lee Wilson, ultimately inherited 400 acres of timberland.

Known as "Lee" throughout his life, Wilson proved a natural competence for business and assisted his siblings, half-siblings, their spouses and children in business and legal matters. As Wilson's relatives succumbed to poor health and their finances to poor management, he succeeded in resolving legal and business problems on their behalf. Wilson apparently was equally endowed with superior health; as his relatives died from various ailments, he purchased the parcels that ultimately re-consolidated his father's 2,300-acre estate. Additionally, Wilson bought thousands of acres adjacent to his familial tracts. During this period, Wilson married Elizabeth Beall, for whom he built a 3,000-square foot home, and went into business with her father as Wilson and Beall Lumber Company. Beall operated Wilson's sawmill, while Wilson himself built six miles of roads from the river to logging camps, establishing a successful and profitable partnership. Wilson also assumed a patriarchal role among his surviving family members, bringing them and their future spouses into his business and household, in some instances. Workers and family settled a small village, named Wilson, in 1886.

Wilson was equally adept in both farming and in social/business settings. As his sawmill produced 14,000 board feet per day by 1889, he conducted business with lumber dealers and manufacturers in the metropolises for Chicago and St. Louis. In local business, Wilson regularly attended levee board meetings, advocating flood control systems to combat the constant challenges of his flood-prone landscape. Wilson carefully cleared his timber lands for cultivation in cotton. Also, in this period of Northern business influx in the South, Wilson remained dedicated to building his empire, maintaining ownership and management of his business operations while courting, but not selling out to Northern capital.

³ Jeannie Whayne, Delta Empire, 21, 25-7.

⁴ *Ibid.*, 45-47.

⁵ Goodspeed Publishing Company, *Biological and Historical Memoirs of Northeast Arkansas*, (Chicago: Goodspeed Publishing Company, 1889), 509.

⁶ Ibid.

⁷ Whayne, 48.

Wilson Community House

Name of Property

Mississippi County, AR
County and State

As Wilson bought timber lands and cleared them for farming, he planted three crops: half his tillable land was put into cultivation for cotton, his cash crop. The remaining fields were equally divided for the growing of alfalfa and corn, to feed his work mules. After 1880, the productive landscape of eastern Arkansas attracted labor from the Deep South. Wilson hired black and white workers in his sawmill, camps, and fields. During this period Wilson employed 100 workers in his cotton fields and 30 men in his lumber mill. He built tenant houses, advancing costs to workers through his company store. Unlike many company towns of the period, Wilson enjoyed a higher-then-average standard of living. With the exception of railroad employees and the postmaster, all residents enjoyed access to company doctors for just \$1.25 per year.

In 1905, Wilson incorporated his timber and agricultural enterprise as Lee Wilson and Company. During the early 20th century, Wilson adopted progressive-era strategies, including the division of his vast land holdings into smaller plantations efficiently overseen by individual managers who reported to a general manager. The company town of Wilson was neatly arranged with workers' houses surrounding the company's administrative buildings; industrial and agricultural buildings were located across the rail line running parallel to Main Street (US Highway 61). One block to the northwest of the Town's public/commercial district, the Wilson Community Club House was constructed to serve the growing community as a school and church.¹¹

Located at Lake Drive (formerly Union Avenue) and Adams Street, the Wilson Community House was constructed in 1906 in the Colonial Revival style, with a portico with Doric-motif columns and a pediment over the entrance. The building's simple, open floor plan, white plaster walls above wainscoting, and white beadboard ceilings expressed the important principles of simplicity and efficiency of the Colonial Revival style. This style was popular during the early 20th century for both residential and public buildings, such as schools and meeting houses. The style was embraced during this period as a shift away from ostentatious Victorian designs having highly compartmentalized interiors with specialized rooms of use that separated people by gender or age. The open plan of the Wilson Community House allowed for efficient use of the space for large numbers of people, gathered together as a group.

Life in Wilson was known for its strong civic and educational benefits, as well as the support the community benefactor, Lee Wilson. In 1920, he donated the land and paid for much of the cost of construction (\$150,000) of the Wilson K-12 located school south of the town square. The new school created a vacancy in the Wilson Community House building, and the Ladies Cooperative Club, established in 1914, moved into the building. Previously, the Cooperative Club had met in

⁹ Goodspeed, 509.

⁸ R.E.L. Wilson III, Oral Histories, "Founding of Wilson, Arkansas," and "Wilson's Three Crop Formula," accessed October 23, 2014, at http://libinfo.uark.edu/SpecialCollections/ardiglib/leewilson/av.html

¹⁰ University of Arkansas Libraries Special Collections staff, "Life in Wilson, Lee Wilson & Company Archives, accessed October 23, 2014, at http://libinfo.uark.edu/SpecialCollections/ardiglib/leewilson/default.asp

Katherine Cullom, "A History of the Wilson Club House and Cooperative Club," in *The Delta Historical Review*, (Blytheville, AR: Mississippi County Historical and Genealogical Society, Summer 1993), 1.

Wilson Community House Name of Property Mississippi County, AR
County and State

members' homes and later in the Wilson Consolidated School. The founding member of the Ladies Cooperative Club was Mrs. Dora (nee Davies) Merrell ("Aunt Dodie"), a niece of Lee Wilson. Merrell and five other Wilson ladies established the club. 12

The Ladies Cooperative Club began keeping records in 1916 and established club bylaws. These state that the object of the club "shall be education, social, and benevolent." The club's motto was, "We need you, you need us," referring to the symbiotic relationship between the club and the residents of Wilson. The purchase of the building by the Cooperative Club was partially financed through lunch sales of hamburgers out of the Club House kitchen. The debt of \$1,000 was paid off in one year. ¹³

Among the furnishings of the Wilson Community House is a massive walnut desk that was once the property of President Woodrow Wilson. An inventory of the Club House states that the desk was used on a ship that transported U.S. soldiers in World War I. Following the war, the desk was given to Senator Hattie Caraway of Arkansas, who sent it as a gift to Lee Wilson. Too large for the Wilson home, the desk was placed in the Community House, where it remains today. The Cooperative Club realized a goal of purchasing a piano, fitting the Community House with a Steinway baby grand in 1923 that also remains in the building.

The Wilson Community House was a central hub representative of residents' occupations and vocations, from farming to home economics to beautification of the town. Reflecting Wilson's reputations as a model of Progressivism, the Cooperative Club sponsored an exhibit at the Tri-State Fair in Memphis in the early 1930s. The exhibit, the first from Arkansas, was entitled, "A Model Home without Very Much Expenditure" and featured the workmanship of several of the club's husbands, including a solid oak table and chairs, as well as canned goods and hams. During this same period, the Club sponsored a civic beautification project to landscape the grounds of the old Community Gin, later used as the Veterinary Barn. The project won an award of \$100 from *Holland's Magazine* and, matched by Lee Wilson, helped pay for butane gas heating in the Wilson Community House. 15

The Lee Wilson & Company was a profitable operation through the 20th century. His fortune relied not only on cotton, corn, wheat, and alfalfa, but also mercantile establishments, banking, railroads, manufacturing, education, and even the production of electricity. By the time of his death on September 27, 1933, Lee Wilson's estate included over 60,000 acres of farmland, five towns, all their residences, and most of their businesses - all real estate of Lee Wilson & Company. Upon his death, management of the vast company passed to his son, Robert E. Lee Wilson, Jr., and long-time employee James H. Crain. ¹⁶

¹² Cullom, 1-5.

¹³ Ibid.

¹⁴ Ibid., 6-7.

¹⁵Cullom., 5.

¹⁶ Ibid.

Wilson Community House
Name of Property

Mississippi County, AR
County and State

By the end of World War II, the Wilson Company's holdings had burgeoned into a multi-faceted plantation comprising 63,000 acres among five towns. Its 57,000 acres of farmland was known as "the largest single tract of intensively cultivated land in the world," according to a promotional government document about Arkansas. Company fields at that time produced as much as three cotton bales per acre, possible only in the rich alluvial soil of the Delta. Additionally, the Wilson Company produced 600,000 bushels of corn and 30,000 bushels of wheat, as well as 40,000 tons of alfalfa, annually. There were 3,000 acres in soybeans and 500 acres in non-commercial truck crops in 1945. The company soon expanded its truck crop operation to reach distant metropolitan markets.¹⁷

The vast Wilson holdings was home to 10,000 people in the 1940s and included other industries such as lumber mills, a box and crate factory, a meat packing plant, an ice plant, a bank, a flour mill, the largest cotton oil mill in the South, and numerous and varied retail stores. The town of Wilson, the largest of the company's five towns, was home to 4,000 residents. Town children were enrolled in progressive schools offering a standard educational curriculum, vocational subjects and athletics. The town streets were graced with family-planted oak and cottonwood trees, rare sights in the tree-less plains of cotton fields. ¹⁸

In 1959, the town was incorporated, and workers were given the opportunity to purchase their homes outright. ¹⁹ Despite the business success of the Wilson Company, the town of Wilson had been operating at a substantial loss. The Wilson family determined that incorporating the town and selling homes to individual owners would generate tax revenue that the town could access to remain vital. Wilson employees were able to purchase their homes at an average of four thousand dollars. Incorporation of the town immediately resulted in a reversal of annual operational losses.

Lee Wilson's grandson, Robert E.L. Wilson III, continued the diversification principle of the company. He expanded the company into a number of different agri-businesses, including seed and chemicals. Further diversification extended to vegetable crops, which relied on migrant labor due to a lack of farm workers in eastern Arkansas. The company built a strawberry processing plant to supply Breyer Ice Cream in Philadelphia; Wilson sweet potatoes went to Gerber for baby food. When the United States government abruptly ended the labor program the Wilson Company could not maintain its vegetable crop efforts and re-focused on the production of commodities: cotton, rice, and soybeans. Still, the company remained diversified in seed oil production, ranching, and other industries, to off-set cyclical periods of boom and bust in agriculture. Overall, four of six annual crops were profitable, making Lee Wilson & Company one of the most successful agri-businesses in the South.²⁰

²⁰ "Lee Wilson and Company: Yesterday and Today," webpage.

¹⁷ "The Wilson Plantation: Wilson, Arkansas," in *Special Arkansas Bulletin*, July 20, 1945, pages 3-4, available at Lee Wilson and Company Documents,

http://libinfo.uark.edu/SpecialCollections/ardiglib/leewilson/doc/documents.html accessed October 23, 2014.

¹⁹ Eldon Fairley, "The Wilson Family," In *The Delta Historical Review*, (Blytheville, AR: Mississippi County Historical and Genealogical Society, Spring, 1998), 4.

Wilson Community House
Name of Property

Mississippi County, AR
County and State

Wilson's population has steadily declined since 1960, when 1,191 people lived in the community. Mechanization of agriculture, especially the cotton industry, reduced the need for laborers, and former Wilson employees moved elsewhere. By 2010, Wilson had 903 residents. At that time, the Wilson family, heirs to Lee Wilson's dynastic holdings, sold the entirety of their real estate properties, as well as the Town itself. Entrepreneur Gaylon Lawrence, Jr., of Nashville, Tennessee, purchased Wilson for an estimate \$110 million. Lawrence plans to reinvent the town and its surrounds as Delta mecca of arts, culture, and education.²¹

In the mid-20th century, the community of Wilson was praised as a model of Progressivism, with a modern school building, above average amenities for a rural community, and numerous civicminded social clubs. In addition to social and civic gatherings, the Wilson Community House also hosted Wilson Company meetings. Lee Wilson remained a domineering force in all company matters, including the manager meetings held within the Community House.²² Over the years, the Wilson Community House has hosted hundreds of events, such as anniversary and wedding receptions, graduation celebrations and class reunions, dances and parties, lunches and dinners, and regular meetings of the Ladies Cooperative Club. The Club has been involved in the beautification of the Wilson grounds (planting roses along US Highway 61 and supplying Christmas wreaths for the town square), sponsoring the Girl Scouts, awarding scholarships to graduating Wilson High School students, assisting needy families during Christmas, visiting nursing homes, and opening its doors as host to parties, dances, wedding receptions, and other local clubs. The Cooperative Club has regularly held bake sales, lunches, calendar sales, and other fund-raisers that give back to the community. In the early 1990s, the club funded the expansion of the Town Library. The Cooperative Club is the oldest continuous club meeting in Mississippi County, Arkansas. 23 The Club has become synonymous with the Wilson Community House, which embodies the mutually supportive character of the town of Wilson and its residents.

²¹ Kim Severson, "Arkansas Town's New Owner Has Visions of Its Renaissance," *The New York Times*, January 19, 2014, available at <a href="http://www.nytimes.com/2014/01/20/us/arkansas-towns-new-owner-has-visions-of-its-renaissance.html?nl=todaysheadlines&emc=edit th 20140120& r=0

²² Whayne, 169

²³ Cullom, 7-8.

Wilson Community House
Name of Property

Mississippi County, AR
County and State

9. Major Bibliographical References

Bibliography (Cite the books, articles, and other sources used in preparing this form.)

- City Map of Wilson, Arkansas. From the Town Administrative Archives, Wilson, Arkansas, 1954.
- Cullom, Katherine. "A History of the Wilson Club House and Cooperative Club." In *The Delta Historical Review*. Blytheville, AR: Mississippi County Historical and Genealogical Society, Summer 1993.
- Fairley, Eldon. "The Wilson Family." In *The Delta Historical Review*. Blytheville, AR: Mississippi County Historical and Genealogical Society, Spring, 1998.
- Goodspeed Publishing Company. Biological and Historical Memoirs of Northeast Arkansas. Chicago: Goodspeed Publishing Company, 1889.
- Herndon, Dallas Tabor. Centennial History of Arkansas, Volume 3. Chicago/Little Rock: S. J. Clarke Publishing Company, 1922.
- "Mississippi County." At Arkansas Encyclopedia of History and Culture web page accessed January 8, 2015 http://www.encyclopediaofarkansas.net/encyclopedia/entry-detail.aspx?search=1&entryID=791.
- Kim Severson. "Arkansas Town's New Owner Has Visions of Its Renaissance." *The New York Times*, January 19, 2014.
- University of Arkansas Libraries Special Collections staff. "Life in Wilson, Lee Wilson & Company Archives." Accessed October 23, 2014.
- Whayne, Jeannie. Delta Empire: Lee Wilson and the Transformation of Agriculture in the New South. Baton Rouge: Louisiana State University Press, 2011.
- "Wilson, Arkansas." Sanborn Insurance Map Company, Philadelphia, Pennsylvania, 1926, 1939.
- "The Wilson Family." In The Delta Historical Review, Spring 1998.
- "The Wilson Plantation: Wilson, Arkansas." In *Special Arkansas Bulletin*, July 20, 1945.

 Available at Lee Wilson and Company Documents. Accessed October 23, 2014. At http://libinfo.uark.edu/SpecialCollections/ardiglib/leewilson/doc/documents.html.
- Wilson, Robert E. Lee, III. Oral Histories, "Founding of Wilson, Arkansas," and "Wilson's Three Crop Formula." Accessed October 23, 2014, at http://libinfo.uark.edu/SpecialCollections/ardiglib/leewilson/av.html

Ison Community House me of Property	Mississippi County, A County and State
Previous documentation on file (NPS):	
preliminary determination of individual listing (36 CFR 6	(7) has been requested
previously listed in the National Register	
previously determined eligible by the National Register	
designated a National Historic Landmark	
recorded by Historic American Buildings Survey #	
recorded by Historic American Engineering Record #	
recorded by Historic American Landscape Survey #	
Primary location of additional data:	
X State Historic Preservation Office	
Other State agency	
Federal agency	
Local government	
University	
X Other	
Name of repository: University of Arkansas Archives; To	wn of Wilson Public Library;
Town of Wilson, Company Archives.	
Historic Resources Survey Number (if assigned):	
10. Geographical Data	
Acreage of Property 0.46	
Use either the UTM system or latitude/longitude coordinates	
Latitude/Longitude Coordinates (decimal degrees)	
Datum if other than WGS84:	

(enter coordinates to 6 decimal places)

Wilson Community House			Mississippi County, AR
Name of Property 1. Latitude: 35.570432 N	Longitude:	-90.041211 W	County and State
2. Latitude:	Longitude:		
3. Latitude:	Longitude:		
4. Latitude:	Longitude:		
Or UTM References Datum (indicated on USGS) NAD 1927 or	S map): NAD 1983		
14110 1927 01	1415 1703		
1. Zone:	Easting:	Northing:	
2. Zone:	Easting:	Northing:	
3. Zone:	Easting:	Northing:	
4. Zone:	Easting:	Northing:	

Verbal Boundary Description (Describe the boundaries of the property.)

The boundary for the Wilson Community House is the entire 0.46-acre tax parcel on which the building is located, at 10 Lake Drive at the corner of Adams Street. The parcel's ID number is 857-00070-000.

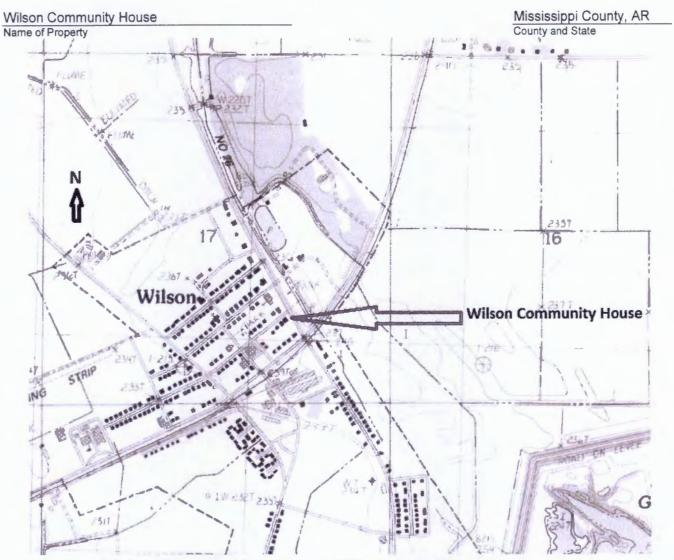
Boundary Justification (Explain why the boundaries were selected.) Historically, this parcel was designated as Lot 8 in Block 2 when the Town of Wilson was platted. The parcel retains that designation in current tax records. The boundary contains the entire parcel historically associated with the Wilson Community House.

Wilson Community House	Mississippi County, AR
Name of Property	County and State
11. Form Prepared By	
name/title: Andra Kowalczyk Martens, edited by Ralph S. Wile	cox, National Register &
Survey Coordinator	
organization: Arkansas Historic Preservation Program	
street & number: 323 Center Street, Suite 1500	
city or town: Little Rock state: AR zi	p code: 72201
e-mail: ralph@arkansasheritage.org	
telephone: (501) 324-9787	
date: February 3, 2015	

Additional Documentation

Submit the following items with the completed form:

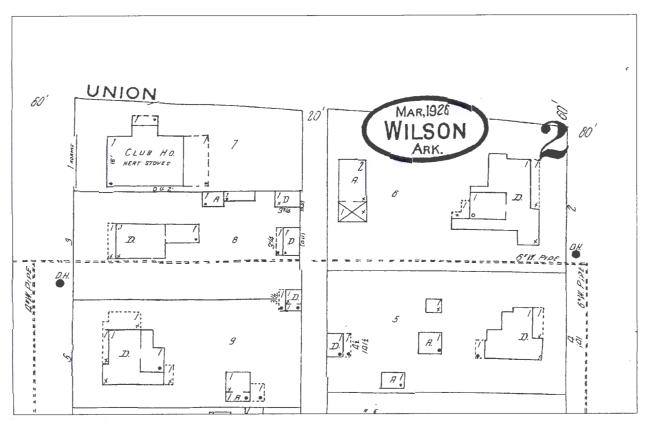
- Maps: A USGS map or equivalent (7.5 or 15 minute series) indicating the property's location.
- **Sketch map** for historic districts and properties having large acreage or numerous resources. Key all photographs to this map.
- Additional items: (Check with the SHPO, TPO, or FPO for any additional items.)



Location of Wilson Community House on 1983 Wilson USGS Quad Map.

Wilson Community House
Name of Property

Mississippi County, AR
County and State

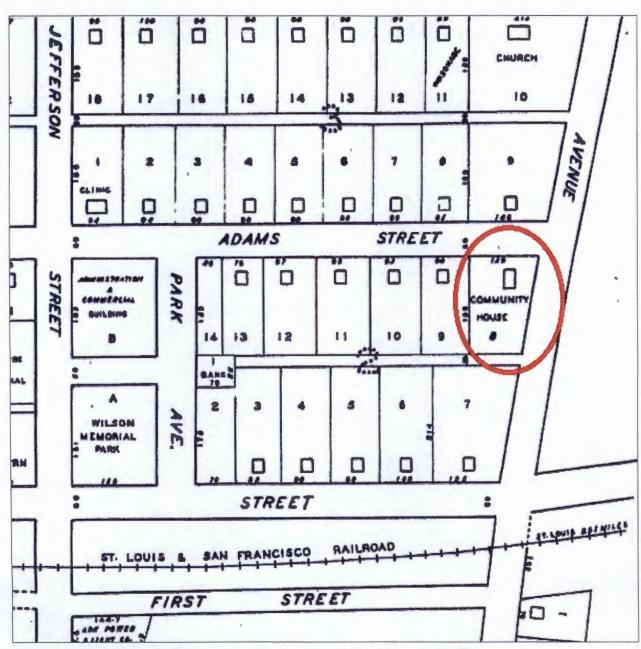


The 1926 Sanborn Insurance Map shows the building listed as "Club House" with an open porch on the east elevation.

Wilson Community House

Name of Property

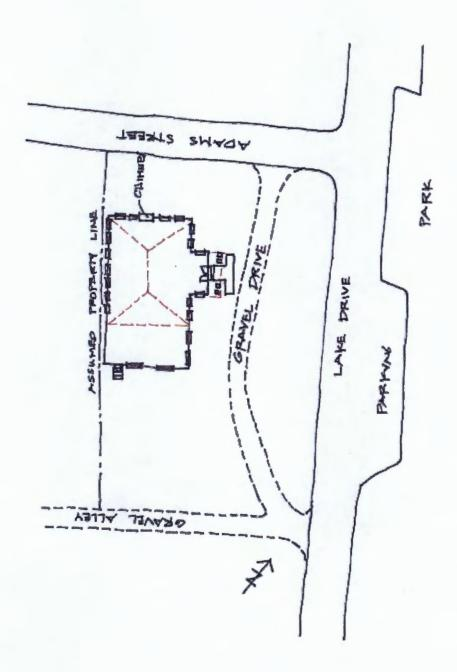
Mississippi County, AR
County and State



Map of Wilson from 1954 showing the location of the Community House.

Wilson Community House Name of Property

Mississippi County, AR County and State



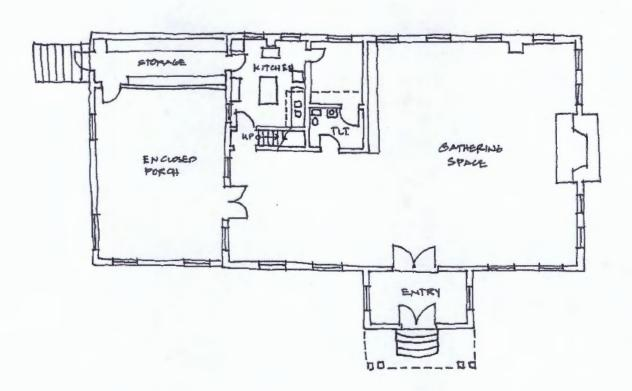
Wilson Community House Site Plan

Sections 9-end page 22

Wilson Community House

Mississippi County, AR County and State

Name of Property



Wilson Community House Floor Plan

Wilson Community House
Name of Property

Mississippi County, AR
County and State

Photographs

Submit clear and descriptive photographs. The size of each image must be 1600x1200 pixels (minimum), 3000x2000 preferred, at 300 ppi (pixels per inch) or larger. Key all photographs to the sketch map. Each photograph must be numbered and that number must correspond to the photograph number on the photo log. For simplicity, the name of the photographer, photo date, etc. may be listed once on the photograph log and doesn't need to be labeled on every photograph.

Photo Log

Name of Property: Wilson Community House

City or Vicinity: Wilson

County: Mississippi State: Arkansas

Photographer: Phil Thomason

Date Photographed: October 18, 2014

Description of Photograph(s) and number, include description of view indicating direction of camera:

- 1 of 11. Northeast elevation.
- 2 of 11. Portico and main entrance on northeast elevation.
- 3 of 11. Side porch of southeast elevation.
- 4 of 11. Southwest and northwest elevations.
- 5 of 11. Northwest elevation.
- 6 of 11. Open plan interior, view of meeting rooms.
- 7 of 11. Main meeting room, view to southwest.
- 8 of 11. Main meeting room, view to northwest.
- 9 of 11. Foyer and serving area, view to east.
- 10 of 11. Enclosed side porch, view to north.
- 11 of 11. Kitchen.

Paperwork | Reduction Act Statement: This information is being collected for applications to the National Register of Historic Places to nominate properties for listing or determine eligibility for listing, to list properties, and to amend existing listings. Response to this request is required to obtain a benefit in accordance with the National Historic Preservation Act, as amended (16 U.S.C.460 et seq.).

Estimated Burden Statement: Public reporting burden for this form is estimated to average 100 hours per response including time for reviewing instructions, gathering and maintaining data, and completing and reviewing the form. Direct comments regarding this burden estimate or any aspect of this form to the Office of Planning and Performance Management. U.S. Dept. of the Interior, 1849 C. Street, NW, Washington, DC.



















