United States Department of the Interior National Park Service

onal Register of Historic Places Registration Form

This form is for use in nominating or requesting determinations for individual properties and districts. See instructions in How to Complete the National Register of Historic Places Registration Form (National Register Bulletin 16A). Complete each item by marking "x" in the appropriate box or by entering the information requested. If an item does not apply to the property being documented, enter "N/A" for "not applicable." For functions, architectural classification, materials, and areas of significance, enter only categories and subcategories from the instructions. Place additional entries and narrative items on continuation sheets (NPS Form 10-900a). Use a typewriter, word processor, or computer, to complete all items.

Historic name Burdette Other names/site number	School Compl	ex Historic Dist	trict				
Juner names/site number							
2. Location							
Street & number 153 Ea	st Park Lane					not for p	ublication
City or town Burdette						v	icinity
state Arkansas	code	AR count	y Mississippi County	code	093	zip code	72321
3. State/Federal Agency (Certification						
signature of certifying offic Arkansas Historic Pr State or Federal agency and	egister criteria. I locally. (Se	recommend that the continuation shee	for in 36 CFR Part 60. In my is property be considered signit for additional comments.)	/OI			
In my opinion, the property [comments.)	meets do	cs not meet the Nat	ional Register criteria. 🔲 Se	e Continuati	on sheet fo	or additional	
		cs not meet the Nat	ional Register criteria.	e Continuation	on sheet fo	or additional	
comments.)	ial/Title	es not meet the Nat		e Continuation	on sheet fo	or additional	
Signature of certifying office	sial/Title	cs not meet the Nat		e Continuation	on sheet fo	or additional	
Signature of certifying office State or Federal agency and 4. National Park Service I hereby certify that the property in the National Register.	Certification s: egister. a sheet	cs not meet the Nat			on sheet fo	or additional	Date of Action
Signature of certifying office State or Federal agency and 4. National Park Service I hereby certify that the property in the National Register. I hational Register. I see continuation determined not eligible for the National Register. I see continuation determined not eligible for National Register.	Certification s: egister. a sheet ne	es not meet the Nat	Date		on sheet fo	or additional	Date of Action
Signature of certifying office State or Federal agency and 4. National Park Service I hereby certify that the property in the National Register of the National Register. See continuation determined eligible for the National Register. See continuation determined not eligible for the National Register.	Certification s: egister. a sheet ne	cs not meet the Nat	Date		on sheet fo	or additional	Date of Action

Burdette School Complex Name of Property			ssippi County, Arkansas and State		
5. Classification					
wnership of Property ck as many boxes as apply)	Category of Property (Check only one box)	Number of Resources (Do not include previously			
☐ private ☑ public-local	□ building(s) □ district	Contributing	Noncontributing		
public-State	site	5	1	buildings	
public-Federal	structure	0	0	sites	
	object	0	0	structure	
		0	0	objects	
		5	1	Total	
Name of related multiple p (Enter "N/A" if property is not par		Number of Contribution the National Regis	ting resources previously ter	listed	
N/A		N/A			
6. Function or Use					
Historic Functions (Enter categories from instructions)	Current Functions (Enter categories from instr	uctions)		
EDUCATION/school		VACANT/NOT IN USE			
-				-	
7. Description					
Architectural Classification (Enter categories from instructions		Materials (Enter categories from instr			
Tudor Revival		foundation CONCI	RETE		
Prairie School		walls BRICK			
Craftsman		ASBESTOS			
Other: Plain/Traditional		STUCCO			
Other: Quonset		roof ASPHALT			
		METAL			

Narrative Description (Describe the historic and current condition of the property on one or more continuation sheets.)

Burdette School Complex Name of Property	Mississippi County, Arkansas County and State
8. Statement of Significance	
^pplicable National Register Criteria	Levels of Significance (local, state, national)
k "x" in one or more boxes for the criteria qualifying the property	State
for National Register listing.)	
A Property is associated with events that have made	
a significant contribution to the broad patterns of	Areas of Significance (Enter categories from instructions)
our history.	ARCHITECTURE
D Down and in a security of market the lives of markets	EDUCATION
B Property is associated with the lives of persons significant in our past.	
significant in our past.	
C Property embodies the distinctive characteristics	
of a type, period, or method of construction or	
represents the work of a master, or possesses	
high artistic values, or represents a significant and	
distinguishable entity whose components lack	Period of Significance
individual distinction.	1922-1951
D Property has yielded, or is likely to yield,	
information important in prehistory or history.	
Criteria Considerations	Significant Dates
(Mark "x" in all the boxes that apply.)	1922, circa 1930, 1939, circa 1948
Property is:	
A owned by a religious institution or used for	
religious purposes.	
D D d C de related la cation	Significant Person (Complete if Criterion B is marked) N/A
B removed from its original location.	IV/A
C. birthplace or grave of a historical figure of outstanding	
importance.	Cultural Affiliation (Complete if Criterion D is marked)
D a cemetery.	N/A
☐ E a reconstructed building, object, or structure.	
F a commemorative property	
	Architect/Builder
G less than 50 years of age or achieved significance	Works Progress Administration Harrison Construction Company- Osceola, AR
within the past 50 years.	Harrison Construction Company Osceola, AK
Narrative Statement of Significance	
(Explain the significance of the property on one or more continuation sheets.)	
9. Major Bibliographical References	
Bibliography	
(Cite the books, articles, and other sources used in preparing this form on one	or more continuation sheets.)
Previous documentation on file (NPS):	Primary location of additional data:
preliminary determination of individual listing (36	State Historic Preservation Office
CFR 67) has been requested	Other State Agency
previously listed in the National Register	Federal Agency
Previously determined eligible by the National	Local Government
Register	University Other
designated a National Historic Landmark recorded by Historic American Buildings Survey	Name of repository:
#	Tunio or repository.
recorded by Historic American Engineering	

Burdette School Complex		Mississippi County, Arkansas			
Name of Property		County and State			
10. Geographical Data					
reage of Property	Approximately 9 acres				
UTM References (Place additional UTM reference	ces on a continuation sheet.)				
	iption property on a continuation sheet.) of the NW 1/4 of Section 29, Township 14	N, Range 11		Easting See continuation sheet	Northing
Boundary Justification The boundary encompass	ses all buildings historically associated with	the school co	omplex.		
11. Form Prepared By					
organization Arkansa street & number 150 city or town Little Ro Additional Documentati Submit the following items with Intinuation Sheets Maps A USGS map (7) A Sketch map for Photographs	ion	arge acreage			2201
Additional items (Check with the SHPO or FPO	for any additional items.)				
Property Owner					
(Complete this item at the requiname	est of SHPO or FPO.)				
street & number				telephone	
city or town		state		zip code	

Paperwork Reduction Act Statement: This information is being collected for applications to the National Register of Historic Places to nominate properties for listing or determine eligibility for listing, to list properties, and to amend existing listing. Response to this request is required to obtain a benefit in accordance with the National Historic Preservation Act, as amended (16 U.S.C. 470 et seq.)

retimated Burden Statement: Public reporting burden for this form is estimated to average 18.1 hours per response including time for reviewing instructions, sering and maintaining data, and completing and reviewing the form. Direct comments regarding this burden estimate or any aspect of this form to the Chief, aministrative Services Division, National Park Service, P. O. Box 37127, Washington, DC 20013-7127; and the Office of Management and Budget, Paperwork Reductions Projects (1024-0018), Washington, DC 20303.

Burdette	School	Complex
Name of P	merty	

United States Department of the Interior

National Park Service

National Register of Historic Places Continuation Sheet

Section number	7	Page	1	
----------------	---	------	---	--

SUMMARY

The Burdette School Historic District consists of approximately 10 acres containing six buildings utilized by Burdette's school community. Covered walkways connect some of the buildings but they are considered to be separate resources. Harrison Construction Company of Blytheville, Arkansas, constructed the first modern school building on the property in 1922. The single-story Prairie style building is sheathed in stucco with a partial basement and covered by a truncated hip roof. The building retains many of its original features on both the interior and the exterior. The architect is unknown but the building plan was selected for the modular interior features that have made it a multi-purpose building. The largest building on the property is a Works Progress Administration (W.P.A.) constructed building designed in the Tudor Revival Style. The onestory red brick building was built in 1939 and also retains many of its original interior and exterior features. The former cafeteria is a Craftsman style building that is sheathed in asbestos that was added pre-1950. Many original windows remain on the cafeteria but have been covered in plywood. The façade of the Quonset style gymnasium is made up of a false front parapet. The parapet disguises the fact that the roof of the structure is not one, but three Quonsets. Only from the rear of the building is this visible. The former agriculture building is a Plain Traditional style building. Like the old cafeteria, the windows are covered, but not infilled and the building has been sheathed in asbestos. The only noncontributing property within the district boundary is the current school cafeteria that was built in 1967. The red brick rectangular shaped building is located near the center of the campus and it, despite its newer construction, blends rather nicely with the rest of the buildings. The district is bounded on the east by South Hickory Lane, the north by East Park Lane, the west by a small area of undeveloped land, and the south by an irrigation ditch.

ELABORATION

1922 School Building (contributing)

The truncated-hipped roof Prairie Style building was constructed in 1922. The northern elevation, or front façade, is fenestrated east to west by four ribbons of two twelve-over-one windows and a small twelve-pane casement window is centrally located above the front door. The fifteen light glass door is flanked on each side with five sidelights. A hipped roof porch extends from above the door and connects to the covered walkway that joins the building with the WPA school building.

The east elevation and west elevation of the building have identical fenestration. Both sides are fenestrated by four sets of two twelve-over-one windows. Metal pilasters extending from the eaves to the ground eparate the building into four different sections on both sides.

Burdette School Complex
Name of Property

United States Department of the Interior National Park Service

National Register of Historic Places Continuation Sheet

C4:	7	D	2	
Section number	/	Page	4	

The south elevation has a small addition constructed in 1934. The addition has a lower roofline than the original portion of the building. With the exception of a twelve-pane casement window, centrally located above the roof of the addition, all fenestration on the elevation is located on the addition where two four-pane casement windows flank the central door.

The interior of the building was remodeled in 1934 with funding from the Civil Works Administration, but except for the covering of the hall walls with wallboard, remains virtually unchanged. Original wood flooring, doors and radiators are still found throughout the schools interior. The building has served as classrooms, a vicarage, and as the superintendent's residence. The building was most recently used as a preschool facility.

WPA Building (contributing)

The Works Progress Administration constructed this English Revival Style, red brick, one-story building in 1939. The building displays a large rectangular-shaped wing that makes up the front of the school with a smaller rectangular-shaped wing that makes up the rear of the building. The auditorium that intersects both wings in middle connects the building with an intersecting gable roof. The building faces north toward East Park Lane and is covered by a gable-on-hip roof. The dominating features of the building are the two arched entryways that are covered by steeply pitched intersecting gable roofs.

The north/front façade is fenestrated from left to right by four ribbons of three, nine-over-nine windows. A pair of twelve-light doors beneath a twelve-light transom is recessed beneath an arched entryway to a steeply pitched gable overhang. The building's two main entryways are separated from left to right by a single nine-over-nine window followed by three ribbons of three of the same type of window and followed by a single window. The northwest entrance is identical to the northeast entrance. Continuing left to right to the end of the front façade are three ribbons of three nine-over-nine windows.

The west elevation of the wing is fenestrated by a pair of wood doors, each displaying six panes that are located under a shed roof covered porch. Two pair of two nine-over-nine windows follow the door. The east elevation of the wing is only fenestrated by a pair of doors identical to those found on the west elevation.

The south elevation of the main wing is divided into two sections by the school auditorium that joins the front wing of the building to the rear wing. The southwest section of the main wing is fenestrated with six pair of nine-over-nine windows. An individual nine-over-nine window is the last fenestration on this section of the building. The southeast section of the wing is fenestrated by four ribbons of three nine-over-nine windows. It is also fenestrated by a pair of the windows on the extreme southeast side.

The section that joins the buildings two wings serves as the school auditorium. Both sides are fenestrated equally with two ribbons of three nine-over-nine windows and a single door in each southernmost corner.

Burdette School	Complex
Name of Property	

United States Department of the Interior National Park Service

National Register of Historic Places Continuation Sheet

Section number 7 Page 3

The smaller rear wing of the building is void of fenestration on its north facing elevation. A shed roof awning porch covers a fifteen-light door on both the east and west elevations of the wing. The south elevation is fenestrated by four ribbons of three nine-over-nine windows. Two of the ribbons are located on each side of a small room that projects from the center of the elevation and houses the building's furnace system.

The interior of the building remains nearly entirely original. Beautiful wood floors, trim, and doors remain and original desks can still be found in some of the classrooms. The library portion of the building has suffered very few alterations and still retains all original built in bookshelves. The school auditorium is pristine.

Old Cafeteria (contributing)

The old cafeteria is located at the southeast corner of the campus and was constructed circa 1930. The craftsman style building still contains many of its original windows, although they have been covered with plywood. The building is sheathed in asbestos that was applied in the mid-1940s. The building is topped with a hip roof that has five louvered dormer vents. The buildings main entrance is located on the north elevation. Access is gained through a pair of five paneled wood doors that are sheltered by a gable roof awning overhang. A second pair of fifteen-light doors is located along the west elevation. There is also a single door located along the east elevation of the building. Although some of the windows are infilled, many are just covered with wood and remain intact. Therefore, the building is considered a contributing resource because of its historic significance to the school complex.

Gymnasium (contributing)

The Gymnasium was constructed in the late 1940s in the Quonset style. The façade of the Quonset gymnasium is made up of a false front parapet. The parapet disguises the fact that the roof of the structure is not one, but three Quonsets. Only from the rear of the building is this visible. The building is covered with a corrugated metal roof and is situated behind the W.P.A. Building.

The entryway extends out from the center of the façade. A nine-pane stationery window is located directly east of the metal double doors. A twelve-pane stationery window is located directly west of the entrance. Nine dormers with four-over-two windows are located along the roof of the building on both the east and west elevations. The south elevation is fenestrated by five four-over-two double hung windows. There are also two sets of double doors located on the elevation.

The most outstanding features of this building are located in the interior. The strange looking metal exterior sharply contrasts with the beautiful wood interior. The fine woodwork rises with the curvature of the roof and makes up the gym ceiling. Original wood floors, ceiling, walls, and built-in spectator bleachers are beautifully maintained.

Burdette	School Complex
Name of P	roperty

United States Department of the Interior

National Park Service

National Register of Historic Places Continuation Sheet

Section number	7	Page	4	

Agriculture Building (contributing)

It is fitting that a school, located in an area of the state where the economy revolves around agriculture, would have a building solely used to teach agricultural skills. The Plain-Traditional building faces north toward the W.P.A. building. The off-center entrance is covered with a gable roof porch supported by wood post. The building was covered in asbestos plate siding at the same time as the cafeteria in the mid-1940s. Large wood utility doors remain on the south elevation of the building. Plywood has been placed over all window openings, but all windows remain underneath the temporary covering. Since the application of plywood is not permanent and wall material was added over fifty years ago the building is considered a contributing resource.

New Cafeteria (non-contributing)

The only non-contributing building on the property is the school cafeteria. The cafeteria was built in 1967 to replace the old cafeteria that is still located on the property. The red brick gable roof building blends nicely with the remainder of the school, considering its modern construction. The north elevation is comprised of a section of the building that projects outward from the main portion of the building. The elevation is fenestrated by five twenty-five pane stationary windows. Along both the east and west sides of the projection the building is fenestrated with a pair of double glass doors that provide students access to the cafeteria. The east and west elevations of the main body of the building are each fenestrated with three pair of two-over-two windows. There is also a door located near the rear on both elevations. The only fenestration on the south elevation of the building is a door located on the southwest corner.

Integrity

The Burdette School Complex maintains a high degree of integrity. All buildings that have been built on the site remain making this the most intact school complex known to exist in all of eastern Arkansas. The location and setting of the school is almost exactly how it would have appeared when he school was constructed with a small residential area north of the school and acres of farmland on the other three sides. The beautiful design of the two main school buildings, both interior and exterior exemplify the workmanship and materials used in construction during the time period. The intact cafeteria, gym, and agriculture building have had some minor alterations, however the vast majority of the changes are temporary and do little to detract from the buildings. More importantly the functions that the buildings served contribute to the historic feeling of the school complex.



National Register of Historic Places Continuation Sheet

Section number	8	Page	1	

SUMMARY

The Burdette School Complex contains five contributing buildings and one non-contributing building all sited on 9 acres of land in Burdette, Arkansas. The Blytheville School District now owns the buildings, but the school complex was closed at the end of the 2001 school year. The 1922 Prairie style building and 1939 Works Progress Administration Building are wonderful examples of historic school buildings. Minor alterations have occurred to the circa-1930 cafeteria and agriculture building and the circa-1948 gym, however they are only temporary and the buildings contribute to the overall appearance of the school complex. The complex reflects the development of the community and the importance placed on educational and cultural activities by its residents. The fact that none of the complex's buildings have been removed makes the school very unique, especially in the Delta area that makes up eastern Arkansas. The Burdette School Complex is being nominated to the National Register of Historic Places under Criterion C for its varied styles of architecture, and under Criterion A for the educational role it has played in the town of burdette. It is being nominated with state significance as the most extant historic school complex known to exist in the Delta Region of Arkansas.

ELABORATION

In the early part of the twentieth century rural communities in Mississippi County were relatively isolated because of poor transportation. Roads were unpaved and mostly unimproved. Automobiles were rare and most travel was by mule-drawn wagon. It was in this environment that Burdette was founded. It was originally a company town owned by the Three States Lumber Company. The town was incorporated in 1905 when the company opened a mill there. When workers began moving into the town with their families the growing need for a school was felt throughout the community.

While local churches attended to spiritual needs, the school often administered to the more practical aspects of daily living in small communities. In addition to performing its educational mission, the school served as a community meeting place, a recreational/cultural center, the polling place, refuge in times of flood, and as an outpost for public health services. Students were vaccinated and inoculated against typhoid fever and other illnesses in the school nurse's office. Nutrition was poor and diseases caused by lack of vitamins and minerals and unsanitary living conditions were common. The local school provided advice on better eating habits and hygiene to improve the health of the students.

The first school in Burdette was in a building owned by the Three States Lumber Company, but the date of brigin is not known. This building stood on the northwest corner of the intersection of what is now Arkansas Highway 148 and North Hickory Lane. It burned and was replaced by another Three States owned building located on North Hickory Lane about one mile northeast of the first location. The third school was on the corner of South Hickory Lane and East Park Lane, directly across from the present campus. There was also



National Register of Historic Places Continuation Sheet

Section number	8	Page	2	

an early school for black children but its location is unknown. When a new school building was completed in 1922 the old school became the black school.

In 1917 voters in the town of over 900 residents authorized a twelve-mill school tax and the Burdette Special School District # 35 was formed. In 1918 the beginning of school was delayed by the world wide influenza epidemic. Around this same time period C.W. Ramey, the first school board president, was sent to Indiana by Three States Lumber Company to investigate a new type of school building with modular interior walls. The plans he returned with were accepted and the new school building was ready for the 1922 school year. By that time there were three teachers and a principal at Burdette's white school and two teachers and a principal at the black school. At nearby Florenden Plantation, home of former Governor Lowden of Illinois, there was another teacher. These three schools made up the Burdette School District. By 1929 the district consisted of seven schools: Burdette, Florenden, and five others spaced between Burdette and Blytheville.

In 1922 the timber and lumber operations were complete and most of the town's buildings were moved to other locations. Before that time Three States had developed a farming operation on its cleared land and had begun to sell the newly cleared land for agricultural purposes. James Feagin Tompkins, who had been the farm manager for Three States, formed Burdette Plantation Incorporated in order to purchase a large block of land. The town continued on a reduced scale, but was still essentially a company town, this time supporting the plantation operation. Burdette Plantation continued to support the school. James Tompkins became a Board member in 1918 and served on the Board until his death in 1936.

In the early 1930s an agriculture building and a cafeteria were constructed on the school grounds. When the Works Progress Administration constructed a large building on the school grounds in 1939 the satellite schools were consolidated into the new school and existing school buildings at Burdette. A gym was added to the complex in the late 1940s. The last building added to the complex was a new cafeteria that was added in 1967.

Parents and children alike were exposed to music, with school concerts being an occasion for all to enjoy. Meals in the cafeteria were offered for local Farm Bureau meetings, Four-H Clubs, and other groups. Sports events and school carnivals held in the gymnasium attracted enthusiastic audiences of all ages.

The W.P.A. building serves as an elementary school and the 1922 building serves as a preschool facility. The high school was consolidated into Blytheville High School more than a decade ago. The town's population hat stood at over 900 when the school was built is only slightly above 300 today. The Blytheville School District has announced the school's closing at the end of the 2001 school year. No future plans have been made for the building and it could become victim to vandalism or deterioration if action is not taken.

Burdette	School	Complex
Name of Pr	mnerty	



National Register of Historic Places Continuation Sheet

	_	_	_	
Section number	8	Page	3	

Significance

The town of Burdette was once a thriving lumber company town that successfully made the transition to an agricultural town when the timber was all cleared. With less labor-intensive agricultural practices the town's population has drastically declined. The Burdette School Complex is the most intact group of buildings that survive from the town's heyday. The school grew and declined with the town for almost eighty school terms. Although this year's class will be the last, the complex will continue to be held in high accord by generations of town citizens who were educated at the facility. The Burdette School Complex Historic District is being nominated to the National Register with state significance under **Criterion C** for its varied architecture and as the most extant historic school complex that is known to exist in Arkansas. It is also being nominated under **Criterion A** for the educational role it has played in the town of Burdette.

Burdette	School	Complex	
Name of P	roperty		

United States Department of the Interior

National Park Service

National Register of Historic Places Continuation Sheet

Section number 9 Page 1

Bibliography

Yarbro, Peggy. History of the Blytheville School District, Blytheville, AR, 1996.

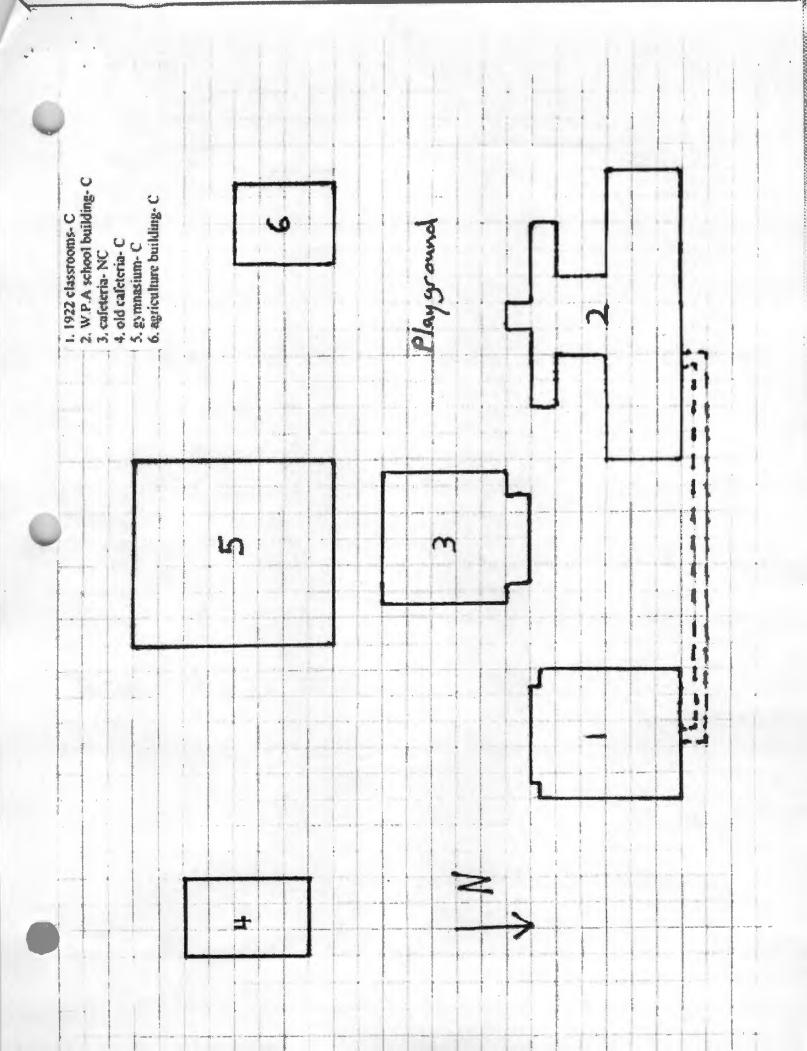
Burdette Special School District Board of Directors. Minutes, 1917-1929, 1932-1934

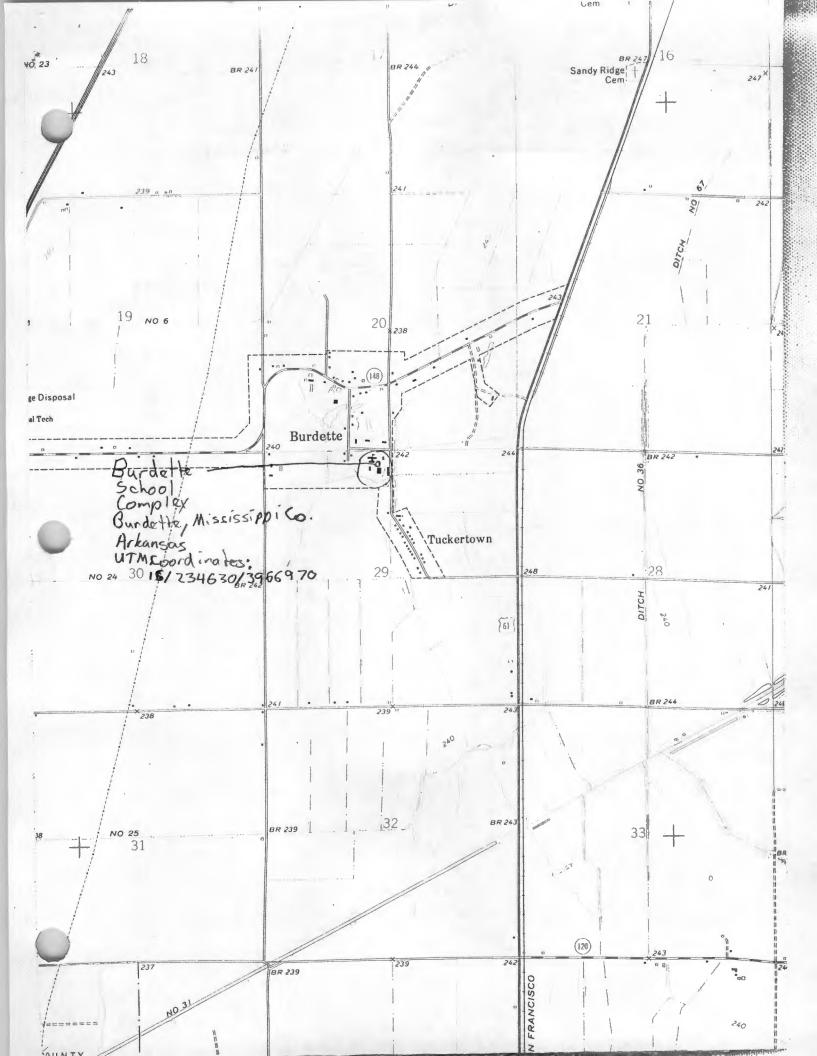
Junior High Journal, Burdette School, vol. 1, copy 1, February 23, 1934


Map of Burdette, AR Up To 1922 As Remembered by Charles Ramey and EmilyTompkins Sullivan, Privately Published, 1995.

Ramey, Charles. Unpublished Transcript of a Lecture About Burdette's History, n.d


Sullivan, Emily Tompkins. Interviews Conducted by the Nominator, 1998-2001




























BURDETTE SCHOOL COMPLEX HISTORIC DISTRICT

RESOURCE NO	HISTORIC NAME	CONTRIBUTING
MS0239	BURDETTE SCHOOL #1	C
MS0240	BURDETTE SCHOOL #2	С
MS0241	BURDETTE SCHOOL GYMNASIUM	С
MS0242	BURDETTE AGRI BUILDING	С
MS0243	BURDETTE SCHOOL CAFETERIA	С
MS0247	BURDETTE SCHOOL CAFETERIA (NEW)	NC
MS0249	BURDETTE SCHOOL COMPLEX HISTORIC DISTRICT	1

