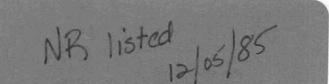
United States Department of the InteriorNational Park Service



National Register of Historic Inventory—Nomination Form

date entered

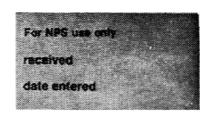
See instructions in How to Complete National Register Forms
Type all entries—complete applicable sections

	s—complete applicable se	ections		
1. Nam	1 e			
nistoric Re	eeves-Melson House			
ind or common	Abraham and Amanda	a Miles House		
2. Loca				
treet & number				not for publication
city, town	Bonnerdale	_X_ vicinity of	Mazarn Community	3 .1
state Arkans		05 county	Montgomery 17	(1년을 code 097
3. Clas	sification			
Category districtX building(s) structure site object	Ownership public both Public Acquisition N/Ain process being considered	Status occupied work in progress Accessible yes: restricted yes: unrestricted no	entertainment government	museum park private residence religious scientific transportation X other: Vacant
4. Own	er of Proper	ty		
name Bobl	<u>by Jarrell Spencer a</u>	nd Winnie Miles S	pencer	
treet & number	523 Pittman Road			
	Hot Springs	vicinity of		Arkansas 71913
5. Loca	ation of Lega	al Descript	ion	
courthouse, regi	istry of deeds, etc. [10]	ntgomery County C	ourthouse	
treet & number	Courtsquare			
ity, town	Mount Ida		stale	Arkansas 71957
THE RESERVE OF THE PERSON NAMED IN	resentation i	in Existina	Surveys	
itle	N/A	nas this p	roperty been determined el	ligible? yes n
date			federal sta	te county loca
depository for s	urvey records			
rity town			state	

OMB No. 1024-0018 Expires 10-31-87

United States Department of the InteriorNational Park Service

National Register of Historic Places Inventory—Nomination Form



Continuation sheet

Item number

7

Page

The Interior of both pens display an austere character. Only one of the two fire mantels, located in the log pen, survives and it reflects a local interpretation of classical revival design found on mantels in many Arkansas rural houses.

Ancillary structures existed on the property. A 10' x 10' log smokehouse stood behind the kitchen. A chicken house made of lumber existed northeast of the house. Today, only the well remains and stands adjacent to the kitchen area.

7. Description

Describe the present and original (if known) physical appearance

The c. 1882, 1888 Reeves-Melson House is situated adjacent a small branch of the Mazarn Creek in southeast Montgomery County. The county is located within the Ouachita Mountain Range in Western Arkansas. The house reflects a dogtrot plan. Each pen is constructed by different building methods and materials. William H. Reeves built the single log pen house soon after he entered into a homestead contract in 1882. Reeves sold the property in 1887 to Larkin Melson. Melson, a local carpenter, expanded the log house into its present form by building a frame and weatherboard pen and the central open hall.

The house, facing west, sits on stone piers and is covered by a gable roof. The present tin roof material replaced the original wood shake roof in 1940. The roof slope extends on the west side to create the porch roof and the facade. The turn posts which support the porch roof are not original to the structure. Under the porch, the structure is made of two distinguishable facades. The log pen, measuring 18 x 16 is identified by a centered batton door and a 4/4 double-hung window set north of the door. Hewed on two sides, pine logs are locked together with ½ dovetail notching. Split boards covered the chink between the logs, some of which are extant today. An exterior gable end chimney and the gable roof extension marks the north elevation of the log pen and structure. Two squared hewn log plates on the east and west walls of the pen create the overhang of the roof. These log plates are supported by notched and chamfered plates that terminate the pen's north and south walls. Field observations of gable overhangs on other structures suggest it was a technique to protect mud cat chimneys from the weather.

The second pen was probably built soon after Larkin Melson purchased the property from William Reeves in the winter of 1887. The pen, a 18' \times 16' frame with weatherboard walls, completes the facade of the house. Two symmeterically placed 4/4 double hung windows characterizes the main elevation. The gable end of frame pen (south) is a solid mass with a 4/4 window placed on its west end. An exterior stone chimney at one time occupied the wall until it was dismantled in the 1940's.

The open central hall connects both pens and provides cover for the main entry into the frame pen as well as the entries to the lean-to room additions attached to both pens. A trap door, in the hallway floor, provides access to a dug-out cellar beneath the log portion of the house. This feature is not ordinarily found with a rural structure in Arkansas' 19th century landscape. The open stairway in the hall is attached to the wall of the log pen. It occupies the front portion of the hallway with access by way of the front porch.

The rear elevation of the Reeves-Melson House consist of two lean-to additions. Melson built the addition to the frame portion of the house. It is also frame constructed with weatherboard siding. A 4/4 window is placed off center in an otherwise solid weatherboard mass. An entrance into a second dug-out cellar is located under the frame lean-to at the southeast corner. The kitchen occuppied the second lean-to addition that completes the structure's rear elevation. Attached to the log pen, the vertical plank addition extends a few feet beyond the pen's north wall. It is not know when or who built this addition.

8. Significance

Period prehistoric 1400-1499 1500-1599 1600-1699 1700-1799X_ 1800-1899 1900-	Areas of Significance—C archeology-prehistoric archeology-historic agriculture architecture art commerce communications		landscape architecture law literature military music ! philosophy politics-government	e religion science sculpture social/ humanitarian theater transportation other (specify)
Specific dates	1882; 1888	Builder/Architect N/A		

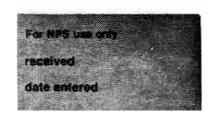
Statement of Significance (in one paragraph)

Located in the Ouachita Mountain region, Montgomery County had been sparsely settled since the 1830's. The county's southeast section attracted little occupation until the mid-1870's. However, with a fairly steady influx of homsteaders, the limited farmland surrounding the local waterways and in the narrow valleys was settled by the turn of the century. During this time William Reeves, a former county sheriff, homesteaded eighty acres of land adjacent a small branch of the Mazarn Creek, one of two major waterways in the area. The c. 1882, 1888 Reeves-Melson House represents, locally, the strong traditional plan and construction methods commonly used in initial settlement periods throughout Arkansas in the nineteenth century. As in the earlier years of settlement in the state, traditional house plans and construction methods continued to dominate the initial building environment of Arkansas's late nineteenth century settlement areas. The house displays two important areas in the traditional building discipline. The log single pen portion of the house reflects a popular settlement house type, while the present dogtrot typifies a practice of expanding a single pen into a two pen plan. The use of two different building methods and materials easily distinguishes this method of expansion.

Built in two stages, the Reeves-Melson House illustrates a rural practice of adding onto an original single pen house. C. 1882, William Reeves built the initial single pen house. Using pine logs locked with the half-dovetail notching, Reeves constructed an 18' x 16' structure. Following a common technique, the logs were hewed on two sides for a flat exterior and interior wall surface. Leaving the top and bottom of the logs in their natural state resulted in a smaller chink space between the logs. Larkin Melson purchased the property in the winter of 1887. Melson, a local carpenter, added the open central hall and the second pen to create the structure's present dogtrot plan. He constructed the 18' x 16' frame and weatherboard pen using locally milled lumber. The use of different building materials was a common practice in expanding the single pen into a two pen plan.

United States Department of the Interior National Park Service

National Register of Historic Places Inventory—Nomination Form



Continuation sheet Reeves-Melson House

Item number

9

Page 1

BIBLIOGRAPHY

Abstract for Floyd Miles, Abstract No. 4230, Montgomery County Abstract Company, Mount Ida, Arkansas.

Goodspeed, ed. <u>Biographical and Historical Memoirs of Western Arkansas</u>. Chicago: The Southern Publishing Co., 18911 reprint ed., Easley. South Carolina: Southern Historical Press, 1978.

State Land Office Original Entry Records. (microfilm roll #25) Little Rock, Arkansas. Arkansas History Commission.

United States Census, Population Schedules, Montgomery County, Arkansas, 1870, 1880, 1900. (Microfilm) Little Rock, Arkansas: Arkansas History Commission.

9. Major Bibliographical References

SEE CONTINUATION SHEET

10 Go	aranhical	Data	1		
THE RESERVE THE PARTY OF THE PA	ographical				
Acreage of nomin	nated property Less the Bonnerdale, Arka	nan 1 acre	<u>e</u>		1.24000
Quadrangle name UTM References	e bonnerdate, Arka	111343		Quadrang	le scale <u>1:24000</u>
Zone Eastin	2 3 10 15 3 18 1 10 Northing	3 7 0	Zone	Easting	Northing
c L L			D	Lilia	
ELILLI			FIL	Hilil	
GLILL	Lullila	Land.	н	Hilital	
			Daaves_Malson H	use beginning	at a U.S.F.S aluminum
1 230.5'. Fro '. F rom that	m that point the l	it of said ines runs	d property, the s N 85° East, 14	west boundary 40'. From tha	at a U.S.F.S aluminum runs North along a co t point the line runs : .7 of an acre more or
part of St NEt	of S36, T3S, R3W and counties for prope				
			•••	the state of the s	
state N/A		code	county		code
state		code	county		code
	m Prepared		. Don Buous All	DD 54-66	
name/title Winn	m Prepared ie Miles Spencer; /A			PP Staff ate 10-25-85	
name/title Winn	ie Miles Spencer;	edited by	da		
name/title Winn organization N street & number	ie Miles Spencer; /A 523 Pittman Road	edited by	da	ate 10-25-85	
name/title Winn organization N street & number city or town	ie Miles Spencer; /A 523 Pittman Road Hot Springs,	edited_by	da te	ate 10-25-85	
name/title Winn organization N street & number city or town	ie Miles Spencer; /A 523 Pittman Road Hot Springs,	edited_by	da te	ate 10-25-85	ertification
name/title Winn organization N street & number city or town 12. Sta	ie Miles Spencer; /A 523 Pittman Road Hot Springs,	edited by	te st ervation (ate 10-25-85	ertification
name/title Winn organization N street & number city or town 12. Sta	ie Miles Spencer; /A 523 Pittman Road Hot Springs, te Historic	Pres	te st ervation (ate 10-25-85	ertification
name/title Winn organization N street & number city or town 12. Sta The evaluated sig As the designated 665), I hereby nor	ie Miles Spencer; /A 523 Pittman Road Hot Springs, te Historic Inificance of this property	Presonate tion Officer inclusion in t	te state is: X local for the National Historic National Register	lephone ate AR Officer C oric Preservation Acand certify that it has	et of 1966 (Public Law
name/title Winn organization N street & number city or town 12. Sta The evaluated sig As the designated 665), I hereby nor according to the organization	ie Miles Spencer; /A 523 Pittman Road Hot Springs, te Historic milicance of this property national State Historic Preserval minate this property for in	Preson within the state tion Officer the state test fortif by the state of the stat	te state is: X local for the National Historic National Register	lephone ate AR Officer C oric Preservation Acand certify that it has	et of 1966 (Public Law as been evaluated
name/title Winn organization N street & number city or town 12. Sta The evaluated sig As the designated 665), I hereby nor according to the costate Historic Pre	ie Miles Spencer; /A 523 Pittman Road Hot Springs, te Historic milicance of this property mational State Historic Preservationate this property for increteria and procedures s	Presonant the state tion Officer the state test forth by the state test forth	te state is: X local for the National Historic National Register	lephone ate AR Officer C oric Preservation Acand certify that it has	et of 1966 (Public Law
name/title Winn organization N street & number city or town 12. Sta The evaluated sig As the designated 665), I hereby nor according to the costate Historic Pre	ie Miles Spencer; /A 523 Pittman Road Hot Springs, te Historic Initicance of this property national State Historic Preservation interial and procedures servation Officer signature toric Preservation	Presonant the state tion Officer the state test forth by the state test forth	te state is: X local for the National Historic National Register	lephone ate AR Officer C oric Preservation Ac and certify that it have.	et of 1966 (Public Law as been evaluated
name/title Winn organization N street & number city or town 12. Sta The evaluated sig As the designated 665), I hereby nor according to the control of the c	ie Miles Spencer; /A 523 Pittman Road Hot Springs, te Historic Initicance of this property national State Historic Preservation interial and procedures servation Officer signature toric Preservation	Preson within the state tion Officer tet forth/by the officer	ervation state is: X local for the National Historic National Register the National Park Sei	lephone ate AR Officer C oric Preservation Ac and certify that it have.	et of 1966 (Public Law as been evaluated
name/title Winn organization N street & number city or town 12. Sta The evaluated sig As the designated 665), I hereby nor according to the control of the c	ie Miles Spencer; /A 523 Pittman Road Hot Springs, te Historic Initicance of this property national State Mistoric Preservation initiate this property for incriteria and procedures servation Officer signature toric Preservation only	Preson within the state tion Officer tet forth/by the officer	ervation state is: X local for the National Historic National Register the National Park Sei	lephone ate AR Officer C oric Preservation Ac and certify that it have.	et of 1966 (Public Law as been evaluated
name/title Winn organization N street & number city or town 12. Sta The evaluated sig As the designated 665), I hereby nor according to the office of the control of the co	ie Miles Spencer; /A 523 Pittman Road Hot Springs, te Historic Initicance of this property national State Mistoric Preservation initiate this property for incriteria and procedures servation Officer signature toric Preservation only	Preson within the state tion Officer tet forth/by the officer	ervation state is: X local for the National Historic National Register the National Park Sei	te 10-25-85 tephone ate AR Officer C oric Preservation Ac and certify that it havios. date	et of 1966 (Public Law as been evaluated
name/title Winn organization N street & number city or town 12. Sta The evaluated sig As the designated 665), I hereby nor according to the office of the control of the co	ie Miles Spencer; /A 523 Pittman Road Hot Springs, Te Historic Inificance of this property Inational State Historic Preservation Initiate this property for incriteria and procedures servation Officer signature toric Preservation Initiation of the signature The signature of the signature The signature of t	Preson within the state tion Officer tet forth/by the officer	ervation state is: X local for the National Historic National Register the National Park Sei	te 10-25-85 tephone ate AR Officer C oric Preservation Ac and certify that it havios. date	et of 1966 (Public Law as been evaluated

