United States Department of the Interior

NR 8/1/08

National Register of Historic Places Registration Form

This form is for use in nominating or requesting determinations for individual properties and districts. See instructions in How to Complete the National Register of Historic Places Registration Form (National Register Bulletin 16A). Complete each item by marking "x" in the appropriate box or by entering the information requested. If an item does not apply to the property being documented, enter "N/A" for "not applicable." For functions, architectural classification, materials, and areas of significance, enter only categories and subcategories from the instructions. Place additional entries and narrative items on continuation sheets (NPS Form 10-900a). Use a typewriter, word processor, or computer, to complete all items.

1. Name of Property				
nistoric name Hopkins Feed and Seed Store	-			
ther names/site number MI0204				· · · · · · · · · · · · · · · · · · ·
. Location				
street & number 301 E. 3 rd Street			not for n	ublication
	, -		_	
		004		icinity
tate Arkansas code AR county Miller	code	091	zip code	71854
State/Federal Agency Certification				
(Ather Marth) 3/	1116			
Signature of certifying official/Title Arkansas Historic Preservation Program State or Federal agency and bureau In my opinion, the property does not meet the National Register criticomments.)		on sheet for	additional	
Signature of certifying official/Title Arkansas Historic Preservation Program State or Federal agency and bureau In my opinion, the property meets does not meet the National Register crit comments.) Signature of certifying official/Title	Date Paria. (See Continuation Date	on sheet for	additional	
Signature of certifying official/Title Arkansas Historic Preservation Program State or Federal agency and bureau In my opinion, the property does not meet the National Register criticomments.)		on sheet for	additional	
Signature of certifying official/Title Arkansas Historic Preservation Program State or Federal agency and bureau In my opinion, the property meets does not meet the National Register crit comments.) Signature of certifying official/Title		on sheet for	additional	
Signature of certifying official/Title Arkansas Historic Preservation Program State or Federal agency and bureau In my opinion, the property meets does not meet the National Register criticomments.) Signature of certifying official/Title State or Federal agency and bureau National Park Service Certification		on sheet for	additional	Date of Action

Hopkins Feed & Seed Store	Miller County, Arkansas County and State		
Name of Property	County and State		
5. Classification			
Ownership of Property (Check as many boxes as apply) Category of Property (Check only one box)	Number of Resources within Property (Do not include previously listed resources in count.)		
□ private	Contributing Noncontributing		
public-State site	1 buildings		
public-Federal structure	sites		
□ object	structures		
	objects		
	1 . Total		
Name of related multiple property listing (Enter "N/A" if property is not part of a multiple property listing.)	Number of Contributing resources previously listed in the National Register		
Historic Buildings of Texarkana, Arkansas	N/A		
6. Function or Use			
Historic Functions (Enter categories from instructions)	Current Functions (Enter categories from instructions)		
Commerce/Trade: Specialty Store	Commerce/Trade: Specialty Store		
7. Description			
Architectural Classification	Materials		
(Enter categories from instructions)	(Enter categories from instructions)		
Late 19th and Early 20th Century American Movements:	foundation Concrete		
Commercial Style	walls Brick		
	roof Asphalt		
	roof Asphalt other		

Narrative Description
(Describe the historic and current condition of the property on one or more continuation sheets.)

See continuation sheet, Section 7

Hopkins Feed & Seed Store Name of Property	Miller County, Arkansas County and State
S. Statement of Significance	County and State
plicable National Register Criteria	Levels of Significance (local, state, national)
Mark "x" in one or more boxes for the criteria qualifying the property	Local
or National Register listing.)	
A Property is associated with events that have made	
a significant contribution to the broad patterns of	Areas of Significance (Enter categories from instructions)
our history.	Architecture
	Commerce
B Property is associated with the lives of persons	
significant in our past.	
C Property embodies the distinctive characteristics	
of a type, period, or method of construction or	
represents the work of a master, or possesses	
high artistic values, or represents a significant and	
distinguishable entity whose components lack	Period of Significance
individual distinction.	c.1922-1958
D Property has yielded, or is likely to yield,	
information important in prehistory or history.	
Criteria Considerations	Significant Dates
Mark "x" in all the boxes that apply.)	c.1922
roperty is:	,
A owned by a religious institution or used for	
religious purposes.	
	Significant Person (Complete if Criterion B is marked)
B removed from its original location.	N/A
C. birthplace or grave of a historical figure of outstanding	
importance.	Cultural Affiliation (Complete if Criterion D is marked)
D a cemetery.	N/A
E a reconstructed building, object, or structure.	
F a commemorative property	
	Architect/Builder
G less than 50 years of age or achieved significance	N/A
within the past 50 years.	
Narrative Statement of Significance	
(Explain the significance of the property on one or more continuation sheets.) See Continuation Sheet, Section 8	
9. Major Bibliographical References	
Bibliography	
(Cite the books, articles, and other sources used in preparing this form on one Sec Continuation Sheet, Section 9	or more continuation sheets.)
Previous documentation on file (NPS):	Primary location of additional data:
preliminary determination of individual listing (36	State Historic Preservation Office
CFR 67) has been requested	Other State Agency
previously listed in the National Register	Federal Agency
Previously determined eligible by the National	Local Government
Register	University
designated a National Historic Landmark	Other
recorded by Historic American Buildings Survey	Name of repository:
#	
recorded by Historic American Engineering	
Record #	


Hopkins Feed & Seed Store	Miller County, Arkansas			
Name of Property	County and State			
10. Geographical Data				
Acreage of Property Less than one acre				
UTM References Place additional UTM references on a continuation sheet.)				
15 403708 3698745	3			
Zone Easting Northing	Zone	Easting	Northing	
	4			
		See continuation she	eet	
Verbal Boundary Description Describe the boundaries of the property on a continuation sheet.) See Continuation Sheet, Section 10 Boundary Justification Explain why the boundaries were selected on a continuation sheet.) see Continuation Sheet, Section 10				
11. Form Prepared By				
name/title Sandra Taylor Smith, Preservation Consultant, Ralph S. Wilcox, I	Vational Pagis	tor & Currey Co	ordinator	
organization Prepared For: Arkansas Historic Preservation Program	date	January 30, 2		
		-		
	telephone	(501) 324-91	787	
street & number 1500 Tower Building, 323 Center Street city or town Little Rock state	telephone	-		
street & number 1500 Tower Building, 323 Center Street	telephone	(501) 324-91	787	
street & number 1500 Tower Building, 323 Center Street city or town Little Rock stat Additional Documentation Submit the following items with the completed form:	telephone	(501) 324-91	787	
Street & number 1500 Tower Building, 323 Center Street City or town Little Rock state Additional Documentation Submit the following items with the completed form: Continuation Sheets	telephone	(501) 324-91	787	
street & number 1500 Tower Building, 323 Center Street city or town Little Rock stat Additional Documentation Submit the following items with the completed form: Continuation Sheets Maps	telephone e AR	(501) 324-91	787	
Street & number 1500 Tower Building, 323 Center Street City or town Little Rock state Additional Documentation Submit the following items with the completed form: Continuation Sheets	telephone e AR	(501) 324-91	787	
street & number 1500 Tower Building, 323 Center Street city or town Little Rock stat Additional Documentation Submit the following items with the completed form: Continuation Sheets Maps	telephone e AR	(501) 324-9° zip code	787	
Additional Documentation Submit the following items with the completed form: Continuation Sheets A USGS map (7.5 or 15 minute series) indicating the property's locat A Sketch map for historic districts and properties having large acreage	telephone e AR	(501) 324-9° zip code	787	
Additional Documentation Submit the following items with the completed form: Continuation Sheets Maps A USGS map (7.5 or 15 minute series) indicating the property's located A Sketch map for historic districts and properties having large acreage Photographs	telephone e AR	(501) 324-9° zip code	787	
Additional Documentation Submit the following items with the completed form: Continuation Sheets A USGS map (7.5 or 15 minute series) indicating the property's locat A Sketch map for historic districts and properties having large acreage	telephone e AR	(501) 324-9° zip code	787	
Additional Documentation Submit the following items with the completed form: Continuation Sheets Maps A USGS map (7.5 or 15 minute series) indicating the property's located A Sketch map for historic districts and properties having large acreage Photographs	telephone e AR	(501) 324-9° zip code	787	
Additional Documentation Submit the following items with the completed form: Continuation Sheets Maps A USGS map (7.5 or 15 minute series) indicating the property's locat A Sketch map for historic districts and properties having large acreage Photographs Representative black and white photographs of the property. Additional items (Check with the SHPO or FPO for any additional items.) Property Owner	telephone e AR	(501) 324-9° zip code	787	
Additional Documentation Submit the following items with the completed form: Continuation Sheets Maps A USGS map (7.5 or 15 minute series) indicating the property's locat A Sketch map for historic districts and properties having large acreage Photographs Representative black and white photographs of the property. Additional items (Check with the SHPO or FPO for any additional items.)	telephone e AR	(501) 324-9° zip code	787	
Additional Documentation Submit the following items with the completed form: Continuation Sheets Maps A USGS map (7.5 or 15 minute series) indicating the property's locat A Sketch map for historic districts and properties having large acreage Photographs Representative black and white photographs of the property. Additional items (Check with the SHPO or FPO for any additional items.) Property Owner	telephone e AR	(501) 324-9° zip code	787	
Street & number 1500 Tower Building, 323 Center Street City or town Little Rock state Additional Documentation Submit the following items with the completed form: Continuation Sheets Maps A USGS map (7.5 or 15 minute series) indicating the property's locate A Sketch map for historic districts and properties having large acreage Photographs Representative black and white photographs of the property. Additional items (Check with the SHPO or FPO for any additional items.) Property Owner (Complete this item at the request of SHPO or FPO.)	telephone e AR	(501) 324-9° zip code	787	

Paperwork Reduction Act Statement: This information is being collected for applications to the National Register of Historic Places to nominate properties for listing or determine eligibility for listing, to list properties, and to amend existing listing. Response to this request is required to obtain a benefit in accordance with the National Historic Preservation Act, as amended (16 U.S.C. 470 et seg.)

Estimated Burden Statement: Public reporting burden for this form is estimated to average 18.1 hours per response including time for reviewing instructions, gathering and maintaining data, and completing and reviewing the form. Direct comments regarding this burden estimate or any aspect of this form to the Chief, Administrative Services Division, National Park Service, P. O. Box 37127, Washington, DC 20013-7127; and the Office of Management and Budget, Paperwork Reductions Projects (1024-0018), Washington, DC 20303.

Hopkins	Feed	&	Seed	Store	
Name of P	merty				

Miller County, Arkansas	
County and State	



National Register of Historic Places Continuation Sheet

Castian number	. 7	Page	1
Section number	1	rage	1

SUMMARY

The Hopkins Feed and Seed Store at 301 E. 3rd Street in Texarkana, Arkansas, is a good example of typical 1920s vernacular commercial design. It is a large one-story brick building with beveled corner entrance on the southwest corner, facing the intersection of S. Wood and E. 3rd Streets and two entrances on the front (southeast). The building is of brick construction and is fenestrated by large plate-glass windows on the front, wrapping to the northeast side of the building. Windows on the sides of the building are tall four-over six metal awning windows. With street elevations on two sides, the Hopkins Feed and Seed Store is highly visible in Texarkana's downtown and is the only remaining historic building in its block.

ELABORATION

The one-story brick Hopkins Feed and Seed Store building at 301 E. 3rd Street is located in downtown exarkana, one and one-half blocks from State Line Avenue which divides the area into two cities, one in Arkansas and one in Texas. The building is located in an area that is considered the commercial core of the city. The building rests on a continuous cast concrete foundation and is covered by a flat built-up tar roof with brick parapet.

The front (southeast) elevation of the building faces E. 3rd Street. An entry is located in the beveled southwest corner of the building. A band of fenestration on the front (south) of the building includes a large plate-glass window with two similar recessed entries flanked by plate glass windows with transoms. A recessed single entry is situated near the center of the front. A series of three former plate-glass windows are now boarded. On the northeast end of the front of the building is an entry with plate glass window. The E. 3rd Street elevation of the building features cast iron columns from Banner Iron Works of St. Louis on its storefronts.

The southwest elevation of the building faces S. Wood Street and features a large plate glass window with clear-story windows adjacent to the beveled southwest corner entry. A large opening on the rear of this elevation contains a single entry door.

The northeast elevation of the building faces the alley between E. 3rd and E. 4th Streets. A series of metal awning windows are located on this side of the building. The rear (northwest) elevation of the building is punctuated by metal awning windows.

INTEGRITY

The building at 301 E. Third Street retains its original c.1922 commercial appearance. It is located on the highly visible corner of E. 3rd and S. Wood Streets. Most original windows are in place in the building and it presents a good example of early twentieth century commercial design. As a result, it is eligible for nomination to the National Register of Historic Places with local significance under Criterion C for its

Hopkins Feed &	Seed	Store	
Name of Property		, , , , , , , , , , , , , , , , , , , ,	

Miller County, Arkansas
County and State

United States Department of the Interior National Park Service

National Register of Historic Places Continuation Sheet


Section number	7	Page	2	
Section number .		Tago		

representation of typical 1920s commercial architecture in Texarkana and under Criterion A for its association with the development and growth of commerce in Texarkana.

Hopkins	Feed	8	Seed	Store
LIOPMIN	7000	~	0000	DIOLO

Name of Property

Miller County, Arkansas
County and State



National Register of Historic Places Continuation Sheet

Section	number	8	Page	1 .
Doction	Hamilooi	_		

SUMMARY

The Hopkins Feed and Seed Store at 301 E. 3rd in downtown Texarkana, Arkansas, was constructed c. 1922. The one-story brick building is located on the northeast corner of the intersection of E. 3rd and Wood Streets. The building has been an important part of the commercial fabric of Texarkana since its construction. Its significance lies in its association with the commercial growth and development of Texarkana and in its early twentieth-century vernacular commercial architecture. As a result, it's being nominated to the National Register of Historic Places with local significance under Criteria A and C.

ELABORATION

The early history of Texarkana is inextricably linked to construction of the railroad to the area. The city of Texarkana grew out of construction camps that were established at the western end of the Cairo & Fulton ailroad line and the eastern end of the Texas & Pacific line. The railroad companies began selling lots near the rail lines on both the Arkansas and Texas sides. Texarkana sits astride the boundary between Arkansas and Texas and is formally two cities in two states. State Line Avenue runs through the middle of the combined business section of Texarkana. Situated in the extreme southwest corner of Arkansas, Texarkana is less than thirty miles from Louisiana. It is fairly accepted that the name of Texarkana was derived from the three states.

The coming of the railroad to southwest Arkansas opened the opportunity to harvest the vast timberlands of southern Arkansas. The railroads enabled the lumber to be shipped to distant markets and local industry boomed. Nearby farmers also found the railroad presented opportunities for them to ship cotton and other products. The railroad also brought an influx of new residents to the town. Those who had invested in the railroad and timberland in the area gained great wealth and were able to build substantial businesses and homes in the town.

As an important railroad junction, Texarkana grew rapidly from its beginnings in 1873, and by the 1920s was a major railroad hub in its tri-state location. The downtown flourished with hotels, restaurants, and entertainment for the traveler. Texarkana is laid out along the angle of the railroad tracks with Union Station straddling the southern end of State Line Avenue and the Federal Post Office and Courthouse on the northern end. Although laid out in a grid pattern, the streets of downtown Texarkana run diagonally, northeast to southwest. Warehouses and industrial buildings were located along the rail lines on Front Street, many of which have been razed. Broad Street, one block north of Front Street, became the center of business and retains much of its historic built environment on both the Arkansas and Texas sides.

In the first three decades of the twentieth century, Texarkana grew and prospered. The economy of Texarkana, like the rest of the country, suffered during the Great Depression of the 1930s, but rebounded during the years of World War II. Construction of the Red River Army Depot and the Lone Star

Hopkins	Feed &	Seed	Store	
Name of P	mnerty			_

Miller County, Arkansas

County and State

United States Department of the Interior National Park Service

National Register of Historic Places Continuation Sheet

Section number	8	Page	2	
Decrease Transfer		B-		

Ammunition Plant and the importance of the rail lines for transportation of military personnel, goods and supplies caused business and employment in Texarkana to remain stable during the war years.

Texarkana continued to experience growth after the end of World War II as the city continued to spread. The center of commerce remained downtown until the 1960s, when U.S. Interstate 30 was constructed to the north of the city limits. Systematically, growth and relocation to the new transportation corridor affected the growth patterns of the city as many downtown businesses relocated near the new highway. However, downtown remained and continues to remain the governmental center of the city with the presence of both municipalities' city halls, and Federal government offices. Although not still the vibrant retail business center it once was, downtown Texarkana still retains much of its historic commercial fabric.

The building at 301 E. 3rd Street in downtown Texarkana, Arkansas, was constructed c.1922 for Roy D. Hopkins who owned and operated a feed store at this location. The building is located one block north of Texarkana's main commercial thoroughfare, Broad Street.


Hopkins later expanded the business to house a chicken hatchery. The building, which is only a block away from the city's main retail thoroughfare, E. Broad Street, and less than a block from the elegant 1927 Art Deco Style City Hall at E. 3rd and Walnut Streets (NR 01/21/04), continues its original use as a feed store. The Hopkins Building is the only historic structure remaining in its block as other portions of the block have seen demolition of historic structures with modern banking facilities constructed in their place. The Hopkins Building retains its sense of place and time in its minimally altered appearance, with brick walls, subtle brick pattern detailing and plate glass storefront windows across the front (south) that wrap around a beveled corner entrance to the west side.

SIGNIFICANCE

The Hopkins Feed and Seed Store Building at 301 E. 3rd Street in downtown Texarkana, Arkansas, is significant as an example of early 1920s commercial architecture. The use of simple brick patterns and a beveled corner entrance as embellishment is typical of vernacular commercial building design in the 1920s. The building retains its prominent position in the city's downtown business district and is the only remaining historic building on its block. The building is being submitted as part of the multiple property nomination Historic Buildings of Texarkana, Arkansas, and the Hopkins Feed and Seed Store is locally significant under Criterion A for its role in the commercial history of downtown Texarkana, and under Criterion C for its architecture that reflects a type, period and method of construction.

Hopkins	Feed	& Seed	Store	
Nome of D	man arts			

Miller County, Arkansas	
County and State	



National Register of Historic Places Continuation Sheet

Section number	9	Page	1	
Section named	-	I ugo	-	

BIBLIOGRAPHY

Arkansas Historic Preservation Program, Architectural Resources Form for MI0204, 301 E. 3rd Street, Texarkana, Miller County.

Sanborn Fire Insurance Maps for Texarkana, Arkansas: 1923, 1923/50, 1923/53.

Hopkins Feed	& Seed	Store
Name of Property		

Miller County, Arkansas

County and State

United States Department of the Interior National Park Service

National Register of Historic Places Continuation Sheet

Section number 10 Page

VERBAL BOUNDARY DESCRIPTION

Lots 7 & 8, Block 53, Original Town of Texarkana, Arkansas

BOUNDARY JUSTIFICATION

The property boundary is that which was historically associated with the building at 301 E. 3rd Street.

