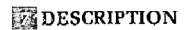
UNITED STATES DEPARTMENT OF THE INTERIOR NATIONAL PARK SERVICE

### IATTONAL REGISTER OF HISTORIC PLACES

WASHINGTON

NVENTURY	NOMINATION F	ORM DAT	E ENTERED	
SEE IŅ	STRUCTIONS IN HOW TO TYPE ALL ENTRIES O			15
NAME				
HISTORIC			*	
-	WILL REED FARM HOU	SE		
AND/OR COMMON	-		`	
	PIONEER FARM HOUSE			
LOCATION				
LATIA OTUBET	et i especialisti di mare e i l'ostati	William Walter (1994)	LNOT FOR PUBLICATIO	
CITY, TOWN ALLEENE	<u>x</u>	VICINITY OF	CONGRESSIONALDIS 2	TRICT
STATE		CODE	COUNTY	CODE
<u>ARKAIISAS</u>		05	LITTLE RIVER	081
CLASSIFICA	ATION			,
CATEGORY	OWNERSHIP	STATUS	PRE	SENT USE
DISTRICT	PUBLIC	OCCUPIED	AGRICULTURE	XMUSEUM
X_BUILDING(S)	X_PRIVATE	X_UNOCCUPIED	COMMERCIAL	PARK
STRUCTURE	ВОТН	WORK IN PROGRESS	$X_{\sf EDUCATIONAL}$	PRIVATE RESIDENCE
SITE	PUBLIC ACQUISITION	ACCESSIBLE	ENTERTAINME	NT _RELIGIOUS
OBJECT	IN PROCESS	YES: RESTRICTED	GOVERNMENT	_SCIENTIFIC
₩	BEING CONSIDERED	X_YES: UNRESTRICTED	INDUSTRIAL	_TRANSPORTATION
		_NO	MILITARY .	_ OTHER-
OWNER OF	PROPERTY	·	7 19	The state of the s
NAME .				
- ; · .	UNTY HISTORICAL SOCIE	CTY		
STREET & NUMBER				
MAIN STREET				
CITY, TOWN			STATE	
ALLEENE		VICINITY OF		ARKANSAS
IGLOCATION	OF LEGAL DESCR	RIPTION		
COURTHOUSE. REGISTRY OF DEEDS:E	TC	TOWNS GOVERNMENT		
STREET & NUMBER	LITTLE RIVER (	COUNTY COURTHOUSE		
STREET & NUMBER				
CITY, TOWN			STATE	
AS	HDOWN		P	irkansas
REPRESEN'	TATION IN EXIST	ING SURVEYS		
TITLE HISTORICAL AMER	RICAN BUILDINGS SURVE	Y		
DATE 1965		X_FEDERAL	_STATECOUNTY _LO	CAI
D POSITORY FOR				ero la
SURVEY RECORDS	LIBRARY OF CONGR	ess		
CITY, TOWN	WASHTNGTON		STATE D	.c.



CONDITION

CHECK ONE

CHECK ONE

X\_EXCELLENT

\_\_DETERIORATED

\_\_UNEXPOSED

\_GOOD \_FAIR

\_RUINS

\_UNALTERED

\_ORIGINAL SITE

X\_MOVED DATE 1973

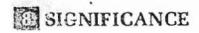
#### DESCRIBE THE PRESENT AND ORIGINAL (IF KNOWN) PHYSICAL APPEARANCE

The Pioneer Farm House is located on the main street of Alleene, Arkansas. made of hand hewn logs, and covered with hand riven cypress shingles which replaced the original ones.

The house is thirty-three feet wide, and fifty-three feet long. It has a hallway or "dog trot" down the center of it. On one side is the living room, and kitchen, while on the other side is the bed room, and "shed" room which was made by enclosing one end of the porch in 1973.

The eight foot wide front porch extends across the entire building.

The lot on which the house stands was donated to the Historical Society by Mrs. Thelma Sikes. Vacant lots flank each side of the building. The fireplace in the living room though not original is constructed; of hand made brick, some of which had dog tracks in them. There are other minor changes but they do not alter the basic construction or appearance of the building.



RIOD	. AF	REAS OF SIGNIFICANCE CH	IECK AND JUSTIFY BELOW	
1EHISTORIC 1400-1499 1500-1599 1600-1699 1700-1799	_ARCHEOLOGY-PREHISTORIC  _ARCHEOLOGY-HISTORIC  XAGRICULTURE  _ARCHITECTURE  _ART	—COMMUNITY PLANNING  —CONSERVATION  —ECONOMICS  —EDUCATION  —ENGINEERING	LANDSCAPE ARCHITECTURELAWLITERATUREMILITARYMUSIC	reugionsciencesculpturesocial/humanitariantheater
X.1800-1899 X.1900-	COMMERCECOMMUNICATIONS	Xexploration/settlementINDUSTRYINVENTION	PHILOSOPHY POLITICS/GOVERNMENT	TRANSPORTATIONOTHER (SPECIFY)

#### SPECIFIC DATES

See The Control of the See See See Suit DER/ARCHITECT

J. D. Abney

STATEMENT OF SIGNIFICANCE

The "Pioneer Farm House" was built about 1895 by Mr. J.D. Abney. It is made of hand hewn logs and is typical of farm houses of that era. The fact that it is of log construction with appropriate furnshings make it a valuable means of preserving early Arkansas history.

Mr. Will Reed bought the house in 1902 and lived there nearly fifty years. Later Dr. Dan Smith purchased it, and donated it to the Little River County Historical Society. For safety reasons it was moved about one mile from its original location to the present site.

Most of the furniture and artifacts were used in this vicinity and were given to the Historical Society for display in the pioneer house. Some things in the living room are a one hundred year old Seth Thomas Clock, an Organ which still plays, and antique 'cimer, a Kerosene Lamp, an Unabridged Dictionary published in 1875, and an original tue Back" Speller. Also, the desk which in 1867 housed all the records of the county in the first court house of the area. Also, the key to the first jail is here. Both desk and key were owned by William Madison Freeman who served as Sheriff in 1867 - 68. There are other interesting things, but these are the most outstanding.

Across the hallway in the bedroom is a "feather bed" made of goose feathers, a woolen bed spread made by Mrs. George Wright who sheared the sheep, dyed the wool, spun the thread and wove it into a beautiful design. Also, a real treasure is a hand made loom, spinning wheel and reel all made before the Civil War. Of course, there is the bowl and pitcher, home made chairs, tables, etc., etc.

In the kitchen is a four "eye" iron cook stove, with iron cook vessels, a wooden churn, large wooden meal and flour bin made before the Civil War, hand made mixing bowl, home made dining table and puncheon bench (not original), "scouring" block made of corn shucks, a broom made of home grown broom corn, and original "Pye" safe, and so on and on.

In the "shed" room are such interesting things as a "turtle tooth" cross cut saw over one hundred years old, an ox bow, grist mill, a cotton sack, cotton basket woven of oak splints, a steel yard (scales) for weighing cotton, and the original post office window or cage first used here in 1893.

There is now being constructed a shop building on the grounds, about thirty feet North of the house. It will house many antique farm implements on hand, including horse drawn hay equipment, a scythe, farm wagon, black smith equipment, etc.

This project has been of much interest in this area and many visitors come to see it buding History Classes.

### UNITED STATES DEPARTMENT OF THE INTERIOR NATIONAL PARK SERVICE

# FOR NPS USE ONLY RECEIVED DATE ENTERED

# NATIONAL REGISTER OF HISTORIC PLACES INVENTORY -- NOMINATION FORM

CONTINUATION SHEET

ITEM NUMBER

PAGE 1

The building itself is a magnificently preserved two-room "dog-trot" cabin constructed of squared logs. Both the exterior log walls and the interior plank walls are original and remain in excellent condition. The plank floors found in the cabin proper are also original.

In order to return the house to its initial appearance, portions of the Will Reed House have been authentically remodelled. Hand riven cypress shingles have replaced the building's deteriorated original shingles. Much of the eight foot wide front porch that extends across the front of the building is a reconstruction rather than original. And, finally, portions of the rear porch have been enclosed to provide shed space for exhibit displays and maintenance supply storage. Most of the modern work on the building was made so that the weathered, deteriorated portions of the building (porch, roof, etc.) would not visually detract from the soundness and authenticity of the unaltered, original core of the structure.

### MAJOR BIBLIOGRAPHICAL REFERENCES

OGEOGRAPHICAL DA	TA	60		
ACREAGE OF NOMINATED PROPERTY_		<u>?</u>		
UTM REFERENCES				
^		ا لیا ا		_1_1_
ZONE EASTING N	ORTHING	ZONE É	ASTING	1
VERBAL BOUNDARY DESCRIPTI				
VERBAL BOOMBANT DESCRIPTION	VIII			
The property nominated is	a rectangular l	ot 75' x 150'	, bounded on the West	
and East by Vacant Lots.	-			
$\mathbb{M}$	_			Common P
West Longitude 94	15 to 36 to			
North latitude 33	46' 20''	S. 10		$F_{\rm eff} = E_{\rm eff}$
		IES OVERLAPPINO	STATE OR COUNTY BOUNDA	RIES
				-v
STATE	CODE	COUNTY		CODE
STATE	CODE	COUNTY		CODE
FORM PREPARED BY	Y			
NAME / TITLE				
MRS. ODESSA SMITH				
ORGANIZATION	OTOAT COCTONIC		DATE	- 1000
LITTLE RIVER COUNTY HISTOR	VICHE POSTETT		17 August	, ±911
MAIN STREET			501-542-7	7166
CITY OR TOWN			STATE	
ALLEENE			ARKANSAS	
STATE HISTORIC PR	RESERVATIO	N OFFICER	CERTIFICATION	
Bullion State Stat			VITHIN THE STATE IS:	* 2 ***
			LOCAL X	
NATIONAL	STAT	E	EOCAE	
As the designated State Historic Prese				
hereby nominate this property for incl			that it has been evaluated acc	ording to the
criteria and procedures set forth by the	National Park Service ؛	7 5	> -17	
STATE HISTORIC PRESERVATION OFFICE	R SIGNATURE	571 /2 B	DEX C	
	(-			
TITLE			DATE	
FOR NPS USE ONLY				New York
I HEREBY CERTIFY THAT THIS PR	OPERTY IS INCLUDED	IN THE NATIONAL	_REGISTER: Option of the control of the control options of the contr	
	i Y	år and	DATE	
DIRECTOR, OFFICE OF ARCHEOLO		-	- Chica;	
			DATE	
KEEPER OF THE NATIONAL REGIS	STER			
				GPO 892, 453



# ARKANSAS HISTORIC PRESERVATION PROGRAM



August 11, 1977

Suite 500, Continental Building, Main and Markham Little Pock, Arkansas 72201 Telephone: (501) 371-2763

Mrs. Odessa Smith Box 6 Alleene, Arkansas 71820

Re: Pioneer Farm House

Alleene, Little River County

Dear Mrs. Smith:

The staff of the Arkansas Historic Preservation Program is preparing a National Register nomination for the Pioneer Farm House which will be presented to the Arkansas State Review Committee at their September meeting. If approved the nomination will be submitted to the National Register office in Washington for final consideration.

The National Register of Historic Places is a listing of historic sites, buildings, objects and districts from all across the country that are worthy of preservation. Entry in the National Register is an honor which places no obligation on a private owner. It does, however, provide protection through comment by the Advisory Council on Historic Preservation from federally funded, assisted or licensed projects that might affect a National Register property.

On October 4, 1976, the President signed a Tax Reform Act of which Section 2124 refers to tax incentives for historic properties. Enclosed you will find an information sheet on that tax act.

If you have any questions concerning the program or this property's nomination please contact Mike Shinn of our staff.

Enclosed are two copies of this letter. Please complete the form below, sign and return the original to our office. The copy is for your files. We would appreciate receiving any comments you might have concerning the nomination of this property. If we do not hear from you within 30 days your approval will be assumed.

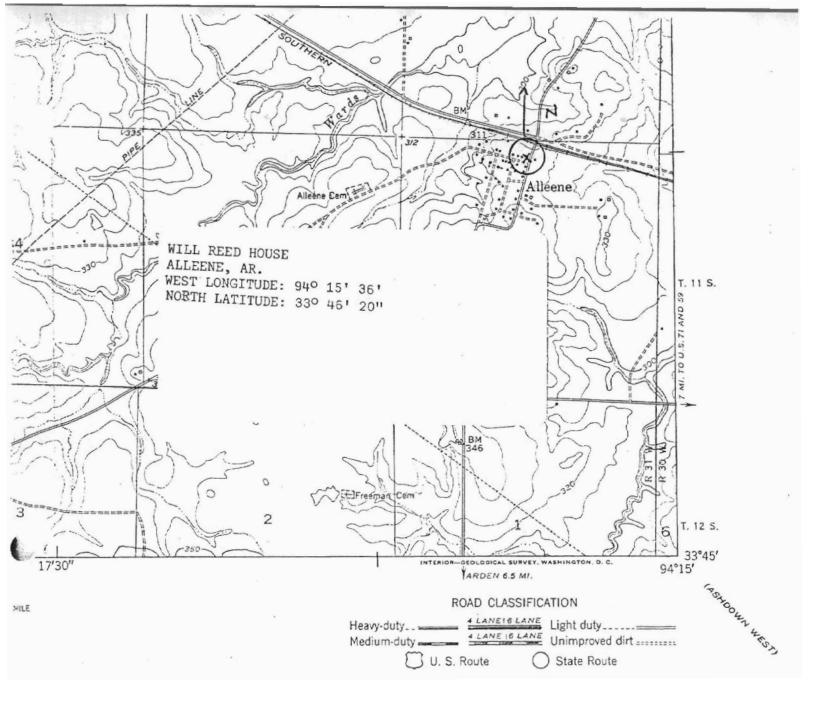
Sincerely,

Barbara Woodard, Deputy Director
Arkansas Historic Preservation Program

I approve of the nomination of the above property to the National Register of Historic Places.

Yes No

Comments:



#### WINTHROP, ARK. N3345-W9415/7.5

EDITION OF 1951

25, D. C. .S

E.

50'

1

### UNITED STATES DEPARTMENT OF THE INTERIOR NATIONAL PARK SERVICE

# NATIONAL REGISTER OF HISTORIC PLACES PROPERTY MAP FORM

FOR NPS U	SE ONL'	<b>Y</b>	
RECEIVED			
DATE ENTE	RED		

	NS IN <i>HOW TO COMPLI</i> PE ALL ENTRIES ENCI		ER FORMS
NAME			
HISTORIC			
Will Reed House			
AND/OR COMMON			
Pioneer House		-	
LOCATION			
CITY, TOWN	VICINITY OF	COUNTY	STATE
Alleene		Little River	Arkansas
MAP REFERENCE			
SOURCE U. S. Geological	Survey, Winthrop, AF	≀ Quadrangle	
SCALE 1:24,000	DATE 1951		
COLUMN TO THE PARTY OF THE PART		Annual superior to the superio	


#### REQUIREMENTS

TO BE INCLUDED ON ALL MAPS

- 1. PROPERTY BOUNDARIES 1
- 2. NORTH ARROW
- 3, UTM REFERENCES

INT: 3464-75

D



UNITED STATES DEPARTMENT OF THE INTERIOR NATIONAL PARK SERVICE

# NATIONAL REGISTER OF HISTORIC PLACES PROPERTY PHOTOGRAPH FORM

FOR NPS USE ONLY

RECEIVED

DATE ENTERED

SEE INSTRUCTIONS IN HOW TO COMPLETE NATIONAL REGISTER FORMS

TYPE ALL ENTRIES -- ENCLOSE WITH PHOTOGRAPH



#### NAME

HISTORIC

Pioneer Farmhouse

AND/OR COMMON



#### LOCATION

CITY, TOWN

Aleene

\_\_VICINITY OF

COUNTY Little Riverstate Arkansas

#### **PHOTO REFERENCE**

PHOTO CREDIT

Mike Shinn

DATE OF PHOTO

9/77

**NEGATIVE FILED AT** 

Arkansas Historic Preservation Program

#### **IDENTIFICATION**

DESCRIBE VIEW, DIRECTION, ETC. IF DISTRICT, GIVE BUILDING NAME & STREET South Elevation

PHOTO NO.



UNITED STATES DEPARTMENT OF THE INTERIOR NATIONAL PARK SERVICE

## NATIONAL REGISTER OF HISTORIC PLACES PROPERTY PHOTOGRAPH FORM

FOR NPS USE ONLY

RECEIVED

DATE ENTERED

### SEE INSTRUCTIONS IN HOW TO COMPLETE NATIONAL REGISTER FORMS TYPE ALL ENTRIES -- ENCLOSE WITH PHOTOGRAPH

I NAME

HISTORIC

Pioneer Farmhouse

Z LO

LOCATION

CITY. TOWN Aleene

\_\_\_VICINITY OF

county Little Rivertate Arkansas

100

#### **PHOTO REFERENCE**

PHOTO CREDIT Mike Shinn

DATE OF PHOTO 9/77

**NEGATIVE FILED AT** 

Arkansas Historic Preservation Program




#### IDENTIFICATION

Describe view, direction, etc. if district, give suitoing name & street West Elevation


PHOTO NO.

2



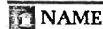
UNITED STATES DEPARTMENT OF THE INTERIOR NATIONAL PARK SERVICE

### NATIONAL REGISTER OF HISTORIC PLACES PROPERTY PHOTOGRAPH FORM



SEE INSTRUCTIONS IN HOW TO COMPLETE NATIONAL REGISTER FORMS

TYPE ALL ENTRIES -- ENCLOSE WITH PHOTOGRAPH



HISTORIC

Pioneer Farmhouse

AND/OR COMMON



#### **LOCATION**

CITY, TOWN

Alleene

\_\_\_\_VICINITY OF

COUNTY Little Rive PTATE Arkansas

#### 5

#### PHOTO REFERENCE

PHOTO CREDIT

Mike Shinn

DATE OF PHOTO


NEGATIVE FILED AT Arkansas Historian Preservation Program

#### **IDENTIFICATION**

DESCRIBE VIEW, DIRECTION, ETC. IF DISTRICT, GIVE BUILDING NAME & STREET

PROTO NO.

North and West Elevations



UNITED STATES DEPARTMENT OF THE INTERIOR NATIONAL PARK SERVICE

### NATIONAL REGISTER OF HISTORIC PLACES PROPERTY PHOTOGRAPH FORM

FOR NPS USE ONLY	٠			
RECEIVED				,
A CONTRACTOR				
DATE ENTERED			•	

SEE INSTRUCTIONS IN HOW TO COMPLETE NATIONAL REGISTER FORMS

TYPE ALL ENTRIES -- ENCLOSE WITH PHOTOGRAPH

NAME

HISTORIC

Pioneer Farmhouse

AND/OR COMMON

IOCATION 2

CITY, TOWN

Alleene

\_\_\_VICINITY OF

COUNTY Little River Arkansas

THOTO REFERENCE

PHOTO CREDIT Mike Shinn

**DATE OF PHOTO** 9/77

**NEGATIVE FILED AT** 

Arkansas Historic Preservation Program


IDENTIFICATION

bescribe view. Direction. etc. if district, give building NAME & STREET

East and North Elevations as seen from
the northeast

РНОТО НО.

4



UNITED STATES DEPARTMENT OF THE INTERIOR NATIONAL PARK SERVICE

# NATIONAL REGISTER OF HISTORIC PLACES PROPERTY PHOTOGRAPH FORM

FOR NPS	USE ONLY	 Maria	
RECEIVE	<b>,</b>		
DATE EN			

SEE INSTRUCTIONS IN HOW TO COMPLETE NATIONAL REGISTER FORM	S
TYPE ALL ENTRIES ENCLOSE WITH PHOTOGRAPH	

1 NAME

HISTORIC

Pioneer Farmhouse

AND/OR COMMON

LOCATION

CITY, TOWN

Alleene

\_\_\_\_VICINITY OF

COUNTY

Little River

Arkansas

7 PHOTO REFERENCE

PHOTO CREDIT

Mike Shinn

DATE OF PHOTO 9/77

NEGATIVE FILED AT

Arkansas Historic Preservation Program

IDENTIFICATION

DESCRIBE VIEW, DIRECTION, ETC. IF DISTRICT, GIVE BUILDING NAME & STREET

Joinery - South Elevation

РНОТО NO.

5

INT: 2983-75