NPS Form 10-900 (Rev. 8-86)

United States Department of the Interior National Park Service

NATIONAL REGISTER OF HISTORIC PLACES

REGISTRATION FORM	
1. Name of Property	
historic name: New Blaine School	
other name/site number: N/A	
2. Location	
street & number: <u>Intersection of State Route 22</u>	& Spring Road
	not for publication: N/A
city/town: New Blaine	vicinity: X
state: AR county: Logan code:	AR 083 zip code: <u>72851</u>
3. Classification ====================================	
Category of Property: <u>Building</u>	
Number of Resources within Property:	
Contributing Noncontributing	
buildingssitesstructuresobjects0 Total	
Number of contributing resources previously lis Register: N/A	ted in the National
Name of related multiple property listing: N/A	

		essessessessessessessessessessessessess			
As the desof 1986, a request for standards Historic 1 set forth	signated aut as amended, or determina for registe Places and m in 36 CFR B	chority under the I hereby certifution of eligibitering properties neets the procedurate 60. In my	e Nation y that in lity mee in the lural and opinion	nal Historic Presentation of the Line of the Mational Register of the Property X the Property X teria. See	rvation Act on ion of uirements meets
	um	Bysna Ing Official		6-29-9	2
Signature	certifyi	ngdfficial		Date	
		eservation Progracy and bureau	am		
		coperty mee See continua		does not meet the	National
Signature	of comments	ing or other off	icial	Date	
5. National State of the National State of t	certify that see continuational Regist See continuational Regist See continuational Regist conal Regist conal Regist conal Regist conal Regist	at this property ational Register ation sheet. ble for the cer ation sheet.	on :=======: : : : :		
othe	r (explain)				
-			S	ignature of Keeper	Date of Action
6. Function	on or Use				
Historic:	Education				
Current :	Commerce		Sub:	Department Store	

7. Description
Architectural Classification:
Other: Plain Traditional
Craftsman
Other Description: N/A
Materials: foundation Stone roof Asphalt walls Stone other
Describe present and historic physical appearance. X See continuation sheet.
8. Statement of Significance
Applicable National Register Criteria:
Criteria Considerations (Exceptions): N/A
Areas of Significance: Architecture
Period(s) of Significance: c. 1925
Significant Dates: N/A
Significant Person(s): N/A
Cultural Affiliation: N/A
Architect/Builder: Unknown
State significance of property, and justify criteria, criteria considerations, and areas and periods of significance noted above. X See continuation sheet.

	9. Major Bibliographical References
Ò	
	X See continuation sheet.
	Previous documentation on file (NPS):
	<pre>preliminary determination of individual listing (36 CFR 67) has been requested. previously listed in the National Register previously determined eligible by the National Register designated a National Historic Landmark recorded by Historic American Buildings Survey # recorded by Historic American Engineering Record #</pre>
	Primary Location of Additional Data:
	_ State historic preservation office _ Other state agency _ Federal agency _ Local government _ University _ Other Specify Repository:
	10. Geographical Data Acreage of Property: Less than one UTM References: Zone Easting Northing Zone Easting Northing A 15 461670 3904520 B C D
	See continuation sheet.
	Verbal Boundary Description: See continuation sheet. Beginning at a point approximately 100 feet southwest of the front, or western, elevation on the northern curbline of Spring Road, proceed north (approximately 25 feet west of the front elevation) 300 feet. Then proceed east 150 feet. Then proceed south approximately 300 feet to the northern curbline of Spring Road. Then proceed west to the point of beginning.
	Boundary Justification: See continuation sheet.
Û	This boundary includes all of the property historically associated with this resource that retains its integrity.

11. Form Prepared By
Name/Title: Ken Story, National Register Coordinator
Organization: Arkansas Historic Preservation Program Date: 06/26/92
Street & Number: 225 E. Markham, Suite 300 Telephone: (501) 324-9346

City or Town: Little Rock

State: AR ZIP: 72201

National Register of Historic Places Continuation Sheet

Section number Page1_	Section	number	7	Page	_1
-----------------------	---------	--------	---	------	----

Summary

The New Blaine School is a single-story, stone masonry school building designed in a Plain Traditional style of construction with minimal Craftsman-style influences that prefigures the style of building that would later become popular with the Works Progress Administration in the 1930's. The plan is essentially "T"-shaped, with the large, gable roof section terminated at its southern end by a perpendicular, gable-on-hip section. Four brick chimneys rise through the roof at various points, though three are placed adjacent to exterior walls, and the other rises through the roof near the main gable peak. The composition shingle roof and cut stone walls are supported by a continuous stone foundation.

Elaboration

The New Blaine School is a single-story, stone masonry school building designed in a Plain Traditional style of construction with minimal Craftsman-style influences that prefigures the style of building that would later become popular with the Works Progress Administration in the 1930's. The plan is essentially "T"-shaped, with the large, gable roof section terminated at its southern end by a perpendicular, gable-on-hip section. Four brick chimneys rise through the roof at various points, though three are placed adjacent to exterior walls, and the other rises through the roof near the main gable peak. The composition shingle roof and cut stone walls are supported by a continuous stone foundation.

The western or front elevation is composed of the projecting end of the gable-on-hip section to the south and side gable wall to the north. The side gable wall is punctuated with a central, double-leaf entry and pedimented porch that are flanked by two symmetrical banks of six windows each. The flared porch columns are supported upon stone piers, and the roof above is accented by two blind triangular dormers. The projecting end at the south is fenestrated with a central bank of six windows. The eastern elevation opposite is virtually identical, the only exception being the substitution of a pair of windows for the entrance on the opposite side and the fact that the decrease in grade allows for a bank of basement windows on this elevation.

The northern elevation features weatherboarding in the pediment and a single-leaf door placed just to the west of center below. Two one-over-one sash windows are placed to the west of the door; otherwise the elevation is blank. The southern elevation is symmetrical and centered around a central double-leaf entry flanked by half-sidelights and a transom. A bank of three windows lights the wall to either side. Like the western elevation, the pedimented porch roof is supported upon flared wooden columns that in turn rest upon stone piers and a concrete porch deck.

National Register of Historic Places Continuation Sheet

Section number7 P	age _	2
-------------------	-------	---

The exterior details of note are limited to the decorative wood brackets beneath the eaves on the northern gable end and the porches.

The interior retains an abundance of original detail in spite of the conversion of the building from a school to a general store. The pressed tin ceiling, the stained plank floors, virtually all of the original interior window and door trim, and even the original stage and proscenium remain.

The principal alteration to the New Blaine School has been the replacement of all the original wood windows with more recent horizontal aluminum windows.

National Register of Historic Places Continuation Sheet

Section	number	8	Page	1

Summary

The New Blaine School is significant locally under Criterion C as the earliest documented example in this area of a school constructed in the style that synthesized characteristics of the Plain Traditional style with Craftsman-style influences. This synthesis became popular throughout Arkansas during the Depression that followed, particularly for schools constructed by the Works Progress Administration; and yet, few examples of this style with a pre-Depression construction date are found. The New Blaine School is significant not only as one of the earliest known examples, but as one of the few constructed with cut stone blocks.

Elaboration

The community of New Blaine, located just to the south of the Arkansas River in a rural section of Logan County in western Arkansas, existed as such since before the Civil War. It was primarily a farming community, as it remains today, the chief crop being cotton, though the local farmers gradually diversified crop production. There was sufficient community spirit and activity to warrant the construction of the Elizabeth Lodge 215 F & A M (NR-Listed 05/04/76), which served as a meeting hall, a community center and a funeral parlor.

The new school at New Blaine was constructed in 1925 by Aaron Burr Moore to replace the earlier schoolhouse. He directed virtually all of the construction himself, the only exception being the hiring of a Jinks L. Coffman of Paris, Arkansas (located approximately twenty miles to the west) to complete all of the interior plaster work. The building is somewhat remarkable as it pre-dates by at least five years the gable-on-hip schools that were so popular with the Works Progress Administration, one of the federal agencies founded during the presidency of Franklin Delano Roosevelt that hired unemployed young men (and women) to carry out a variety of public works construction projects throughout the state during the period between 1933 and World War II. The source of this design has not survived, though the building is constructed of the native sandstone found in abundance throughout the ridges to the south of New Blaine.

The New Blaine School is eligible under Criterion C with local significance as not only the best example of this gable-on-hip school type in eastern Logan County, but also one of the earliest known examples of this type to have ever existed prior to the Depression.

National Register of Historic Places Continuation Sheet

Section	number	9	Page	_1
---------	--------	---	------	----


Bibliography

Deed Records, Logan County Courthouse, Paris, Arkansas.

Goodspeeds' Biographical and Historical Memoirs of Western Arkansas, (Chicago and Nashville, 1891), pp. 322-336.

Interview with Mary Gehring; March, 1990.

Tax Records, Logan County Courthouse, Paris, Arkansas.



New BLAINE POWOL VEW BLAINE, LOGAN CO. ARKAINSAS PHOTOGICAPHED BY B. LINDSEY. ALLEN MARCH, 1940 NEGATIVE ON FILE AT AHAP VIEW FROM NORTH



NEW BLAINE SCHOOL.

NEW BLAINE, dorn Co., HEKMSOS

PHOTOGRAPHED BY B. dinuser- Accen

WARRY, 1870

NEGATIVE ON FILE AT AHAD

VIEW FROM EAST



NEW GLAINE VENDOL


NEW BLAINE, ARKAINSAS

PHOTOGRANDIED BY B. LINDSEY- ALLEN

WARROW, 1980

NERATIVE ON THE AT AHOP

VIEW FROM VOUTH



NEW BLAINE VONOOL


NEW BLAINE, ARKAINSAS

PHOTO RRAPHED BY B. LINDSEY- ALLEN

MARCH, 1990

NEGATIVE ON FILE AT AHAP

VIEW FROM WEST



NEW BLAINE JENOOL


NEW BLAINE, ARKINSAS

PHOTOGRAPHED BY B. AINDSEY-ALLEN

NARCH, 1990

NERATIVE ON FILE AT AHAP

INTERIOR VIEW



Mostographed by Bestora Lindson-Allen
Negative on File of AHPP 1, Ew of Cosement window

