United States Department of the Interior National Park Service

NC Listed: 10-04-02

Registration Form

This form is for use in nominating or requesting determinations for individual properties and districts. See instructions in How to Complete the National Register of Historic Places Registration Form (National Register Bulletin 16A). Complete each item by marking "x" in the appropriate box or by entering the information requested. If an item does not apply to the property being documented, enter "N/A" for "not applicable." For functions, architectural classification, materials, and areas of significance, enter only categories and subcategories from the instructions. Place additional entries and narrative items on continuation sheets (NPS Form 10-900a). Use a typewriter, word processor, or computer, to complete all items.

| istoric name Wabbaseka Method | ist Episcopal Churc | ch, South | | | | |
|---|------------------------|----------------------|------------------|--------------|------------|----------------|
| ther names/site number Wabbas | seka United Method | list Church (Current | Name) | | | |
| . Location | | | | | | |
| treet & number U.S. Highway 79 | | | | | not for p | oublication |
| ity or town Wabbaseka | | | | | | icinity |
| tate Arkansas cod | e AR county | y Jefferson | code | 069 | zip code | 72175 |
| . State/Federal Agency Certification | on | | | | | |
| Catacola | thus | 8/1 | 3/12 | | | 1 |
| Signature of certifying official/Title Arkansas Historic Preservation State or Federal agency and bureau In my opinion, the property meets comments.) | | | See Continuation | n sheet for | additional | |
| Arkansas Historic Preservation State or Federal agency and bureau In my opinion, the property meets comments.) Signature of certifying official/Title | | Date Date | See Continuation | n sheet for | additional | |
| Arkansas Historic Preservation State or Federal agency and bureau In my opinion, the property meets comments.) | does not meet the Nati | | See Continuation | n sheet for | additional | |
| Arkansas Historic Preservation State or Federal agency and bureau In my opinion, the property meets comments.) Signature of certifying official/Title State or Federal agency and bureau | does not meet the Nati | Date | See Continuation | on sheet for | additional | Date of Action |

| Wabbaseka Methodist Episcopal Church, South Name of Property | | Jefferson County, Arkansas County and State | | | |
|--|---|--|-------------------------|------------|--|
| 5. Classification | | | | | |
| ek as many boxes as apply) | Category of Property (Check only one box) | Number of Resources (Do not include previously lis | | | |
| private public-local | building(s) | Contributing | Noncontributing | | |
| public-State | site | 1 | 0 | buildings | |
| public-Federal | structure | 0 | 0 | sites | |
| | object object | 0 | 0 | structures | |
| | | 0 | 0 | objects | |
| | | 1 | 0 | Total | |
| Name of related multiple p (Enter "N/A" if property is not part | | Number of Contribution in the National Register | ng resources previously | listed | |
| N/A | | N/A | _ | | |
| 6. Function or Use | | | | | |
| Historic Functions (Enter categories from instructions) | j | Current Functions (Enter categories from instruc | ctions) | | |
| RELIGION: Religious Faci | | RELIGION: Religious Facility | | | |
| | | | | | |
| | | | | | |
| | | | | | |
| | | | | | |
| | | | • | | |
| | | | | | |
| 7. Description | | | | | |
| Architectural Classificatio | | Materials (Enter categories from instruc | rtione) | | |
| | 3) | Materials (Enter categories from instruction BRICK | itions) | | |
| Architectural Classificatio (Enter categories from instructions | 3) | (Enter categories from instruc | itions) | | |
| Architectural Classificatio (Enter categories from instructions | 3) | (Enter categories from instruction BRICK | | | |

Narrative Description (Describe the historic and current condition of the property on one or more continuation sheets.)

| | - | - | _ | | - J |
|--------|---|-----|-----|---|-----|
| | | | | _ | _ |
| County | | A C | 6-0 | - | |
| | | | | | |

| 8. Statement of Significance | |
|--|---|
| pplicable National Register Criteria rk "x" in one or more boxes for the criteria qualifying the property for National Register listing.) | Levels of Significance (local, state, national) Local |
| A Property is associated with events that have made a significant contribution to the broad patterns of our history. | Areas of Significance (Enter categories from instructions) Architecture |
| ☐ B Property is associated with the lives of persons significant in our past. | |
| C Property embodies the distinctive characteristics | |
| of a type, period, or method of construction or represents the work of a master, or possesses high artistic values, or represents a significant and distinguishable entity whose components lack individual distinction. | Period of Significance |
| marvidus distinction. | 1925 |
| D Property has yielded, or is likely to yield, information important in prehistory or history. | |
| Criteria Considerations (Mark "x" in all the boxes that apply.) | Significant Dates |
| Property is: | 1925 |
| A owned by a religious institution or used for religious purposes. | |
| | Significant Person (Complete if Criterion B is marked) |
| ☐ B removed from its original location. | N/A |
| C. birthplace or grave of a historical figure of outstanding importance. | Cultural Affiliation (Complete if Criterion D is marked) |
| D a cemetery. | N/A |
| ☐ E a reconstructed building, object, or structure. | |
| ☐ F a commemorative property | Architect/Builder |
| G less than 50 years of age or achieved significance | Architecobunder |
| within the past 50 years. | Unknown |
| Narrative Statement of Significance (Explain the significance of the property on one or more continuation sheets.) | |
| 9. Major Bibliographical References | |
| Bibliography (Cite the books, articles, and other sources used in preparing this form on one | or more continuation sheets.) |
| Previous documentation on file (NPS): | Primary location of additional data: |
| preliminary determination of individual listing (36 | State Historic Preservation Office |
| CFR 67) has been requested previously listed in the National Register | Other State Agency Federal Agency |
| Previously determined eligible by the National | Local Government |
| Register | University |
| designated a National Historic Landmark | Other |
| recorded by Historic American Buildings Survey | Name of repository: |

| Wabbaseka Methodist E | piscopal Church, South | _ Jef | ferson County, Arkansas | |
|--|--|---------------------------------------|-------------------------|-------------|
| Name of Property | | Cou | inty and State | |
| 0. Geographical Data | ı | · · · · · · · · · · · · · · · · · · · | | |
| reage of Proporty | Less than 1 acre | | | |
| reage of Property | Less than 1 acre | | | |
| JTM References | | | | |
| Place additional UTM referen | nces on a continuation sheet.) | | | |
| 15 610560 | 3802527 | 3 | | |
| Zone Easting | Northing | | Zone Easting | Northing |
| | | 4 | | |
| | | | See continuation sheet | |
| Beginning at the SE of 5th p.m. thence W | ne property on a continuation sheet.) E corner of the NE ½ of Sect. Eight Yest 6.70 chins, thence South 41 ¾ | degrees West 1.25 d | chins, thence North 46 | 5 ¾ degrees |
| | ence Northeasterly parallel with R | | | |
| 50 feet to point of be | eginning, thence North 36 1/3 deg | grees East 209 feet, th | nence North 52 2/3 de | grees West |
| | th 36 1/3 degrees West 209 feet, t | | | |
| peginning. | - | | | |
| Boundary Justification | | | | |
| | were selected on a continuation sheet.) | | | |
| The boundary include | des all land associated with the bu | ilding. | | |
| 11. Form Prepared By | у | | | |
| | Michael Dans and Zan Codens AID | D. | | |
| | Mitchell, Pastor and Zac Cothren, AHP | | ate April 23, 2002 | |
| | aseka United Methodist Church | | | |
| | 702 West 37 th | telepho | | (02 |
| city or town Pine B | luff | state AR | zip code 710 | 503 |
| Additional Documents | | | | |
| Submit the following items w | ith the completed form: | | | |
| Continuation Sheets | | | | |
| | | | | |
| Maps A USGS man | (7.5 or 15 minute series) indicating the p | property's location | | |
| A COOS map | (1.5 of 15 minute series) materials are p | stoperty a recurrent | | |
| A Sketch map | for historic districts and properties having | ng large acreage or nume | erous resources. | |
| Photographs | | | | |
| roroe. ahiio | | | | |
| Representative | black and white photographs of the pr | roperty. | | |
| Additional items | | | | |
| (Check with the SHPO or FP | O for any additional items.) | | | |
| Property Owner | • | | | |
| (Complete this item at the re- | quest of SHPO or FPO.) | | | |
| | | | | |
| name | | | tolombono | |
| et & number | | | telephone | |
| city or town | | state | zip code | |

Estimated Burden Statement: Public reporting burden for this form is estimated to average 18.1 hours per response including time for reviewing instructions, gathering and maintaining data, and completing and reviewing the form. Direct comments regarding this burden estimate or any aspect of this form to the Chief, Administrative Services Division, National Park Service, P. O. Box 37127, Washington, DC 20013-7127; and the Office of Management and Budget, Paperwork Reductions Projects (1024-0018), Washington, DC 20303.

County and State

United States Department of the Interior National Park Service

National Register of Historic Places Continuation Sheet

| Section number 7 Page 1 | Section number | 7 | Page | 1 | |
|-------------------------|----------------|---|------|---|--|
|-------------------------|----------------|---|------|---|--|

SUMMARY

Wabbaseka Methodist Episcopal Church South, presently known as Wabbaseka United Methodist Church, located on U. S. Highway 79 in Wabbaseka, Arkansas, is a single story with basement, brick masonry church building designed in the 20th Century Classical Revival Style. The form of the front (south elevation) of the church differs from the remainder of the building in that it presents a parapet wall above the entablature, concealing the gabled shingled roof behind it, which caps the entire church. Wing walls set back from the front of the church building terminate the parapet with the hipped roof visible from that point rearward; roof terminations at the rear are hipped. There is an addition at the rear of the original building that, although visually compatible does not attempt to be imitative of a particular style. The basement was originally fenestrated by four-over-four double-hung windows, but in an attempt to protect the basement from flooding, the lower four panes were removed from all but three basement windows.

CLABORATION

Wabbaseka Methodist Episcopal Church, South (Wabbaseka United Methodist Church), in Wabbaseka, Arkansas is a single story with basement, brick masonry church building designed in the Classical Revival style. The "T" shaped building is capped by a gray composition shingled roof, which is concealed at the front by a parapet wall. The parapet is capped at the top with what appears to be a plastered masonry coping.

South Elevation (Facade)

The church vestibule fronts on U. S. Highway 79, and is entered through a pair of wood doors at the top of a raised foundation expressed by the application of a plaster base over the masonry. A glazed keyed round masonry arch sits atop the doors. A pair of Tuscan pilasters supports an applied plaster entablature and pediment frames the inset entrance. Narrow stained glass windows flank the inset entrance on both the east and west. A dated concrete cornerstone is located just above the plaster base on the eastern corner of the front of the building.

East Elevation

The parapet at the front of the building continues on the south end of this side, but terminates as a wing wall perpendicular to this face of the building. The south end of the elevation contains one one-over-one stained glass double-hung window serving the vestibule. Three more stained glass one-over-one windows are located to serve the sanctuary which is raised several risers above the level of the vestibule.

The building then projects east with a hipped roof covered wing fenestrated on the south facing side by an ight-over-eight double hung window. Two additional windows serve the east side of the projection with a nal eight-over-eight window facing north. A final fenestration in the form of an eight-over-eight window is located on the main body of the building near the back. A total of eight four-pane stationary windows provide light to the building's basement.

County and State

United States Department of the Interior

National Park Service

National Register of Historic Places Continuation Sheet

| occuon number | Section number | 7 | Page | 2 | |
|---------------|----------------|---|------|---|--|
|---------------|----------------|---|------|---|--|

North Elevation

The back of the building faces north and is fenestrated by four windows on the main elevation of the building. The two middle windows are two-over-two stained glass double hung windows while the eastern and westernmost windows are each of eight-over-eight pane configurations. Three of the four basement windows located on the elevation are original and feature a four-over-four pane configuration. The other basement window has been removed and replaced with plywood.

West Elevation

The west elevation mirrors the east elevation with the exception of a small addition that has been added to the building on the northwest corner of the building. The addition is constructed with concrete blocks with a single leaf door located on its east facing side. Moving from the back of the building, the church is fenestrated by an eight-over-eight double-hung window. A wing projects west from the building and features our windows. The north-facing wall of the wing had its window removed when the addition was completed and is now infilled with plywood. The other three openings retain original eight-over-eight double-hung windows. Returning to the main body of the church, the building is fenestrated by three fairly large stained glass windows. A final one-over-one stained glass double-hung window provides sunlight to the vestibule on the south corner of the elevation. Seven four-pane windows are located at ground level to light the basement.

Interior

The interior of the church is comprised of the original plaster walls, woodwork and a pressed tin ceiling. The pews of the church are also original to the building. Stained glass replaced the original windowpanes, but the actual window frame is still intact. A curved plaster altar, capped with a communion rail precedes the pulpit. A raised choir loft with flanking anterooms completes the nave. The additional room on each side of the building serves as a Sunday School Room. The basement of the building has additional Sunday School rooms, a kitchen and an open area for fellowship. Plaster walls and a pressed tin ceiling can be found in the basement.

Name of Property

United States Department of the Interior

National Park Service

National Register of Historic Places Continuation Sheet

| Section number | 8 | Page | 1 | |
|----------------|---|------|---|--|

Summary

The Wabbaseka Methodist Episcopal Church, South is being nominated to the National Register of Historic Places under Criterion C with local significance as the best example of 20th Century Classical Revival architecture in Wabbaseka, Jefferson County, Arkansas. It is also being nominated under Criteria Consideration A, religious properties that achieve significance through their design and not for religious merit.

Elaboration

Soon after the close of the Civil War, Mr. John Jones came to the area known today as Wabbaseka, Arkansas. Mr. Jones was from Alabama and he settled on the Wabbaseka Bayou. Mr. Jones had one child, Lucy, who married her cousin Capt. N.T. Roberts and at her death, Capt. Roberts inherited all the land on which Wabbaseka is now built.

The first known religious service to be held was a protracted meeting held in the old Furr schoolhouse located about one mile south of the present-day town. The preacher for the occasion was a bright lawyer named Charles Brinkley who had become a Methodist minister. Rev. Brinkley resided in nearby DeWitt. Some time later, another Methodist minister, Dr. Withers held a meeting under a brush arbor near the same school building.

The congregation of the present day Wabbaseka United Methodist Church was originally formed in 1870 at Flat Bayou, because of the prohibition of building a church within three miles of a community or town that sold whiskey. The church was officially named Flat Bayou Methodist Episcopal Church, South but was referred to by locals as the Flat Bayou Church.

The Cotton Belt Railway (presently the Union Pacific Railroad) completed a bridge across the Arkansas River at Rob Roy, Arkansas in June 1883. That was the beginning of train service through Wabbaseka. Capt. Roberts and his brother Mr. Charles Roberts had donated a large amount of land to the railroad and they organized a train station in Wabbaseka. The depot was originally housed in a railroad boxcar. Because of the railroad, the town began to grow and soon there were several cabins and two small stores but no church or school was built until later.

In 1888 Mr. Isom C. O'Neal built a large frame store building and put in a complete of general merchandise. Gradually other settlers arrived in Wabbaseka and a need for a church and school became priority. Capt. Roberts donated an acre of land for a church site and other citizens contributed money. In the summer of a small but substantial frame building was erected and a church was organized. The first minister for whom any records exist was Rev. G.W. Mathews, who was from Virginia. Services were held once a month in the beginning. Squire R. J. Watkins organized a Sunday School but it struggled for a while and eventually was closed.

| W | abbaseka | Methodist | Episcopal | Church, | South |
|---|----------|-----------|------------------|---------|-------|
| _ | | | | | |

Name of Property

Jefferson County, Arkansas

County and State

United States Department of the Interior

National Park Service

National Register of Historic Places Continuation Sheet

| 20011011 110111001 | Section number | 8 | Page | 2 | |
|--------------------|----------------|---|------|---|--|
|--------------------|----------------|---|------|---|--|

In 1909, Mrs. O'Neal and Miss Willie K. Hocker, designer of the Arkansas State Flag, decided to revive the Sunday School program for the church. They canvassed the entire town and invited everyone to come. Many of the invited showed up and the Sunday School was revived with Capt John Weedon being appointed superintendent and Mr. W.H. Townsend, a local business man was elected secretary. The Sunday School program never again lapsed and is still meeting although the present day membership is considerably smaller.

In 1925 the present building (Wabbaseka United Methodist Church) was built on the same plot of land in Wabbaseka that was donated by Captain Nathaniel Terry Roberts. The new church was re-named Wabbaseka M.E. Church, South. In 1939 The Methodist Protestant Church, The Methodist Episcopal Church and The Methodist Episcopal Church, South merged to form The Methodist Church.

Wabbaseka M.E. Church, South was party to this merger and became the Wabbaseka Methodist Church until another merger took place in 1968 creating The United Methodist Church of which Wabbaseka Methodist became a member and remains so to this day. The congregation of the Wabbaseka United Methodist Church still meets in that same building erected in 1925. The cornerstone of the building reads "Wabbaseka M.E. Church, South".

The church's most renowned member was Miss. Willie K. Hocker who was the designer of the state flag for the State of Arkansas. Miss Hocker lived directly behind the site of the present church and was an active member and Sunday School teacher in the church. A photograph of Miss Hocker with a brief biography and statement of her accomplishments hangs next to an Arkansas State Flag to greet worshipers as they enter the building.

Statement of Significance

The Wabbaseka Methodist Episcopal Church, South is being nominated to the National Register of Historic Places under Criterion C with local significance as the best example of 20th Century Classical Revival architecture in its area of Wabbaseka, Jefferson County, Arkansas. It is also being nominated under Criteria Consideration A: religious properties.

| 1 | Wabbaseka | Methodist | Episcopal | Church, | South |
|---|-----------|-----------|------------------|---------|-------|
| - | | | | | |

Name of Property

Jefferson County, Arkansas

County and State

United States Department of the Interior

National Park Service

National Register of Historic Places Continuation Sheet

| Section number | 9 | Page | 1 | |
|----------------|---|-------|---|--|
| Section number | - | 1 450 | - | |

Bibliography

Letter from Mrs. L.G. Garrett to Rev. Bauthle (this is a handwritten document and hard to tell the exact spelling of the recipient's name)

"A Brief History of the Wabbaseka Sunday School" - Mrs. W.W. West and Miss Willie K. Hocker

"History of the Methodist Church in the Altheimer Area", 1991, Joe Simpson


"Willie K. Hocker's History of the Wabbaseka Methodist Church's Sunday School" Edited by James W. Leslie - Jefferson County Historical Quarterly, Vol. 12 - No. 1, 1985.

"History of the Wabbaseka Methodist Church" - Misc. Notes compiled from church records with various dates and names. This is a handwritten document and it is not possible to tell who transcribed it from the original records.

"History 2000 The Arkansas Area Untied Methodist Church" - Memo to local church historians, chairpersons of Administrative Board and Pastors from the Arkansas Area office of the United Methodist Church.

Misc. Deed and Property Records recorded in Jefferson County Court House

Tom Hedgepeth, Architect- Technical advice




Li Wabbascher Methodist

Liter Colore Co. Methodist

Liter Colore

Liter 1 0 V




The force to the court of the property of the state of the court of th Verteuros



Jetherson a Method 3+ " prince of a contract of the contract o



7. All Continue Continues of the State Continues of AR Episcopa! Cast



Encesche Methodist Episope

Wabbaseka Methodist Episcopal church, South Wabbaseka, Jefferson Co., AR UTM: 15/610560/3802527

