		-NR-	09/16	183	p. 10-31-84	0018
United Sta National Pa	ates Department ark Service	t of the Mitern	The second s		r NPS use only	
Invento See instructio	al Register ory—Nomin ons in How to Complete as—complete applicable	nation Fo	rm		ceived te entered	
1. Nan	ne			A.		
historic L	uster Urban Farms Luster-Atchiso					
	ation					
street & numbe	er 487 North Cen	tral Avenue		N,	∕A_ not for publica	tion
city, town	Batesville	N/A_ vicir	nity of			
state Arkan	sas	code 05	county Inde	ependence	code	63
3. Clas	ssification		da al	Si a T	an a	
Category district building(s) structure site object	Ownership public private both Public Acquisition in process being considered N/A	Status <u>X</u> occupied unoccup work in p Accessible X yes: rest d no	d bied progress tricted	agent Use agriculture commercial educational entertainment government industrial military	museum park X private res religious scientific transporta other:	
4. Owi	ner of Prop	erty				
name Mr	s. Winnie Atchiso	n				
	r 487 North Cen	tral Avenue				
street & numbe						
city, town	Batesville	<u>N/A</u> vicin	A REAL PROPERTY AND A REAL	state	AR 72501	
city, town	Batesville ation of Le	gal Desc	ription		AR /2501	
city, town 5. Loc	ation of Le pistry of deeds, etc.	gal Desc Independence (ription		AR 72501	
city, town 5. LOC courthouse, reg street & numbe	ation of Le gistry of deeds, etc. r 192 East Mair	gal Desc Independence (ription			
city, town 5. LOC courthouse, reg street & numbe city,	ation of Le gistry of deeds, etc. , 192 East Main atesville	gal Desc Independence (n Street	county Courthe	Duse state	AR 72501	
city, town 5. LOC courthouse, reg street & numbe city, B 6. Rep	ation of Le gistry of deeds, etc. r 192 East Mair	gal Desc Independence (n Street	county Courthe	Duse state		
city, town 5. LOC courthouse, reg street & numbe city,	ation of Le gistry of deeds, etc. , 192 East Main atesville	gal Desc Independence (n Street n in Exist	ting Sur	Duse state	AR	<u>X</u>
city, town 5. Loc courthouse, reg street & numbe city. 6. Rep N/A	ation of Le gistry of deeds, etc. , 192 East Main atesville	gal Desc Independence (n Street n in Exist	county Courth County Courth ting Surv as this property be	ouse state Veys een determined et	AR	
city, town 5. LOC courthouse, reg street & numbe city, 6. Rep N/A	ation of Le gistry of deeds, etc. , 192 East Main atesville presentatio	gal Desc Independence (n Street n in Exist	county Courth County Courth ting Surv as this property be	ouse state Veys een determined et	AR igible?yes	

7. Desc	ription			
Condition <u>X</u> excellent <u> </u>	deteriorated ruins unexposed	Check one unaitered altered	Check one _X_ original site moved date	

Describe the present and original (if known) physical appearance

SUMMARY

The Luster Urban Farmstead is a 2-story frame I-house constructed for James Asher Luster in 1885 on the northeast corner of Broad and Charles Streets, now North Central Avenue and Charles. After Mr. Luster died in November 1922, his widow Emma Baker Luster continued to live there until her death in January 1954. Their daughter, who had lived there several years with the mother, inherited the house and still resides there. Changes to the house have made only a minor impact on its 19th century appearance. Other structures on the site include a smokehouse of local sandstone, a stone wall, a well, a large barn, and a semi-detached maid's room. This complex of structures on a full block preserves the appearance of a typical 19th century urban farmstead.

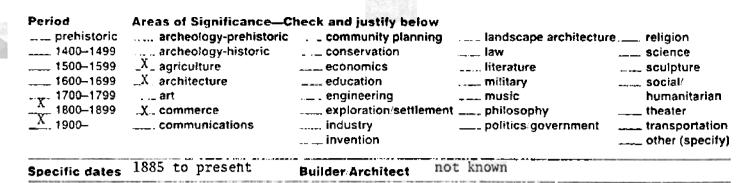
ELABORATION

Tax assessment records show that the Luster house was built in 1885. It is an L-shaped structure with a two-story main block and a one-story rear ell. On the front is a solid cut sandstone foundation, and sandstone piers and steps are found on the rest of the house. A well is located on the porch between the house and the maid's room, which is just beyond the kitchen door on the side of the ell toward the interior of the block. The appearance of this traditional I-house is quite plain, the only decorations being fishscale shingles on the first-story portion of the two-story, portico-like front porch, cornerboards, and decorative window surrounds. The main block and the ell have gable roofs, with a central cross gable on the front to accommodate the porch. The stone wall is of naturally-shaped fieldstone, while the smokehouse is of hand-picked sandstone blocks.

The interior of the house is similarly plain and unpretentious. A simple crown molding is found at the ceiling in all rooms, and wide baseboards, most with decorative lip molding, are at the floor. The four-panel doors are pegged together and are hung with cast iron cathedral hinges. Door and window frames are edged with a simple decorative molding. First floor windows are four over four while the second floor windows are two over two. The remaining fireplace has plain facings and a mantel supported by jigsaw scrollwork brackets. The handmade pine staircase, which has never been painted, rises from the front of the central hall and makes a full turn with two landings.

Although in most ways the house retains its 19th-century appearance, several alterations have been made. Those on the front facade include replacement of the front door with a glass-paned door, probably in the 1920s; installation of a small aluminum canopy on the front porch; and attachment of the original shutters to the siding. Changes on the street facade of the rear ell include construction of a small bathroom addition and a carport. An L-shaped porch facing the interior of the block has been partially enclosed for a bathroom and a bedroom. The most serious alteration was the removal of the rear eight or ten feet of the kitchen by Emma Luster after her husband's death. She felt the kitchen was too large for a woman living alone. Alterations to the interior of the house include walling up the family parlor's fireplace, installing a floor furnace, and sheetrocking some of the rooms (done after a fire damaged some of the interior walls).

8. Significance



Statement of Significance (in one paragraph)

SUMMARY

The Luster Urban Farmstead is the only surviving example in Batesville of a once-wide-spread phenomenon, the urban farmstead of a prosperous farmer and merchant. James Asher Luster was both. The farmstead he began in 1885 consists of a large two story house, a sandstone smokehouse, a well, barn, and semi-detached maid's room; all of which occupy an entire city block. Much of the land is in pasturage. While other urban farmsteads of this magnitude were common in Batesville, none have remained intact. The complex of buildings which comprise the Luster Urban Farmstead is truly remarkable.

ELABORATION

David W. Luster came to Arkansas about 1840 with several family members. He married an Arkansas girl about five years later. Apparently a tenant farmer, this illiterate Tennessean was the first in his family to purchase land in Independence County, buying 120 acres of farmland near Bethesda in 1859. His third child and first son, James Asher Luster, grew up as a farmboy. As David Luster prospered, he bought additional farmland, and son James became his partner by 1874. Even after James moved to town, he continued to ride or drive out to his farms, keeping an eye on the tenants, until his death in 1922, when his estate was valued in excess of \$60,000.

Around the turn of the century he had also become a Main Street businessman, purchasing a store building in 1899, a saloon in 1902, and a hotel in 1904. The three-story Arlington Hotel had partially burned in 1903, and Luster rebuilt the damaged parts and leased the hotel to a manager. Although he purchased the saloon building in 1902, apparently he had already been in business there for awhile, for he was listed as proprietor of a saloon and billiard parlor in the 1898-99 business directory. The 1901 Sanborn map indicates a saloon, billiard parlor, and lunchroom in the building. Some memory of this establishment, now razed, remains with older residents. All of Luster's long-term business interests were within three blocks of his home on the west side of Poke Bayou. Well-known in his day as a prosperous planter and businessman, James Luster made his most lasting contribution to the town in the urban farmstead which he built in 1885.

When he purchased Block 3 of the Charleston Addition in 1884, James Luster was the father of two children by his wife Fannie, whom he married in 1874. After her death, he continued to live there with the children. In 1891 he married 22-year-old Emma Baker. She bore him six children, one of whom, Winnie Davis Luster Atchison, still lives in the home.

NPS Form 10-900-a (3-82)		OMB No. 1024-0018 6 Exp. 10-31-84
United States Department of the National Park Service	Interior	For NPS use only
National Register of H Inventory—Nomination		received date entered
Continuation sheet	Item number 8	Page ¹

It is noteworthy that unlike many other wealthy Independence Countians, James Luster did not move into a stylish new Main Street home as soon as he could afford to. Instead he stayed in his already old-fashioned I-house on his somewhat outmoded urban farmstead in Charleston, now West Side. There he continued to keep the usual farm animals and smoke his own meat in his new stone smokehouse, built between 1901 and 1908. Although the semi-detached room at the back of the house has been called a summer kitchen, it was never used in that way, instead serving as the living quarters for the children's maid, Aunt Ellen, who lived there until her death.

Luster's wife and daughter continued his conservative tradition, making only relatively minor alterations to the house and other buildings. When fire destroyed the original barn about 1940, Mrs. Atchison replaced it with another "just like it" and in the same location. Although in places the stone wall is tumbling down and although the function of the smokehouse and the maid's room has changed to storage, this significant collection of traditional building forms still preserves an almost forgotten part of the cultural landscape, the abbreviated farmstead of a basically rural family, retaining a rural economy within the confines of a town. Outmoded in Batesville by around 1900, the Luster urban farmstead survives in 1982 as a significant reminder of the past.

9. Major Bibliographical References

See continuation sheet.

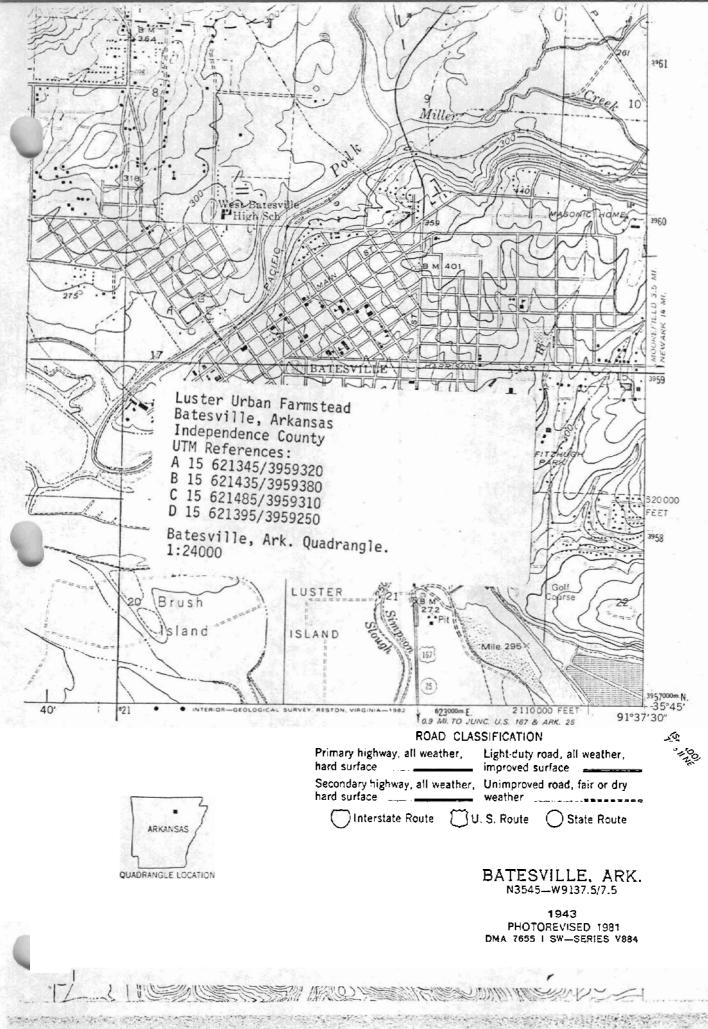
10. Geographical Data					
Acreage of nominated property <u>app. 1</u> Quadrangle name <u>Batesville, Ark</u> . UTM References	Quadrangle scale 1:24000				
$\begin{array}{c c c c c c c c c c c c c c c c c c c $	B 1 5 6 2 1 4 3 5 3 9 5 9 3 8 0 Zone Easting Northing				
$\begin{array}{c c c c c c c c c c c c c c c c c c c $	D 1 5 6 2 1 3 9 5 3 9 5 9 2 5 0 F 1 1 1 1 1 1 1 1 1 1 1 H 1 1 1 1 1 1 1 1				
Verbal boundary description and justification Block 3 of the Charleston Addition to Batesville					
List all states and counties for properties overlapping state N/A code cou	state or county boundaries				
11. Form Prepared By	inty code				
name/titleDiane Tebbetts, ed. by AHPP stafforganizationBatesville Preservation Assn.street & number948 College Avenue	date November 27, 1982 telephone (501) 793-2266				
Batesville city or town	AR 72501 state				
12. State Historic Preserva	ation Officer Certification				
The evaluated significance of this property within the state is:	al				
As the designated State Historic Preservation Officer for the N 665), I hereby nominate this property for inclusion in the Natio according to the criteria and procedures set forth by the Natio	nal Register and certily that it has been evaluated				
State Historic Preservation Officer signature UM(M) 1 title SHPO date 7-25-83					
title SAPO	date 1-21-35				
For NPS use only I hereby certify that this property is included in the Natio	· · · · · · · · · · · · · · · · · · ·				
Keeper of the National Register	date				
Attest:	date				
Chief of Registration	a separatura da seria da manda da mandalecara de contra de la deseria de secondare de la traba da contra de se				

	OMB No. 1024-0018 Exp. 10-31-84
the Interior	For NPS use only
	received date entered
Item number 9	Page 1
•	the Interior f Historic Places tion Form Item number 9

- Atchison, Winnie. Batesville, Arkansas. Interview, 27 October and 9 November, 1982.
- Boyd, Hugh French. "Recollections of Batesville in 1900." <u>Indepen-</u> <u>dence County Chronicle</u> vol. 4 no. 1 (October 1962).
- Independence County, Arkansas, Circuit Court Records, Deed Books, Marriage Records, Records of Wills and Inventories, and Real Estate Tax Books. Independence County Courthouse. Batesville, Arkansas
- Morrow, John P. "Batesville's Arlington Hotel." <u>Independence County</u> <u>Chronicle</u> vol. 7 no. 4 (July 1966).
- McGinnis, A. C. "Business, Profession and Trade Directory of 1898-99." <u>Independence County Chronicle</u> vol. 10 no. 2 (January 1969).
- Powell, Wilson. "Independence Lodge No. 4 and the I. O. O. F. Home." <u>Independence County Chronicle</u> vol. 8 no. 3 (April 1967).

Sanborn Map Company. Fire Insurance Maps of Batesville, Arkansas. Pelham, N. Y. Maps for 1901, 1908, 1914, and 1923.

Seventh, Eighth, and Ninth Censuses of the United States. Manuscript on microfilm. Arkansas College Library, Batesville, Arkansas.





and the second second states where a second



Viewed from the Southwest


Luster Urban Farmstead Batesville, Arkansas Sarah Brown, photographer November, 1982 Negative on file at AHPP Barn





Luster Urban Farmstead Batesville, Arkansas Sarah Brown, photographer November, 1982 Negative on file at AHPP

Viewed from the Northeast



Luster Urban Farmstead Batesville, Arkansas Sarah Brown, photographer November, 1982 Negative on file at AHPP


Viewed from the North





Viewed from the Southeast


Luster Urban Farmstead Batesville, Arkansas Sarah Brown, photographer November, 1982 Negative on file at AHPP






Viewed from the West

Luster Urban Farmstead Batesville, Arkansas Sarah Brown, photographer November, 1982 Negative on file at AHPP






Luster Urban Farmstead Batesville, Arkansas Sarah Brown, photographer November, 1982 Negative on file at AHPP Smokehouse

Carl Mark Constants International Action


Viewed from the South






Luster Urban Farmstead Batesville, Arkansas Sarah Brown, photographer November, 1982 Negative on file at AHPP Well

Viewed from the North




Luster Urban Farmstead Batesville, Arkansas Sarah Brown, photographer November, 1982 Negative on file at AHPP

Viewed from the South



Luster Urban Farmstead Batesville, Arkansas Sarah Brown, photographer November, 1982 Negative on file at AHPP Central Hallway Entrance








Luster Urban Farmstead Batesville, Arkansas Sarah Brown, photographer November, 1982 Negative on file at AHPP Stairway in Central Hall











Luster Urban Farmstead Batesville, Arkansas Sarah Brown, photographer November, 1982 Negative on file at AHPP Doorway to Kitchen in Rear Ell

And the second second