APRIL 6, 1990

## ational Register of Historic Places Registration Form

This form is for use in nominating or requesting determinations of eligibility for individual properties or districts. See instructions in *Quidelines* for *Completing National Register Forms* (National Register Bulletin 16). Complete each item by marking "x" in the appropriate box or by entering the requested information. If an item does not apply to the property being documented, enter "N/A" for "not applicable." For functions, styles, materials, and areas of significance, enter only the categories and subcategories listed in the instructions. For additional space use continuation sheets (Form 10-900a). Type all entries,

historic name W.H. Moore Hou				
	150			
0 Location		a normal and a start of the sta		
2. Location street & number QO6 Malwarm		not for publication N/A		
			vicinity N/A	
city, town Hot Springs state Arkansas code	AR county Garlar	d code Al	051 zip code 71901	
Sille ALKAIISAS CODE	AK County Gar Lai		2000 11001	
3. Classification				
Ownership of Property			Number of Resources within Property	
X private	X building(e)	Contributing	Noncontributing	
public-local	district	1	buildings	
public-State	<b>Site</b>		eitee	
public-Federal	structure		structures	
	🔽 object		objects	
		_1	Total	
me of related multiple property listing	ng:		ributing resources previously	
N/A		listed in the Na	listed in the National Register <u>N/A</u>	
4. State/Federal Agency Certifica	tion			
As the designated authority under the	he National Historic Preservation	Act of 1986, as amended	i, I hereby certify that this	
nomination in request for deter				
National Register of Historic Places				
In propinion, the property the	does not meet the National	Register criteria.	continuation sheet. 2 - 8 - 90	
(altigned)	tra		1 = 1 = 9 //	
Signature of certifying official	1			
Arkansas Mistoric Proces			Date	
	vation Program			
State or Federal agency and bureau	vation Program			
State or Federal agency and bureau		Register criteria.	Date	
State or Federal agency and bureau	ts does not meet the National	Register criteria.		
State or Federal agency and bureau	ts does not meet the National	Register criteria. 🗌 See	Date	
State or Federal agency and bureau	ts does not meet the National	Register criteria. 🗌 See	Date	
State or Federal agency and bureau	ts does not meet the National	Register criteria. 🗌 See	Date	
State or Federal agency and bureau In my opinion, the property mee Signature of commenting or other officia State or Federal agency and bureau	ts does not meet the National	Register criteria. See	Date	
State or Federal agency and bureau In my opinion, the property mee Signature of commenting or other officia State or Federal agency and bureau 5. National Park Service Certifica	ts does not meet the National	Register criteria. 🗌 See	Date	
State or Federal agency and bureau In my opinion, the property mee Signature of commenting or other officia State or Federal agency and bureau 5. National Park Service Certifica I, hereby, certify that this property is:	ts does not meet the National	Register criteria. 🗌 See	Date	
State or Federal agency and bureau In my opinion, the property mee Signature of commenting or other officia State or Federal agency and bureau 5. National Park Service Certifica I, hereby, certify that this property is: entered in the National Register.	ts does not meet the National	Register criteria. See	Date	
State or Federal agency and bureau In my opinion, the property mee Signature of commenting or other official State or Federal agency and bureau 5. National Park Service Certificant I, hereby, certify that this property is: entered in the National Register. See continuation sheet.	ts does not meet the National	Register criteria. See	Date	
State or Federal agency and bureau         In my opinion, the property mee         Signature of commenting or other official         State or Federal agency and bureau         5. National Park Service Certifical         I, hereby, certify that this property is:         entered in the National Register.         See continuation sheet.         determined eligible for the National	ts does not meet the National	Register criteria. See	Date	
State or Federal agency and bureau         In my opinion, the property mee         Signature of commenting or other official         State or Federal agency and bureau         5. National Park Service Certifical         I, hereby, certify that this property is:         entered in the National Register.         See continuation sheet.         determined eligible for the National Register.         See continuation sheet.	ts does not meet the National	Register criteria. See	Date	
State or Federal agency and bureau In my opinion, the property mee Signature of commenting or other officia State or Federal agency and bureau 5. National Park Service Certifica I, hereby, certify that this property is: entered in the National Register. See continuation sheet. determined eligible for the National Register. See continuation sheet. determined not eligible for the	ts does not meet the National	Register criteria.	Date	
State or Federal agency and bureau         In my opinion, the property mee         Signature of commenting or other official         State or Federal agency and bureau         5. National Park Service Certifical         I, hereby, certify that this property is:         entered in the National Register.         See continuation sheet.         determined eligible for the National Register.         See continuation sheet.	ts does not meet the National	Register criteria. See	Date	
State or Federal agency and bureau In my opinion, the property mee Signature of commenting or other officia State or Federal agency and bureau 5. National Park Service Certifica I, hereby, certify that this property is: entered in the National Register. See continuation sheet. determined eligible for the National Register. See continuation sheet. determined not eligible for the	ts does not meet the National	Register criteria. See	Date	

Historic Functions (enter categories from instructions)	Current Functions (enter categories from instructions)	
DOMESTIC/Single dwelling	DOMESTIC/hotel	
	· · · · · · · · · · · · · · · · · · ·	
7. Description		
Architectural Classification (enter categories from instructions)	Materials (enter categories from instructions)	
	foundation _Brick	
OTHER/Queen Anne Revival-Colonial Revival Transitional	walls <u>Wood/weatherboard</u>	
	roof Asphalt	
	other	

### National Register of Historic Places Continuation Sheet

Section number \_\_\_\_ Page \_\_\_\_

#### Summary

The W.H. Moore House is a two-and-one-half story, wood frame residence designed in an unusual synthesis of the Queen Anne Revival and the Colonial Revival. It features an irregular plan, including such elements a semicircular corner porch, a polygonal corner bay, and a variety of gable-roof components.

#### Elaboration

The W.H. Moore House is a two-and-one-half story, wood frame residence constructed almost entirely with cypress. It is designed in a rather unusual interpretation of what has become known as the Transitional style: a blending of the Queen Anne Revival with the Colonial Revival. The plan is asymmetrical, with a variety of flat roof, gable roof, and shed roof elements projecting at different angles, although a hipped roof covers the main body of the house. A single brick chimney rises through the eastern slope of the roof. The roof is covered with composition shingles, the walls are sheathed in weatherboard, and the house is supported on a continuous brick foundation. There is a partial basement beneath the rear of the house.

The northern or front elevation is composed of a full-height, gabled bay to the east, a three-sided bay on the northwest corner, a five-sided, flat roof, second story addition, and a wrap-around porch which extends to the western elevation. The gabled bay is fenestrated on the first and second floors with a single, large one-over-one wood sash window each and a Palladian window in the peak above. The five-sided addition is lighted with one-over-one aluminum sash windows with the exception of the front window, which is a fixed window filled with stained glass. The principal, single-leaf entrance is located directly below, beneath the porch roof. The three-sided corner bay is capped with a slightly projecting cornice which in turn supports a Classical, pedimented doghouse dormer lighted with two thin one-over-one wood sash windows. The bay itself is lighted on all three sides with one-over-one wood sash windows on both floors.

A rounded shed roof porch extends around this elevation and is supported on mannered Classical columns which are grouped into twos and threes. The base of the columns narrows to support a large, rounded element which then supports the round column and the simple capital above. The columns actually more closely resemble the work of the more eccentric Mannerist or Baroque architects. These grouped columns are in turn supported on panelled impost blocks which rest upon the porch deck. The panels are decorated with stylized floral patterns and a Classical balustrade connects the impost blocks. The porch roof features a short entablature between the capitals and the comice.

The western elevation features a full-height, three-sided, gabled bay, placed near the center between the wall to the north and the enclosed porch to the south. The front of this bay is fenestrated identically to that seen on the northern elevation; the flanking sides are lighted with one-over-one wood sash windows on both floors. The wall to the north is lighted on the second story with a single one-over-one wood sash window and on the first story with a single fixed, leaded stained glass window which is placed next to the corner bay. The enclosed porch is lighted with new aluminum windows on the second story and is entered through a new beveled glass door on the first story.

The southern elevation is relatively plain. It is lighted with an arched, three-light window in the peak of the gable end above and with a single one-over-one wood sash window in each floor below. An entrance into the enclosed porch is placed to the west.

The eastern elevation is lighted by a single, large one-over-one wood sash window in the wall to the north, a pair of one-over-one wood sash windows on each floor of the central gabled bay, and by two one-over-one wood sash windows placed one above the other in each of the two remaining bays.

### National Register of Historic Places Continuation Sheet

Section number \_\_\_\_7 Page \_\_\_2

The entrance hall and public rooms on the first floor are decorated in an abundance of dark, stained wood and feature such details as panelled wood pocket doors, Eastlake spindlework on the stairwell, stained wood mantelpieces, and stained glass windows. The overall effect is very dark, which would have been very appropriate to the late Victorian period. Some alterations have occurred on the upper floors in the process of converting the house into a bed and breakfast, but most of the principal design elements and trim remain.

### National Register of Historic Places Continuation Sheet

Section number \_\_\_\_8 Page \_\_\_\_1

#### Summary

The W.H. Moore House is one of the last of the grand late nineteenth century Transitional homes in this neighborhood of Hot Springs. Encroaching retail businesses and light industry have taken most of the other contemporaneous houses which formerly lined Malvern Avenue, and thus the W.H. Moore House stands virtually alone by virtue of both the quality of its design and its age.

#### **Elaboration**

The W.H. Moore House is one of the last surviving high-style residences in this neighborhood which dates from the late nineteenth century and which is designed in the Transitional style. Named for W.H. Moore, who built this house while he was president and general manager of the nearby Valley Planing Mill, it was originally sited on the outskirts of town and was part of a suburb, complete with spacious lawns and easy access to the commercial heart of town. Later, with increasing development along Malvern Avenue, its neighbors were demolished, and now it stands as the only historic residence along this busy stretch of road.

City directories indicate that the Valley Planing Mill was a large lumber and milling operation as of the early twentieth century and purportedly the only planing mill in the city of Hot Springs. Little other documentation of the mill and the extent of its business has survived, but it is not unreasonable to conclude that it must have been the principal supplier of milled and finished lumber for the contemporaneous campaign of replacing the earlier wood frame bathhouses with the lavishly appointed buildings which survive today.

The W.H. Moore House is one of the more unusual Transitional style homes in the state, by virtue of the Baroque columns which are used with impost blocks to support the porch roof and articulate the exterior of the porch space. The interior entrance hall retains a wealth of original detail, including a panelled stairway, panelled pocket doors, elaborate spindlework ornament, and a panelled sitting nook in the round corner bay. It is also unusual by virtue of its cypress construction, which insures greater structural integrity over time. No doubt Moore's position at the planing mill positively effected the affordability of this expensive construction method.

The Moore House is significant in its neighborhood by virtue of its design, its construction, and the fact that it is one of the few buildings of this age and period which survive here.



# National Register of Historic Places Continuation Sheet

Section number 9 Page 1

Deed Records, Garland County, Arkansas, Book "Y", pg. 308.

Hot Springs City Directory, 1917.

Sanborn Maps, 1915.





### National Register of Historic Places Continuation Sheet

Section number \_\_\_\_\_ Page \_\_\_\_

### Verbal Boundary Description

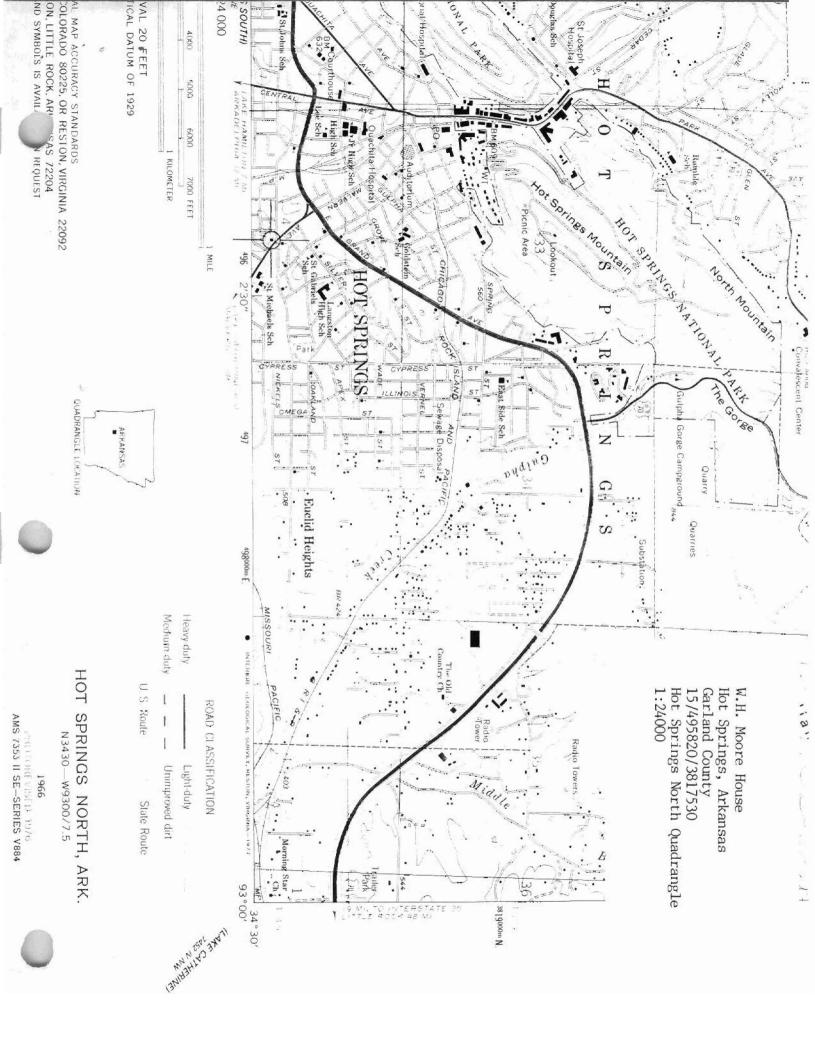
Beginning at a point formed by the intersection of the southerly line of Moore Street and the westerly line of Malvern Avenue, which said point is 125 feet northerly from where the dividing line between lots 9 and 10 of said block 39 intersects the line of Malvern Avenue; thence run southerly along the west side of Malvern Avenue a distance of 65 feet; thence westerly or southwesterly parallel with the south line of Moore Street a distance of 140.9 feet; thence northerly a distance of 65 feet to a point on the south line of Moore Street a distance of 140 feet from the place of beginning; thence along the south line of Moore Street a distance of 140 feet to the place of beginning.


8. Statement of Significance           Certifying official has considered the significance of this proper           Image:	rty in relation to other properties: statewide X locally	
Applicable National Register Criteria A B XC		
Areas of Significance (enter categories from instructions) Architecture	Period of Significance	Significant Dates c, 1895
	Cultural Affiliation N/A	
Significant Person N/A	Architect/Builder N/A	

State significance of property, and justify criteria, criteria considerations, and areas and periods of significance noted above.


### 9. Major Bibliographical References


Previous documentation on file (NPS):  preliminary determination of individual listing (38 CFR 67) has been requested  previously listed in the National Register  previously determined eligible by the National Register designated a National Historic Landmark  recorded by Historic American Buildings Survey # recorded by Historic American Engineering Record #	X       See continuation sheet         Primary location of additional data:         X       State historic preservation office         Other State agency         Federal agency         Local government         University         Other         Specify repository:			
10. Geographical Data				
Acreage of propertyLess than one				
UTM References A 11 5 4 9 5 8 2 0 3 8 1 7 5 3 0 Zone Easting Northing C Verbal Boundary Description Part of Lot 9, Block 39, Hot Springs Reservat	B  B    Zone  Easting    D  Northing    D  See continuation sheet			
	See continuation sheet			
Boundary Justification This boundary includes all the property historically associated with this resource.				
11 Form Branarad By	See continuation sheet			
11. Form Prepared By name/the Kenneth Story, Architectural Historia	n			
organization Arkansas Historic Preservation Progr street & number 225 East Markham St., Suite 200 city or town Little Rock				





















and a subscription of the subscription of the









States in the second second



