/		11- 41 - 5049 DEPARTMENT OF THE INT	-41 ERIOR		
	NAT	IONAL PARK SERVICE NR	4-11-77		
NA.	TIONAL REGI	STER OF HISTORIC	CPLACES	RECEIVED	
	INVENTORY	NOMINATION F	ORM	DATE ENTERED C Y.003	O
(	)		1	den er	
	SEE 1	NSTRUCTIONS IN HOW TO TYPE ALL ENTRIES C			Ş
61 IS	NAME	THEALE CALLS G			
	HISTORIC Waddle Hous	<b>0</b>			
	AND/OR COMMON	~			
News,	LOCATION				
-	STREET & NUMBER				
	South Erwin			NOT FOR PUBLICATION CONGRESSIONAL DISTR	
	Success		VICINITY OF	First	
	ŜTATE		CODE	COUNTY	CODE
5000 201	Arkansas		05	Clay	21
5. BA	CLASSIFIC	ATION			
	CATEGORY	OWNERSHIP	STATUS	PRES	ENTUSE
	DISTRICT		XOCCUPIED	AGRICULTURE	MUSEUM
		X_PRIVATE		COMMERCIAL SEDUCATIONAL	PARK XPRIVATE RESIDENCE
	SITE	PUBLIC ACQUISITION		ENTERTAINMENT	
	OBJECT	_!N PROCESS	JEYES: RESTRICTED	GOVERNMENT	SCIENTIFIC
and the second		X_BEING CONSIDERED	YES: UNRESTRICTED	DINDUSTRIAL	TRANSPORTATION
	*****		NO	MIUTABY	OTHER:
	OWNER OF	PROPERTY			
_	NAME Mr. & Mrs. (	George Sago			
	STREET & NUMBER South Erwin				
_	CITY. TOWN Success, Ar!	kansas	VICINITY OF	STATE Arkansas	
Ц. Ц	LOCATION	OF LEGAL DESCR	IPTION		
	COURTHOUSE, RECISTRY OF DEEDS, E	ac <u>Circuit Clerks Offi</u>	C9		
-	STREET & NUMBER	Corning Courthouse		trict (Class Country)	
	CITY, TOWN	Corning,	In western bis	STATE	
10	DEDURCEN	TATION IN EXISTI	NC STIDVEV	Arkansas	
七	TITLE	17111019 119 201013	110 000 121		
	DATE				
	DEPOSITORY FOR		FEDER/	ALSTATECOUNTYLOCA	
	SURVEY RECORDS				
	CITY, TOWN			STAIE	

# DESCRIPTION

COND	ITION	CHECK ONE	CHECK ONE
X_EXCELLENT	DETER(ORATED	UNALTERED	
	RUINS 🕔	XALTERED	MOVED DATE
FAIR	UNEXPOSED		

### DESCRIBE THE PRESENT AND ORIGINAL (IF KNOWN) PHYSICAL APPEARANCE

Built in 1909 the Waddle House is a two-story wood structure with a porch across the front and extended ½ of the way back on the south side meeting another room of the house that extends toward the south. The main part of the house is 36' x 48' with a utility room that extends 4' beyond the main house on the north side at the back. The two story structure has 3,000 square feet of living area.

At the time of the construction, the Waddle House was recognized as one of the finest houses in Success, Arkansas. It was constructed of the very best wood that was milled at that time. The roof features a combination of hip and gable. The roof is originally of wood shingles, but now is covered with composition shingles.

The siding of the house is painted white and has always been white. The house has three entrances. The windows are plain glass with the upper part trimmed with stained glass. The doors have transoms above.

The first floor consists of a foyer in which there is a beautiful stairway leading to the second story, a bedroom, living room, den, dining room, kitchen, bathroom and utility room. The ceilings are high as most of the houses built in this period.

The walls and ceilings were of wood and papered with usual paper. At the present time the walls of the living room are papered. The bedroom on the first floor has pale blue paneling with dark blue stripes.

The dining room walls are covered with pecan paneling and features a beautiful open doorway and wood room divider. The kitchen has sheetrock walls painted in off-white with black cabinets. A large pantry off the kitchen has been made into a bathroom. Success didn't have running water, therefore the house did not have a bathroom when it was built in 1909. The second story has five bedrooms. Three bedrooms have been recovered with sheetrock and painted. Two of the bedrooms are papered. The Waddle House has been well preserved and is in very good condition.

## SIGMIFICANCE

PERIOD	AF	EAS OF SIGNIFICANCE CH	IECK AND JUSTIFY BELOW	
STORIC	ARCHEOLOGY-PREHISTORIC	_COMMUNITY PLANNING	_LANDSCAPE ARCHITECTURE	RELIGION
	ARCHEOLOGY-HISTORIC	CONSERVATION	_LAW -	SCIENCE
_ 1500-1599	_AGRICULTURE	ECONOMICS	LITERATURE	SCULPTURE
	ARCHITECTURE	EDUCATION	MILITARY	SOCIAL/HUMANITARIAN
1700-1799	ABT	ENGINEERING	MUSIC	THEATER
_1800-1899	COMMERCE	EXPLORATION/SETTLEMENT	PHILOSOPHY	TRANSPORTATION
<u>x 1900</u> .1910	CCMMUNICATIONS	_INDUSTRY INVENTION	-POLITICS/GOVERNMENT	OTHER (SPECIFY)

#### SPECIFIC DATES

BUILDER/ARCHITECT

#### STATEMENT OF SIGNIFICANCE

The significance of the Waddle House is the period of time it was built. A time when the town of Success, Arkansas, was at a peak of industry in timber and agriculture. The Waddle House was built in 1909 by a prominent pioneer doctor, M. V. B. Waddle, M.D. Dr. Waddle went into military service during World War I. As a doctor and upon his discharge he and his family moved to Doniphan, Missouri, where he started a medical practice. The residence was sold to Doctor Richard Lynch in 1924 another prominent doctor of the area. Dr. Lynch died in the late twenties but his family lived in the house until the early thirties, when they moved away.

The Waddle House has always been owned by early settlers of the area or descendants of early settlers.

Mr. & Mrs. George Sago purchased the house in 1975 and are now living in the house.

Mrs. Sago is a granddaughter of William Alexander Allen who was postmaster and operated a store and grist mill in the town in 1898-1900 or thereabout.

The primary significance of the Waddle House is historic and would make a good impression for visitation to former Clay Countians to tour that remember Success at a peak of industry in timber, sawmilling, factory, and agriculture. Success had two banks, three doctors, two cotton gins, a stave factory and other retail businesses that make up a thriving town. This was brought about by the building of the railroad by The St. Louis-San Francisco Railroad Co., one of the first rail services in Clay County, Arkansas.

Success is one of the oldest towns in Clay County, first known as Heckt Community, later becoming a town named Bridgeport. The name of the town was changed to Success, about the turn of the century.

## MAJOR BIBLIOGRAPHICAL REFERENCES

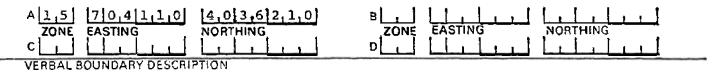
Cunningham, H. S. Success, Arkansas. Personal Interview.

Lewis, Mrs. Faye. Success, Arkansas. Personal Inverview.

Smith, Buren Waddle. Phoenix, Arizona. Personal Correspondence.

### **IEGEOGRAPHICAL DATA**

ACREAGE OF NOMINATED PROPERTY <u>less than 1 acre</u> UTM REFERENCES



	INTES FOR PROPER	THES OVERLAPPING S	TATE OR COUNTY BO	UNDARIES
STATE	CODE	COUNTY		CODE
STATE	CODE	COUNTY		CODE
FORM PREPARED BY	7	3 5 ° 0 10 10 10 10 10 10 10 10 10 10 10 10 1	9,00,00,00,00,00,00,00,00,00,00,00,00,00	
Mary Alice Cunningham	Chairperso	on		
ORGANIZATION			DATE	
Success Bicentennial	Committee		1-28-76	
STREET & NUMBER			TELEPHONE	
CITY OR TOWN			STATE	
Success			Arkansas	
NATIONAL	STA	TE	LOCAL	
As the designated State Historic Preser hereby nominate this property for inclu criteria and procedures set forth by the	usion in the National	Register and certify the		
hereby nominate this property for inclu-	usion in the National National Park Service	Register and certify the		
hereby nominate this property for inclu criteria and procedures set forth by the	usion in the National National Park Service I SIGNATURE ANNE E	Register and certify the Bartley		ed according to the
hereby nominate this property for inclu criteria and procedures set forth by the STATE HISTORIC PRESERVATION OFFICER TITLE State Historic Prese FDR NPS USE ONLY	usion in the National National Park Service SIGNATURE Anne E ervation Office	Register and certify the Bartley	DATE 6-8-	ed according to the
hereby nominate this property for inclu criteria and procedures set forth by the STATE HISTORIC PRESERVATION OFFICER TITLE State Historic Prese	usion in the National National Park Service SIGNATURE Anne E ervation Office	Register and certify the Bartley	DATE 6-8-	ed according to the
hereby nominate this property for inclu criteria and procedures set forth by the STATE HISTORIC PRESERVATION OFFICER TITLE State Historic Prese FDR NPS USE ONLY	usion in the National National Park Service SIGNATURE Anne E ervation Office	Register and certify the Bartley	DATE 6-8-	ed according to the
hereby nominate this property for inclu criteria and procedures set forth by the STATE HISTORIC PRESERVATION OFFICER TITLE State Historic Prese FOR NPS USE ONLY	usion in the National National Park Service SIGNATURE Anne E ervation Office DPERTY IS INCLUDED	Register and certify the Bartley	DATE 6-8-	ed according to the

GPO 888-445

	ARTMENT OF THE INTERIOR	FOR NPS USE C	DNLY
	ER OF HISTORIC PLA IOTOGRAPH FORM	CES RECEIVED	
	×	DATE ENTERED	4
SEE INSTRU	CTIONS IN HOW TO COMPLE TYPE ALL ENTRIES IENC		
NAME			
HISTORIC Waddle House			
AND/OR COMMON			
LOCATION			
C:TY, TOWN	VICINITY OF	COUNTY	STATE
Success		Clay	Arkansas
PHOTO REFEREN	NCE	DATE OF PHOTO 1	076
PHOTO CREDIT Barbara Caldwell		DATE OF PHOTO IL	970
NEGATIVE FILED AT City Hall, Success	s, Arkansas		
IDENTIFICATION			
6-1-1-1-1-1-1-1-1-1-1-1-1-1-1-1-1-1-1-1	F DISTRICT, GIVE BUILDING NAME & STREE	ET	PHOTO NO One
	use facing east located o	n west side of	
South Erwin Street			INT: 2933-75
5		Same C	
Carriella Sel	Deal	The second second	Sec.
A CARACTA	a.	- WANDA	
		51	11
		1	
Friday Contraction	Tel I and I		
A CURRENT IN			λ.
			- 4.5
			ha end
		0	
		A REAL PROPERTY OF THE REAL	ANDER
and the second secon	All and a second se		
1999		÷ .	
and the the state of a second second	an a	÷	

NATIONAL PARK SERVICE		75.7	1
NATIONAL REGISTER OF HISTORIC PROPERTY PHOTOGRAPH FOR	27 K. C. H. K.		
	DATE ENTERE	D	
SEE INSTRUCTIONS IN HOW TO CO TYPE ALL ENTRIES -	MPLETE NATIONAL REGIST		
NAME			
HISTORIC Waddle House			
AND/OR COMMON			
2 LOCATION			
CITY, TOWNVICINITY OF	COUNTY Clay	state Arkansas	
WI A			
PHOTO REFERENCE			
PHOTO CREDIT	DATE OF PHOTO	1976	
Barbara Caldwell			
NEGATIVE FILED AT			
City Hall, Success, Arkansas			
DENTIFICATION			
DESCRIBE VIEW. DIRECTION, ETC. IF DISTRICT, GIVE BUILDING NAME	& STREET	PHOTO NO. TWO	
Looking south parallel to Erwin Street House.	t, at north side of Wadd	le	
		INT: 2983-75	
			-
			1000
	Ten/		



	.9200H
	Looking north parallel to Erwin Street at south side of Waddle
	DESCRIBE VIEW, D RECTION, ETC. IF DISTRICT, GIVE BUILDING NAME & STREET DESCRIBE VIEW, D RECTION, ETC. IF DISTRICT, GIVE BUILDING NAME & STREET
	PHOTO REFERENCE PHOTO REFERENCE City Hall, Success, Arkanaas DATE OF PHOTO L976 City Hall, Success, Arkanaas DATE OF PHOTO 1976 DATE OF PHOTO 1976 DATE OF PHOTO 1976 DATE OF PHOTO 1976 DATE OF PHOTO 2016 DATE OF PHOTO 2017 DATE OF PHOTO 2016 DATE OF PHOT
-	Success Clay Arkansas
-	AND/OR COMMON
-	Bitotsic Waddle House
	INVME
-	SEE INSTRUCTIONS IN HOW TO COMPLETE NATIONAL REGISTER FORMS TYPE ALL ENTRIES JENCLOSE WITH PHOTOGRAPH
	DERETNE ETAG
	PROPERTY PHOTOGRAPH FORM
	NVLIONAL REGISTER OF HISTORIC PLACES

..... NATIONAL PARK SERVICE ONLIED STATES DEPARTMENT OF THE INTERIOR

FOR NPS USE ONLY

BECEINED

NATIONAL PARK SERVICE	FOR NPS USE ONLY	•
NATIONAL REGISTER OF HISTORIC PLACES PROPERTY PHOTOGRAPH FORM	RECEIVED	
	DATE ENTERED	
SEE INSTRUCTIONS IN HOW TO COMPLETE NAT		
TYPE ALL ENTRIES JENCLOSE W	ITH PHOTOGRAPH	
NAME		
HISTORIC Waddle House		
AND/OR COMMON		
LOCATION		
CITY, TOWNVICINITY OF	COUNTY	STATE
Success	Clay	Arkansas
PHOTO REFERENCE	DATE OF FHOTO 1976	
PHOTO CREDIT Barbara Caldwell	DATE OF PHOTO 1970	
NEGATIVE FILED AT City Hall, Success, Arkansas		
IDENTIFICATION	89 8449, q., a gan yang yang yang sang sang sang sang sang sang sang s	*********
DESCRIBE VIEW O'RECTION, ETC. IF DISTRICT, GIVE BUILDING NAME & STREET		PHOTO NO FOUR
Rear (west side) of Waddle House looking east to	ward Erwin St.	
	INT	: 2983-75
		1
	1-1-1-5	
	1417	
ALL AND	1-21/2	
	1 11	
		N. C.
	I Frank	
	1 AVE	1-13
A AND AN AND		1
	the second second second	
	PA.	
	Alle	
NATY FI MIN		
		and the second se
	L. WEIN AS	

-


NATIONAL REGISTER OF HISTORIC PROPERTY PHOTOGRAPH FOR	
	DATE ENTERED
	MPLETE NATIONAL REGISTER FORMS
NAME	

corner of house.

2				
	HISTORIC			
	Waddle House			
	AND/OR COMMON			
a start	LOCATION			
	CITY, TOWN	VICINITY OF	COUNTY	STATE
	Success		Clay	Arkansas
	PHOTO REFERENCE	3	_	
	PHOTO CREDIT		DATE OF PHOTO 1976	
	Barbara Caldwell NEGATIVE FILED AT			
	City Hall, Success, A	rkansas		
	IDENTIFICATION			
	DESCRIBE VIEW, DIRECTION, ETC. IF DIS		T Foyer is on southeast	PHOTO NO. Five

INT: 2983-75


FUR NPS USE ONLY



UNITED STATES DEPARTM NATIONAL PAR		FOR NPS USE ON	LY ·	1.
NATIONAL REGISTER C PROPERTY PHOTO				
	e.	DATE ENTERED		-
	IS IN HOW TO COMPLETE NA PE ALL ENTRIES IENCLOSE			
NAME				
HISTORIC Waddle House				
ANO/OR COMMON				
LOCATION			n bezere de alle fan de Bernelle en Stellen en Bernele de Bernelle en Stelle de Bernelle en Stelle de Bernelle	
CITY, TOWN Success		נסטטזי Clay	STATE Arkansas	
PHOTO REFERENCE		-		
PHOTO CREDIT Barbara Caldwell		DATE OF PHOTO 197	76	
NEGATIVE FILED AT City Hall, Success, Ar	kansas			
<b>IDENTIFICATION</b>				
DESCRIBE VIEW, DIRECTION, ETC. IF DISTRI	CT, GIVE BUILDING NAME & STREET		PHOTO NO. SIX	

View of divider between dining room and den of Waddle House.

INT: 2983-75



SEE INSTRUCTIONS IN HOW TO COMPLETE NA TYPE ALL ENTRIES ENCLOSE	
FIONAL REGISTER OF HISTORIC PLACES PROPERTY MAP FORM	
UNITED STATES DEPARTMENT OF THE INTERIOR NATIONAL PARK SERVICE	FOR NPS USE ONLY
m No. 10-301	

Ng is ς. ÷. ÷.

. .

-

2. NORTH ARBOW 3. UTM REFERENCES

	HISTORIC	Waddle House			
	AND/OR COMMON				
23	LOCATION				
	CITY, TOWN	Success	VICINITY OF	Clay	state Arkansas
3	MAPN	EFERENCE			
	SOURCE U. S. Geological Survey				
	SCALE	1:24000	DATE 1964		
14	REQUIREMENTS				
		LUDED ON ALL MAPS ERTY BOUNDARIES			1NT: 2986-75

