NPS Form 10-900 (Rev. 8-86) NR LISTED 5/28/92 OMB No. 1024-0018
<b>lited States Department of the Interior</b> .ational Park Service
NATIONAL REGISTER OF HISTORIC PLACES REGISTRATION FORM
historic name: <u>Cabin #9</u>
other name/site number: <u>CN0061</u>
2. Location
street & number: <u>Petit Jean State Park Campground Access Road</u>
not for publication: $N/A$
city/town: <u>Winrock</u> vicinity: <u>X</u>
state: <u>AR</u> county: <u>Conway</u> code: <u>AR 029</u> zip code: <u>72025</u>
Cwnership of Property: <u>Public-state</u>
Category of Property: <u>Building</u>
Number of Resources within Property:
Contributing Noncontributing
1
Number of contributing resources previously listed in the National Register: $\underline{N/A}$
Name of related multiple property listing: <u>Facilities Constructed by the</u> <u>Civilian Conservation Corps in Arkansas, 1933-1942</u>
. State/Federal Agency Certification

As the designated authority under the National Historic Preservation Act of 1986, as amended, I hereby certify that this <u>X</u> nomination <u>request for determination of eligibility meets the documentation</u>

Historic : set forth	for registering properties i Places and meets the procedur in 36 CFR Part 60. In my op not meet the National Regist	al and inion	d professional req , the property <u>X</u>	uirements meets
Carl	of certifying official		<u>4-6-92</u> Date	
	<u>Historic Preservation Program</u> Federal agency and bureau	L		
	nion, the property meets criteria See continuati			National
Signature	of commenting or other offic	ial	Date	
State or )	Federal agency and bureau			
	<b>1 Park Service Certification</b> certify that this property i	=====		
deten Nat:	ed in the National Register See continuation sheet. Emined eligible for the ional Register See continuation sheet. Emined not eligible for the			
Nat:	ional Register ved from the National Registe	r		
other	(explain):	_		
		S	ignature of Keeper	Date of Action
6. Functio				
Historic:	RECREATION AND CULTURE		<u>Outdoor recreatio</u>	
Current :	RECREATION AND CULTURE	Sub:	<u>Outdoor recreatio</u>	n

7. Description	╾╾╍╼╼╺╼╼╼╼╌╌╌╌╌╌╌╖╖┓┓┲┲┍╌┑┵╅┹╌╗┓┓┓┓┓┓╸╸╸╸
Architectural Classific	cation:
.i/A	
Other Description: Rust	tic Resort
Materials: foundation <u>s</u> walls <u>Stone</u>	<u>Stone</u> roof <u>Asphalt</u> other <u>Wood weatherboarding</u>
Describe present and his sheet.	istoric physical appearance. X See continuation
8. Statement of Signifi	
	s considered the significance of this property in erties: <u>Locally</u> .
Applicable National Reg	gister Criteria: <u>A, C</u>
Criteria Considerations	s (Exceptions): <u>N/A</u>
Areas of Significance:	SOCIAL HISTORY ARCHITECTURE ENTERTAINMENT/RECREATION
Period(s) of Significar	nce: <u>1935-1942</u>
Significant Dates: <u>N/A</u>	
Significant Person(s):	N/A
Cultural Affiliation: N	N/A
Architect/Builder: <u>Civi</u> ——	<u>ilian Conservation Corps</u>

State significance of property, and justify criteria, criteria considerations, and areas and periods of significance noted above. X See continuation sheet.

#### 

# 9. Major Bibliographical References

<u>X</u> See continuation sheet.

Previous documentation on file (NPS):

- preliminary determination of individual listing (36 CFR 67) has been requested.
- \_ previously listed in the National Register
- previously determined eligible by the National Register
- designated a National Historic Landmark
- \_ recorded by Historic American Buildings Survey # \_\_\_\_\_\_ recorded by Historic American Engineering Record # \_\_\_\_\_

Primary Location of Additional Data:

- X State historic preservation office
- Other state agency
- Federal agency
- Local government
- University
- \_ Other -- Specify Repository: \_\_\_\_\_

10. Geographical Data

Acreage of Property: Less than one

UTM References: Zone Easting Northing Zone Easting Northing

- A 15 505580 3886030
- \_\_\_\_ See continuation sheet.

Verbal Boundary Description: \_\_\_\_ See continuation sheet.

Beginning at a point on the northern edge of the Petit Jean State Park campground access road formed by the intersection of said edge with a perpendicular line running parallel with Cabin #9's western elevation and located approximately 50 feet to the west thereof, proceed northerly along said line for a distance of 150 feet, to its intersection with a perpendicular line running parallel with Cabin #9's northern elevation; thence proceed easterly along said line for a distance of 150 feet to its intersection with a perpendicular line running parallel with Cabin #9's eastern elevation; thence proceed southerly along said line for a distance of 150 feet to its intersection with a perpendicular line running along the northern edge of the Petit Jean State Park campground access road; thence proceed westerly along said line for a distance of 150 feet to the point of beginning.

Boundary Justification: \_\_\_\_ See continuation sheet.

This boundary includes both the historic structure and a representative amount of the surrounding property historically-associated with the

recreational activities for which this structure was constructed.

 11. Form Prepared By

 .ame/Title: Kenneth Story, Architectural Historian

 Organization:Arkansas Historic Preservation Program Date: March 3, 1992

 Street & Number:225 E. Markham, Suite 300

 Telephone:(501) 324-9346

 City or Town: Little Rock

United States Department of the Interior National Park Service

### National Register of Historic Places Continuation Sheet

Section number \_\_\_\_ Page \_\_\_\_

<u>Cabin #9</u> c. 1935

Cabin #9 is of field-stone masonry construction in the Rustic Resort style. This one-story, rectangular cabin has a continuous field-stone foundation. Unlike cabins #1 and #6, the wall material is a combination of weatherboard and field stone. The combination gable and hipped roof is covered in composition shingle. An exterior field-stone chimney is located centrally in the east half of the cabin.

The one porch is located on the northern (front) facade. The gable porch roof is supported by columns of field stone and a set of stone stairs leads up to it. The windows are doublehung with a two-over-two pane arrangement; however, none of the windows are original and are partially filled in with weatherboard. Located just east of the cabin is a square cookpit of field-stone masonry construction. United States Department of the Interior National Park Service

### National Register of Historic Places Continuation Sheet

Section number 8 Page 1

The land that would comprise Petit Jean State Park was donated to the State of Arkansas in the mid-1920's by individual landowners and sympathetic lumbering concerns as the first step in the formation of a state parks system. The top of Petit Jean Mountain had already been recognized for its scenic splendor, and for its geological wealth and diversity, and so seemed a particularly worthy site. The initial plan of these citizens was to turn the entire site over to the federal government for the establishment of a national park; however, after considerable study, National Park Service officials determined that Petit Jean Mountain was not a unique natural resource when evaluated on a national basis, and thus declined to assume ownership. Yet these same officials strongly encouraged the state to preserve and maintain the site as an important representation of Arkansas's natural heritage, and in 1923, the Arkansas Legislature passed Act 276 authorizing the Commissioner of State Lands to accept land donations for state parks and reservations. Thus began the Arkansas State Parks system, with Petit Jean State Park as its flagship.


Cabin #9 was constructed c. 1935 at Petit Jean State Park by the men of the 1781st Company of the Civilian Conservation Corps, Arkansas District, stationed at Morrilton, Arkansas as a temporary residential building to be used by the park's visitors for overnight accommodations. This facility was constructed by the CCC as part of the overall plan to develop this part of the mountain as a public park to be administered by the state of Arkansas.

This building was erected at Petit Jean State Park by the men of the Civilian Conservation Corps for the purpose of overnight accommodations for park visitors, and was intended to serve those visitors by providing comfortable, modern facilities to enhance the quality of their stay. Thus Cabin #9 is eligible under Criterion A for its associations with both the Civilian Conservation Corps' importance within Arkansas social history and its role in the development of outdoor parks dedicated to public leisure and recreational activities. It is also eligible under Criterion C due to its status as a representative and intact example of the Rustic style of architecture that was made popular nationwide by the CCC, and which has since become virtually identified with it. United States Department of the Interior National Park Service


# National Register of Historic Places Continuation Sheet

Section number \_\_\_\_\_ Page \_\_\_\_


See "Recreational Facilities Constructed by the Civilian Conservation Corps in Arkansas, 1933-1942," Section H.



Variation 1989 - July

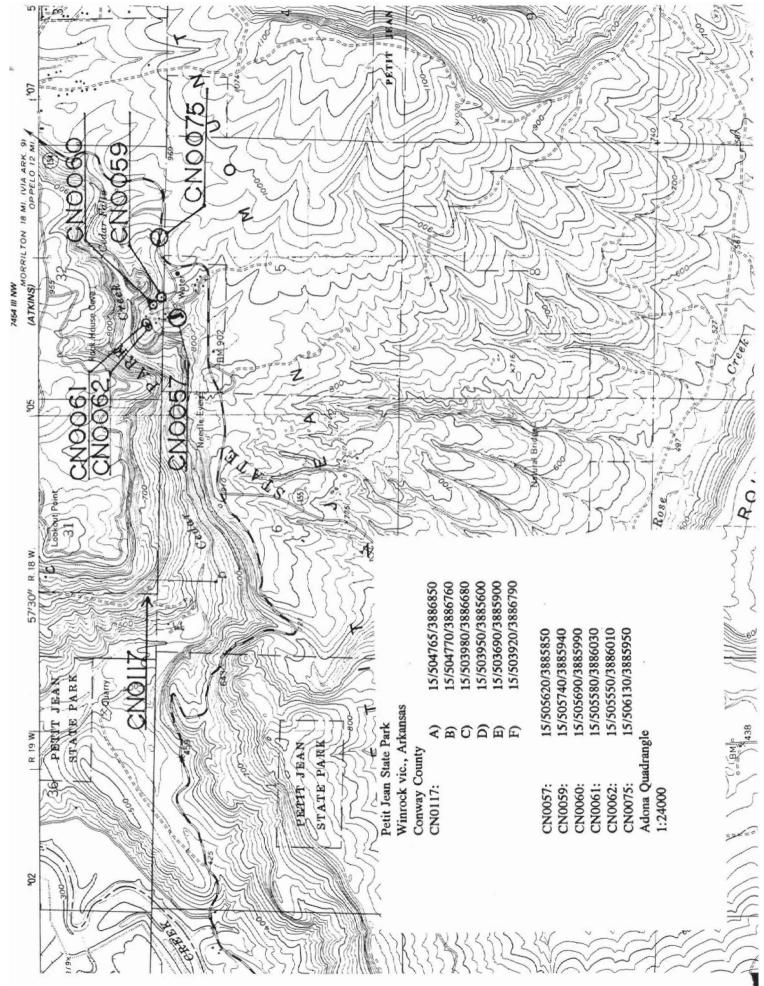


Viencer in Arrivers Crain " ? . . . . . . FRONT PURCH DIAN

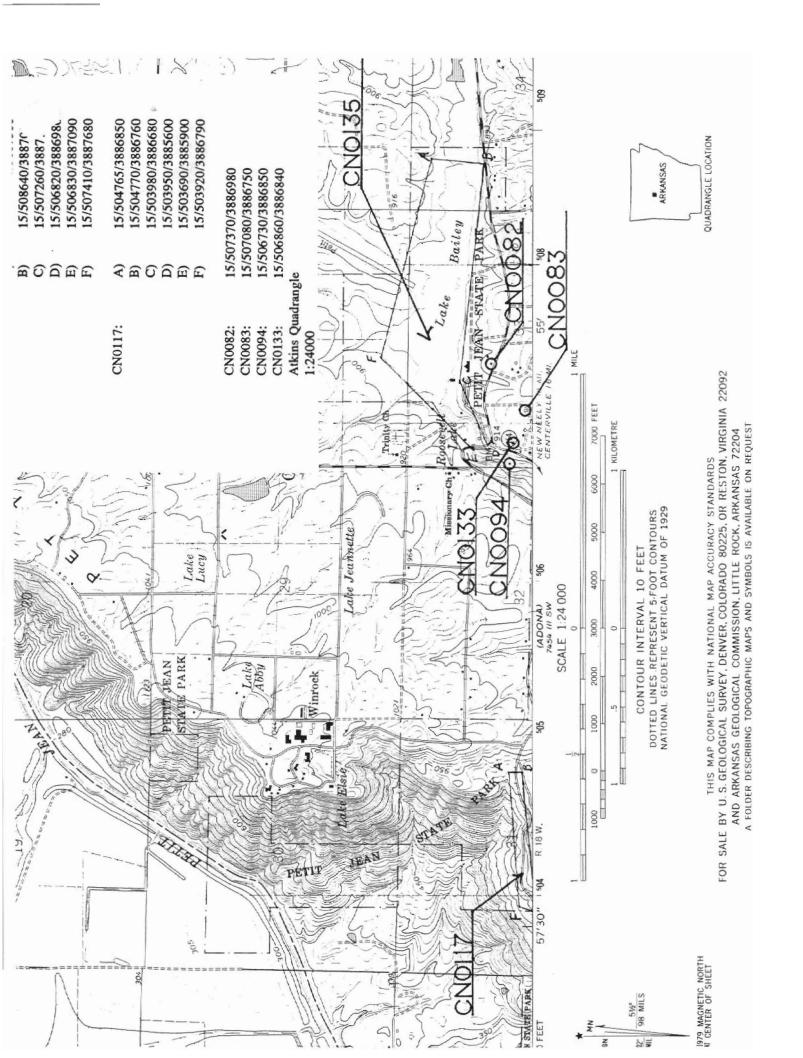


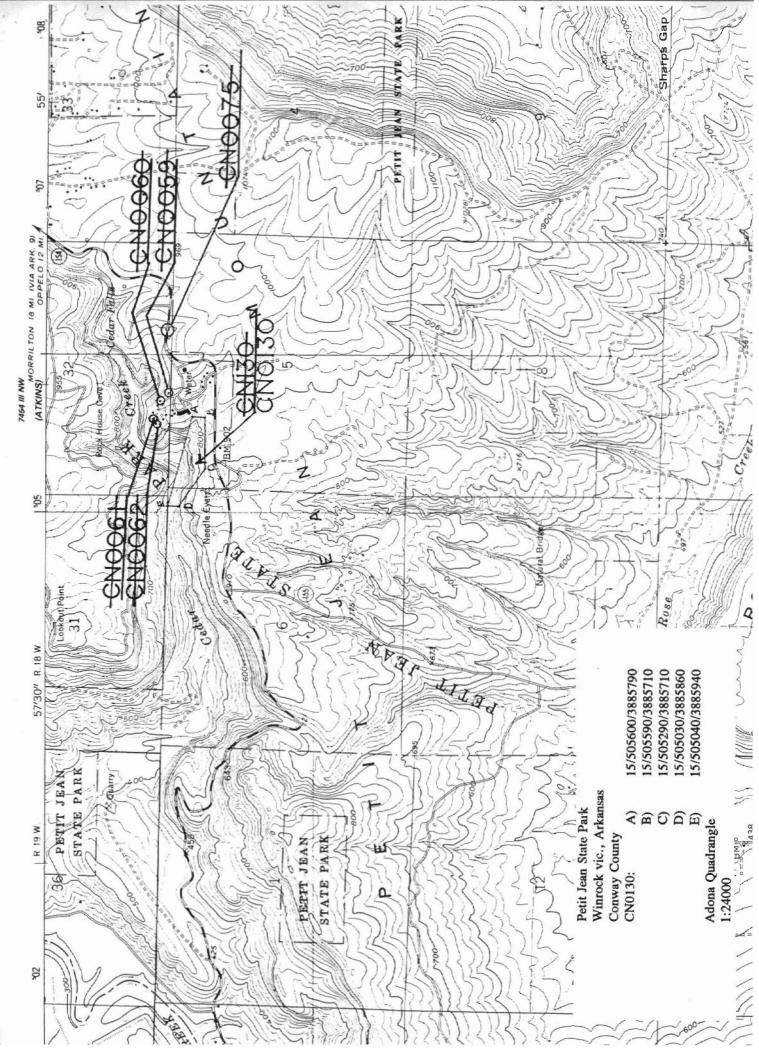


Version in the second of the S ba mard



RIOR





K