

I O N

E E

S

15-59-M295-61

UNITED STATES DEPARTMENT OF THE INTERIOR

		7			
	e de la lace				
OUNTY			 	-	

. 6-72) NAT	TIONAL PARK SERVICE		Arkansas	
			COUNTY:	
	ISTER OF HISTO	• •	Conway	
INVENTOR	SOITANIMON - YS	N FORM	FOR NPS USI	E ONLY
			ENTRY DATE	0.10.
(Type all entries	- complete applica	able sections)		
AME	era waliowaja kitoka katek	5 4 42 1 1 1 1 1 1 1 1 1 2 1 2 1 2 1 2 1	inalia.	
COMMON:				
Moose House	<u> </u>	ਰਮ }-		
AND/OR HISTORIC:				
OCATION	有一直 Y-A的人 各种的复数		Harry Carlot Control	
STREET AND NUMBER:	5			1
711 Green Stree	<u>≥t</u>	CONGRESSI	ONAL DISTRICT:	
		i .		-
Morrilton State		Second		
•			•	029
AR CLASSIFICATION	SASSESSAM A LANG	05 Conway		1023
	1			ACCESSIBLE
CATEGORY (Check One)	OW	NERSHIP	STATUS	TO THE PUBLIC
District D Building	Public Pu	ublic Acquisition:	▼ Occupied	Yes:
	Privote	In Process	Unoccupied	Restricted
	Both	☐ Baing Considered	I .	In Haracterated
□ Object			Preservation work in progress	'⊟ No
PRESENT USE (Check One or A	More as Appropriete)			1
Agricultural G	overnment []		Transportation	Comments
Agricultural G	overnment []	Park Private Residence	Transportation Other (Specify)	Comments.
Agricultural GG	overnment [] industrial []		_ `	Comments
Agricultural Go	overnment industrial \$\frac{1}{2} \text{ilitary}	Privote Residence	_ `	Comments
Agricultural Go Commercial In Educational Mi Entertoinment Mo	overnment industrial \$\frac{1}{2} \text{ilitary}	Privote Residence Religious	_ `	
Agricultural Go	overnment industrial \$\frac{1}{2} \text{ilitary}	Privote Residence Religious	_ `	Comments
Agricultural Go Commercial In Educational Mi Entertainment Ma	overnment : industrial	Privote Residence Religious Scientific	_ `	
Agricultural Go Commercial In Educational Mi Entertainment Ma	overnment : industrial	Privote Residence Religious Scientific	_ `	
Agricultural Grand	overnment industrial indust	Privote Residence Religious Scientific	_ `	
Agricultural Go Commercial In Educational Mi Entertainment Ma OTHER OF PROPERTY OWNER'S NAME: Mr. and Mrs. Ja street and number:	overnment industrial indust	Privote Residence Religious Scientific	Other (Specify)	SOOF
Agricultural Grand	ames Sayle Mo	Private Residence Religious Scientific OOSE, Jr.	Other (Specify)	
Agricultural Grand	ames Sayle Mo	Private Residence Religious Scientific OOSE, Jr.	Other (Specify)	SOOF
Agricultural Grand	overnment	Private Residence Religious Scientific OOSE, Jr.	Other (Specify)	SOOF 05
Agricultural Grand	overnment	Privote Residence Religious Scientific OOSE, Jr.	Other (Specify)	SOOF 05
Agricultural Grand	overnment	Privote Residence Religious Scientific OOSE, Jr.	Other (Specify)	SOOF 05
Agricultural Grand	overnment	Privote Residence Religious Scientific OOSE, Jr.	Other (Specify)	SOOF 05
Agricultural Grand	overnment	Privote Residence Religious Scientific OOSE, Jr.	Other (Specify)	SOOF 05
Agricultural Grand	overnment	Privote Residence Religious Scientific OOSE, Jr.	Other (Specify)	CODE
Agricultural Grand	adustriel of silitary Silitary	Privote Residence Religious Scientific OOSE, Jr.	Orher (Specity)	CODE O5
Agricultural Grand	adustriel of silitary Silitary	Privote Residence Religious Scientific OOSE, Jr. STATE AI	Orher (Specity)	CODE O5
Agricultural Grand	adustriel of silitary Silitary	Privote Residence Religious Scientific OOSE, Jr.	Orher (Specity)	CODE O5
Agricultural Grand	adustriel of silitary Silitary	Privote Residence Religious Scientific OOSE, Jr.	Orher (Specity)	CODE O5
Agricultural Grand	adustriel	Privote Residence Religious Scientific OOSE, Jr.	Orher (Specity)	CODE O5
Agricultural Grammercial In Commercial In Educational Mile Entertainment Mrs. January Owner's NAME: Mr. and Mrs. January Owner's NAME: Mr. and Mrs. January Owner's NAME: 711 Green Street Transport of Control of Legal Description COURTHOUSE, REGISTRY OF Conway County Owner's NAME: CITY OR TOWN: CITY OR TOWN: REPRESENTATION IN EXISTITLE OF SURVEY:	adustriel	Privote Residence Religious Scientific OOSE, Jr. STATE Al	Orher (Specity)	CODE 05
Agricultural Grammercial In Commercial In Educational Mile Entertainment Mrs. January Owner's NAME: Mr. and Mrs. January Owner's NAME: 711 Green Street Transport Of Court on Town: Morrilton COATION OF LEGAL DESCRIPTION OF CONWAY County County County County County County County Owner: CITY OR TOWN: REPRESENTATION IN EXISTITLE OF SURVEY:	adustriel	Privote Residence Religious Scientific OOSE, Jr. STATE Al	Orher (Specity)	CODE 05
Agricultural Grammercial In Commercial In Educational Mile Entertainment Mrs. January Owner's NAME: Mr. and Mrs. January Owner's NAME: 711 Green Street Transport Of Court on Town: Morrilton COATION OF LEGAL DESCRIPTION OF CONWAY County County County County County County County Owner: CITY OR TOWN: REPRESENTATION IN EXISTITLE OF SURVEY:	adustriel	Privote Residence Religious Scientific OOSE, Jr. STATE Al	Orher (Specity)	CODE 05
Agricultural Grand	adustriel	Privote Residence Religious Scientific OOSE, Jr. STATE Al	Orher (Specity)	CODE 05
Agricultural Grand	adustriel	Privote Residence Religious Scientific OOSE, Jr. STATE Al	Other (Specity)	CODE 05

DESCRIPTION	37.7					31.30
	(Check One)					
CONDITION	☐ Excellent	Cood	☐ Foir	☐ Deteriorated	Ruins	Unexposed
CONDITION		(Check Or	ne)		(Che	ck One)
	☑ Alte	r o d	Unaltered		□ Moved	Original Site

The Moose House was originally a two-storey central hall plan with one room on each side. It is of rectilinear shape with gable roof. Stone inside end chimneys rise above the ridge line. A two-storey portico with second storey porch graces the front entry.

A provincial style best characterizes the Moose House. Weatherboard siding, green louver shutters, very little ornamentation, and symmetrical features combine to make a simple statement of the needs of the original builder.

The interiors of the Moose House continue the simple refinement of the exterior. All trim is plain, as are the fireplace mantels of clear finished oak.

A significant number of alterations in the form of additions to the original structure have been made to the rear of the house. Each addition blends harmoniously with the original structure, hence maintaining the integrity of the structure as a whole.

The original rectilinear plan has been altered to an ell-shape plan with an extruded corner in the elbow of the ell. The two-storey wing, forming the leg of the ell, was added about 1885 to accommodate the growing Moose family. About 1910 the central hallway of the original house was extended on both floors; thus forming the addition in the elbow of the ell. The one-storey room and enclosed porch were added soon afterwards. An original one-storey veranda across the front of the house was replaced by the present two-storey portico when the house was first enlarged.

The interior plan of the original structure is organized as a large central hallway with one room on either side. The open-well, two-flight stairway originates along the left side of the central hall with the landing across the end of the hall. The stair continues to the second floor along the right wall. The white walls were replastered in 1967.

The Moose House is in excellent condition, having been continually owned and occupied by a member of the Moose family. James Sayle Moose, Jr., grandson of the builder, now lives in this well cared for residence.

N. 1. 1. 1. 1. 1. 1. 1. 1. 1. 1. 1. 1. 1.		
Appropriate)		
☐ 16th Century	38th Century	20th Century
☐ 17th Century	[X] 19th Century	
le and Known)		
ck One or More as Appropri	ate)	
Education	☐ Political	Urban Planning
☐ Engineering	Religion/Phi.	Other (Specify)
1ndustry	losophy	Local History
☐ Invention	Science	
☐ Landscape	Sculpture	
Architecture	Social/Human-	
Literature	itorian	
Military	☐ Theater	
Music	☐ Transportation	
	Appropriate) 16th Century 17th Century	16th Century 18th Century 17th Century 19th

TATEMENT OF SIGNIFICANCE

When the Little Rock to Fort Smith Railroad was constructed through Conway County in the early 1870's, the tracks lay about one mile north of Lewisburg, a prosperous port city on the Arkansas River. was established north of the old town, and people began moving from Lewisburg to the railroad.

The land west of the Conway County station belonged to Edwin James Morrill, and that to the east belonged to James Miles Moose. The two gentlemen divided their lands into city lots and sold it to individual buyers who were moving to the railroad station area. town grew around the station Mr. Morrill and Mr. Moose decided to name the growing community. Purportedly, the unceremonious flip of a coin named the new town Morrilton rather than Mooseville.

Though the town was named for the Morrills, the Moose family has always been prominent in the city's history. The Moose family home, located in east Morrilton, has stood in the same spot for over one hundred years. was built before the railroad came through and has witnessed the origin and continuing prosperity of the surrounding railroad community.

The Moose house was built in the late 1860's by James Miles Moose. After serving in the Confederate Army in Texas Mr. Moose returned to Conway County, Arkansas, to find that his former home had been burned during the He decided to rebuild on the same spot, about one mile north of Lewisburg. Using lumber from the Markham Tavern, an old stage stop in Lewisburg, Mr. Moose built the house around which the city of Morrilton grew.

Form 10-2000 (July 1969)

UNITED STATES DEPARTMENT OF THE INTERIOR NATIONAL PARK SERVICE

NATIONAL REGISTER OF HISTORIC PLACES INVENTORY - NOMINATION FORM

STATE				
Arkansas				
COUNTY				
Conway	_			
FOR MPS USE ONL	.Υ			
ENTRY NUMBER	I DATE			

(Continuation Sheet)

(Number all entries)

8. Significance (Moose House - Page 2)

In Goodspeed's 1890 <u>History of Conway County</u> the home of James Miles Moose was described as follows: "his pleasant residence in the eastern end is the old farm house remodeled and rebuilt, which surrounded with flowers and shrubbery, presents a most pleasing picture of peace, contentment, and prosperity to the visitor." The "remodeled and rebuilt" farm house could have referred to the original house burned during the Civil War, or it could have referred to improvements made on the house beween its late 1860's construction and this 1890 reference to the house.

Before settling permanently in the Arkansas River Valley, the builder of the Moose house had made two trips to California. Along with his father, John L. Moose, James M. Moose first made an overland trip to the California coast in 1849. After three years in the West, he returned to Arkansas in the autumn of 1852. The next spring young Moose married Sophia Stockton, daughter of a local farmer. Soon after his marriage he bought a herd of cattle and drove them on a second overland trip to California. Returning to Arkansas in 1854, he settled permanently, except for his Civil War service, in Conway County.

James and Sophia Moose had ten children, one of whom was president of the Arkansas Senate and judge of the Fifth Judicial District of Arkansas. Their youngest son, James Sayle, was born in the Moose house in 1875 and died there seventy-eight years later. His son, James Sayle Moose, Jr., former U. S. Ambassador to several Middle East countries, now owns and lives in the family home.

The Moose House is the most prominent historic landmark of early Morrilton. Its significance lies in the importance to the community of the family it has housed for over a century, and the fact that it is the oldest home, older than the community itself, in the railroad town of Morrilton.

The provincial character of the Moose House has remained, despite the surrounding expansion of the town. The two-storey white frame residence has a two-storey portico centered on the five-bay wide facade. The green shuttered windows overlook a spacious lawn. Additions to the original structure are all on the rear of the building and are in

. Form 10-300a' (July 1969)

UNITED STATES DEPARTMENT OF THE INTERIOR NATIONAL PARK SERVICE

NATIONAL REGISTER OF HISTORIC PLACES INVENTORY - NOMINATION FORM

STATE	
Arkansas	
COUNTY	
Conway	
FOR NPS USE ON	LY
ENTRY NUMBER	DATE
	-

(Continuation Sheet)

(Number all entries)

8. Significance (Moose House - Page 3)

keeping with the simple style. Architecturally, the Moose House expresses the rural lifestyle of a moderately wealthy Arkansas farmer in the years following the Civil War.

7

☆ U.S. GOVERNMENT PRINTING OFFICE : 1973-729-147/1442 3-1

9. MAJOR BIBLIOGRAPHICAL REFERENCES

Form 10.300a (July 1969)

. . . .

UNITED STATES DEPARTMENT OF THE INTERIOR NATIONAL PARK SERVICE

* NATIONAL REGISTER OF HISTORIC PLACES INVENTORY - HOMINATION FORM

LY
DATE

(Continuation Sheet)

(Number all entries)

9. Major Bibliographical References (Continued

Moose, James Sayle, Jr. Interview at Moose House, Morrilton, Arkansas, April 25, 1974

Thomas, David Y., ed. Arkansas and Its People: A History, 1541-1930, Vol. III. New York: American Historical Society, Inc. 1930.

FORM 10-301 A (65.70)

NATIONAL PARK SERVICE

NATIONAL REGISTER OF HISTORIC PLACES

PROPERTY PHOTOGRAPH FORM

attach to or enclose with photograph)

NAME	ANO/OR HISTORIC	NUMERIC CODE (Assigned by NPS)	
NOWING			
Moose House	Markham Tavern		
LOCATION	COUNTY	TOWN	
TATE	1-2	Morrilton	
IAIC	Convigue	MOLLITCOIL	
Arkansas TREET AND NUMBER	Conway	MOTITION	
Arkansas TREET AND NUMBER 711 Green Street			
Arkansas TREET AND NUMBER 711 Green Street PHOTO REFERENCE	Conway	NEGATIVE FILED AT	
Arkansas TREET AND NUMBER 711 Green Street PHOTO REFERENCE	DAYE	NEGATIVE FILED AT	
Arkansas TREET AND NUMBER 711 Green Street PHOTO REFERENCE		NEGATIVE FILED AT	

South facade viewed from the south.

GPO 932-009

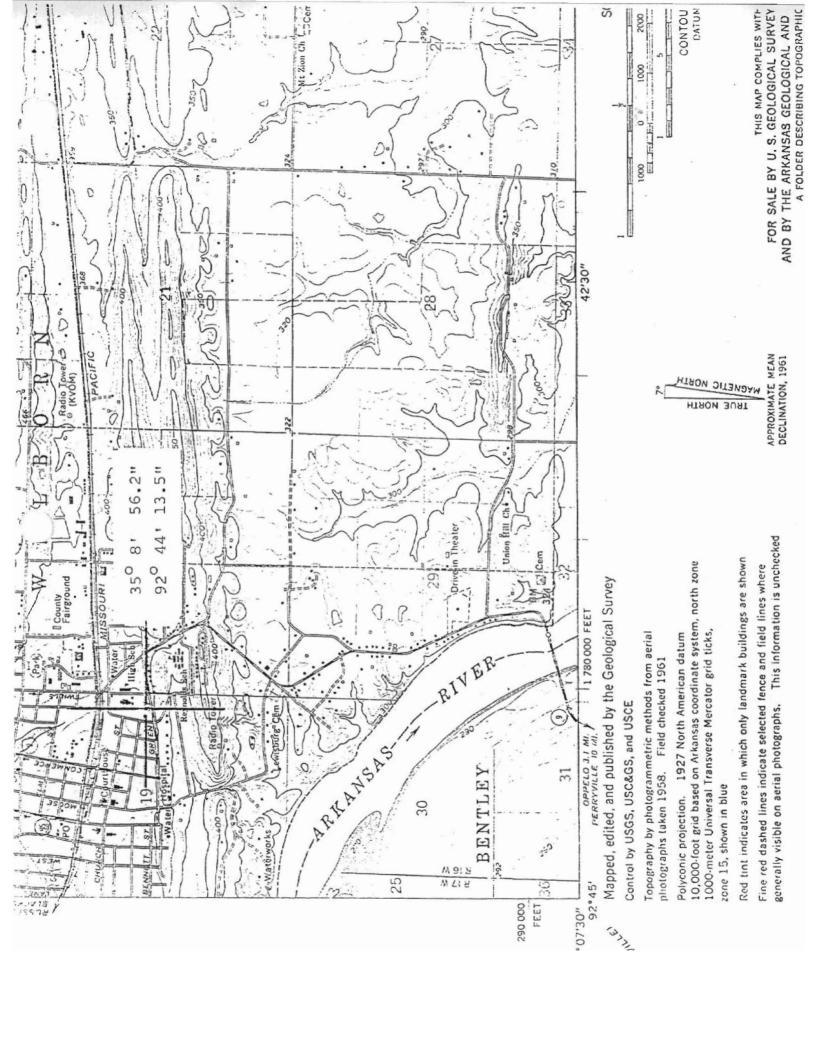
Form 10-301 (July 1968)


UNITED STATES DEPARTMENT OF THE INTERIOR NATIONAL PARK SERVICE


NATIONAL REGISTER OF HISTORIC PLACES PROPERTY MAP FORM

(Type all entries - attach to or enclose with map) 1. NAME COMMON AND/OR HISTORIC NUMERIC CODE (Assigned by NPS) Moose House 2. LOCATION STATE COUNTY Arkansas Conway Morrilton STREET AND NUMBER 711 Green Street

MAP REFERENCE			
DURCE	DATE		
.S.G.S. Map, Morri	Iton	SCALE	
dit, AR. 7.5 minute	DARIES, WHERE REQUIRED, AND N	1:24,000	







FORM 10-301 A (6/72)

UNITED STATES DEPARTMENT OF THE INTERIOR NATIONAL PARK SERVICE

NATIONAL REGISTER OF HISTORIC PLACES PROPERTY PHOTOGRAPH FORM

(Type all entries - attach to or enclose with photograph)

	13 yes our cumion amounts of cultures a	tri buore2re bur
1. NAME		
COMMON	AND/OR HISTORIC	NUMERIC CODE (Assigned by NPS)
•• • • • • • • • •	Mandahan Garasan	
Moose House	Markham Tavern	
2. LOCATION		
STATE	COUNTY	TOWN
Arkansas	Conway	Morrilton
STREET AND NUMBER		
711 Green Street		
3. PHOTO REFERENCE		
PHOTO CREDIT	DATE	NEGATIVE FILED AT
		Arkansas Historic
Robert Dunn	April 19, 1974	Preservation Program
4. IDENTIFICATION		
DESCRIBE VIEW, DIRECTION, ETC.		

East elevation, viewed from the northeast

GPO 932-009