# United States Department of the Interior National Park Service

NRListed: 5-24-04

# National Register of Historic Places agistration Form

This form is for use in nominating or requesting determinations for individual properties and districts. See instructions in *How to Complete the National Register of Historic Places Registration Form* (National Register Bulletin 16A). Complete each item by marking "x" in the appropriate box or by entering the information requested. If an item does not apply to the property being documented, enter "N/A" for "not applicable." For functions, architectural classification, materials, and areas of significance, enter only categories and subcategories from the instructions. Place additional entries and narrative items on continuation sheets (NPS Form 10-900a). Use a typewriter, word processor, or computer, to complete all items.

1. Name of Property	
historic name Harden Family Cemetery other names/site number Site #CH0178, Site #3CH176	
2. Location	
street & number	not for publication  vicinity  zip code71653
3. State/Federal Agency Certification	
As the designated authority under the National Historic Preservation Act, as amended. I hereby certify that this in nor request for determination of eligibility meets the documentation standards for registering properties in the National Registrates and meets the procedural and professional requirements set for in 36 CFR Part 60. In my opinion, the property wes not meet the National Register criteria. I recommend that this property be considered significant in nationally in statewide in locally. (See continuation sheet for additional comments.)  Signature of certifying official/Title  Arkansas Historic Preservation Program  State or Federal agency and bureau  In my opinion, the property in meets does not meet the National Register criteria. (In See Continuation sheet for comments.)	ister of Historic  meets
State or Federal agency and bureau	
4. National Park Service Certification  I hereby certify that the property is:  ———————————————————————————————————	Date of Action
other, (explain:)	•

Harden Family Cemetery	Chicot County, Arkansas
Name of Property	County and State
5. Classification	
Ownership of Property (Check as many boxes as apply)  Category of Property (Check only one box)	Number of Resources within Property (Do not include previously listed resources in count.)
	Contributing Noncontributing  buildings  1 sites structures objects I Total
Name of related multiple property listing (Enter "N/A" if property is not part of a multiple property listing.) Historic and Architectural Resources Associated with the	Number of Contributing resources previously listed in the National Register
Ethnic and Racial Minority Settlement of the Arkansas Delta	
6. Function or Use	
Historic Functions (Enter categories from instructions)	Current Functions (Enter categories from instructions)
FUNERARY/Cemetery	FUNERARY/Cemetery
7. Description	
Architectural Classification (Enter categories from instructions) N/A	Materials (Enter categories from instructions) foundation N/A walls N/A
	roof N/A other STONE

Narrative Description (Describe the historic and current condition of the property on one or more continuation sheets.)

Harden Family Cemetery	Chicot County, Arkansas
Name of Property	County and State
8. Statement of Significance	
Applicable National Register Criteria  'ark 'x" in one or more boxes for the criteria qualifying the property  stational Register listing.)	Levels of Significance (local, state, national) LOCAL
A Property is associated with events that have made a significant contribution to the broad patterns of our history.	Areas of Significance (Enter categories from instructions) EXPLORATION/SETTLEMENT
B Property is associated with the lives of persons significant in our past.	ETHHNIC HERITAGE/Black
C Property embodies the distinctive characteristics of a type, period, or method of construction or	
represents the work of a master, or possesses high artistic values, or represents a significant and distinguishable entity whose components lack individual distinction.	Period of Significance 1892-1947
D Property has yielded, or is likely to yield, information important in prehistory or history.	
Criteria Considerations (Mark "x" in all the boxes that apply.)  Property is:  A owned by a religious institution or used for	Significant Dates 1892-1947
religious purposes.  B removed from its original location.	Significant Person (Complete if Criterion B is marked)
_ b tome to nomina original topics	
<ul> <li>C. birthplace or grave of a historical figure of outstanding importance.</li> <li>D a cemetery.</li> </ul>	Cultural Affiliation (Complete if Criterion D is marked)
☐ E a reconstructed building, object, or structure.	
F a commemorative property	Architect/Builder
G less than 50 years of age or achieved significance within the past 50 years.	Atemiceo bander
Narrative Statement of Significance (Explain the significance of the property on one or more continuation sheets.)	
9. Major Bibliographical References	
Bibliography (Cite the books, articles, and other sources used in preparing this form on one of	or more communition sheets.)
Previous documentation on file (NPS):  preliminary determination of individual listing (36 CFR 67) has been requested  previously listed in the National Register  Previously determined eligible by the National Register  Jes gnated a National Historic Landmark  recorded by Historic American Buildings Survey  recorded by Historic American Engineering  Record #	Primary location of additional data:  State Historic Preservation Office Other State Agency Federal Agency Local Government University Other Name of repository:

Name of Property		(	County	and State		
10. Geographical Data						
Acreage of Property Approximately one acre.						
UTM References (Place additional UTM references on a continuation sheet.)						
1 15 660454 3682736 Zone Easting Northing  2 Verbal Boundary Description (Describe the boundaries of the property on a continuation sheet.)  Boundary Justification		3 4	Zon		asting	 Northing
(Explain why the boundaries were selected on a continuation sheet.)						
11. Form Prepared By						
name/title Ralph S. Wilcox, National Register & Survey Coordinator organization Arkansas Historic Preservation Program street & number 1500 Tower Building, 323 Center Street city or town Little Rock	state		date ohone R	(501	ary 12, ) 324-9' o code	
Additional Documentation						
Submit the following items with the completed form						
Continuation Sheets  Maps  A USGS map (7.5 or 15 minute series) indicating the property's  A Sketch map for historic districts and properties having large ac			nerous	s resourci	es.	
Photographs						
Representative black and white photographs of the property.						
Additional items (Check with the SHPO or FPO for any additional items.)						
Property Owner						
(Complete this item at the request of SHPO or FPO.)						
name						
street & number				_ telepho		
city or town	_ state	_		- '	ne p code	 

Harden Family Cemetery

Chicot County, Arkansas

Paperwork Reduction Act Statement: This information is being collected for applications to the National Register of Historic Places to nominate properties for listing or determine eligibility for listing, to list properties, and to amend existing listing. Response to this request is required to obtain a benefit in accordance with the National Historic Preservation Act, as amended (16 U.S.C. 470 et seq.)

Estimated Burden Statement: Public reporting burden for this form is estimated to average 18.1 hours per response including time for reviewing instructions, gathering and maintaining data, and completing and reviewing the form. Direct comments regarding this burden estimate or any aspect of this form to the Chic Administrative Services Division, National Park Service, P. O. Box 37127, Washington, DC 20013-7127; and the Office of Management and Budget, Paperwol. Reductions Projects (1024-0018), Washington, DC 20303.

Harden Family Cemetery	Chicot County, Arkansas
Name of Property	County and State

## United States Department of the Interior

National Park Service

# National Register of Historic Places Continuation Sheet

Section number	7	Page	t
----------------	---	------	---

### SUMMARY

The Harden Family Cemetery, which contains 14 marked graves, is located on Hardin Road approximately one mile north of Jennie, Arkansas, in Chicot County. The small rural cemetery is in the middle of a horse pasture, and is not visible from the road. In addition, it is not labeled on the USGS topographic map for the area.

### **ELABORATION**

The Harden Family Cemetery is located in rural Chicot County, approximately one mile north of Jennie. The cemetery is located in a horse pasture at the edge of a wooded area, and is not visible from Hardin Road. In addition to the 14 marked graves, a number of unmarked graves are also present.

The Harden Family Cemetery has gravestones ranging from tablets to small obelisks. The stones are carved with various styles of script, and a few stones have pictures, including Bibles. In addition, three of the stones ve the insignia of the Royal Circle of Friends.

Until recently the cemetery was overgrown, but members of the family cleared away the shrubbery and vegetation in August 2003.

This is a breakdown of burials by decade of the 14 marked graves:

1890s - 1

1910s - 2

1920s - 2

1950s - 3

1960s - 2

Unknown -3 (Although three stones have unknown burial dates, the style of the stones and their weathering indicates that they are historic burials.)

Person is still living - 1

Harden Family	Cemetery
Name of Property	

Chicot County, Arkansas

County and State

United States Department of the Interior National Park Service

# **National Register of Historic Places Continuation Sheet**

etion number 8 Page 1
-----------------------

#### SUMMARY

The Harden Family Cemetery is being nominated to the National Register of Historic Places with local significance under Criterion A for its association with early settlement in the Jennie vicinity of Chicot, County. Members of the Harden Family were prominent early African-American settlers in the Jennie area, and involved in many aspects of Jennie community life, and the cemetery represents the most significant remaining site associated with the Harden family. As a result, it is also being nominated under Criterion B along with Criteria Consideration C: birthplaces or graves. The cemetery is also being nominated under Criteria Consideration D: cemeteries and under the multiple property listing "Historic and Architectural Resources Associated with the Ethnic and Racial Minority Settlement of the Arkansas Delta."

#### ELABORATION

Much of the history of the Jennie area is unknown, although it was apparently originally known as Downsville. Although a railroad line parallels Arkansas Highway 159 through the settlement, it was not be until after 1895. Likely the development of Jennie (or Downsville) occurred just after the arrival of the railroad line.

The Harden Family included some of the early settlers in the Jennie area, and they played prominent roles in the life of the community. John Harden, Sr., was the family patriarch. Although little is known about his life, it is known that he was a slave. He was freed after the Emancipation Proclamation and lived out the remainder of his life in the Jennie area before he died on April 14, 1892.

John Harden, and his wife Mary Thomas Harden, had three sons, Sam P. Harden, John Silas Harden, and Henry Harden. They were the founders of the community and were known as the preacher, politician, and teacher. Sam P. Harden was the pastor of Pleasant Hope Baptist Church, which was located just north of Jennie and about one-half mile west of the cemetery. He was pastor in April 1927 when William H. Harden, his nephew, joined the church. John Silas Harden was the teacher and taught reading, writing, and arithmetic in the one-room schoolhouse in Jennie. Henry Harden, who was known as the politician, died March 8, 1927. (According to members of the family, Henry never held any elective office, but was known as the politician because of his civic-minded nature.)

In addition to the three sons John and Mary Thomas Harden also had a daughter, Moriah. She married General James who was born in 1897, and is also buried in the cemetery. He died on October 10, 1918, while at Camp Funston, Kansas, where he was stationed in preparation for deportation to Europe for service in World War I.

Henry Harden, and his wife Mary, had two sons, William H. and John A Harden. William H. Harden was born August 29, 1889, on the Henry Harden place in the Downsville Settlement (now Jennie). William entered Philander Smith College in Little Rock in 1905, and completed his coursework in English in 1908.

Harden Family Cemetery	
Name of Property	

Chicot County, Arkansas
County and State

## United States Department of the Interior

National Park Service

# National Register of Historic Places Continuation Sheet

Section number	8	Page	2	
		-		

He returned to Jennie the following year. In 1930 he was appointed a census enumerator by the Honorable Robert Zebold of Pine Bluff, who was the superintendent of the census. He died May 25, 1947.

John A. Harden served as the first black postmaster of Jennie, Arkansas. (Although it is not known when he took the position of postmaster, the post office in Jennie was established in 1905.) In 1910 he was the owner of the general merchandise store and post office, and he died on August 16, 1917.

John A. and John Silas Harden were also members of the Royal Circle of Friends. The Royal Circle of Friends, which was a benevolent society, was organized in Helena, Arkansas, in 1909 by Dr. R. A. Williams. By 1918 the circle had 25, 000 members in five states. According to church members it cost \$5 to join and the dues were \$1 every two months. As a benevolent society the circle paid hospital bills and burial expenses.

Although Jennie has always remained a small settlement, the Harden family has been an important family in the community's history. From teachers to preachers and postmasters, the Harden family has been involved in many aspects of Jennie's community life. The Harden Family Cemetery remains today as the final resting place of many of the Harden family's most prominent members.

### STATEMENT OF SIGNIFICANCE

The Harden Family Cemetery is being nominated to the National Register of Historic Places with local significance under Criterion A for its association with early settlement in the Jennie vicinity of Chicot, County. Members of the Harden Family were prominent early African-American settlers in the Jennie area, and involved in many aspects of Jennie community life, and the cemetery represents the most significant remaining site associated with the Harden family. As a result, it is also being nominated under Criterion B along with Criteria Consideration C: birthplaces or graves. The cemetery is also being nominated under Criteria Consideration D: cemeteries and under the multiple property listing "Historic and Architectural Resources Associated with the Ethnic and Racial Minority Settlement of the Arkansas Delta."

Harden Family Cemeter	<i>;</i>
Name of Property	

Chicot County, Arkansas
County and State

## United States Department of the Interior

National Park Service

# National Register of Historic Places Continuation Sheet

Section number	9	Page	1
		_ ~	

### **BIBLIOGRAPHY**

Baker, Russell Pierce. From Memdag to Norsk: A Historical Directory of Arkansas Post Offices, 1832-1971. Hot Springs, AR: Arkansas Genealogical Society, 1988.

Cram's Township and Rail Road Map of Arkansas. Map. Chicago: George Franklin Cram, 1895.

Goodson, Lori. Pandemic. The Manhattan Mercury, 1998. Found at www2.okstate.edu/ww1hist/flu.html.

Harden, William H. Autobiography. Jennie, Arkansas, written June 1936.

Jeter, Marvin, Ph.D. E-mail to Gwen Perry 5 September 2003.

Johnson, Ida B. Harden. *Harden Roots / Oral History Handout*. (Family historian and daughter of William H. Harden), Family Reunion, 2001.

Perry, Gwen. Letter to Dr. Ann Early, State Archaeologist – Arkansas Archaeological Survey, 25 August 2003.

Harden Family Cemetery Name of Property	Chicot County, Arkansas County and State	
United States Department of the Interior National Park Service		

# **National Register of Historic Places Continuation Sheet**


Section number	10	Page	1
----------------	----	------	---


## VERBAL BOUNDARY DESCRIPTION

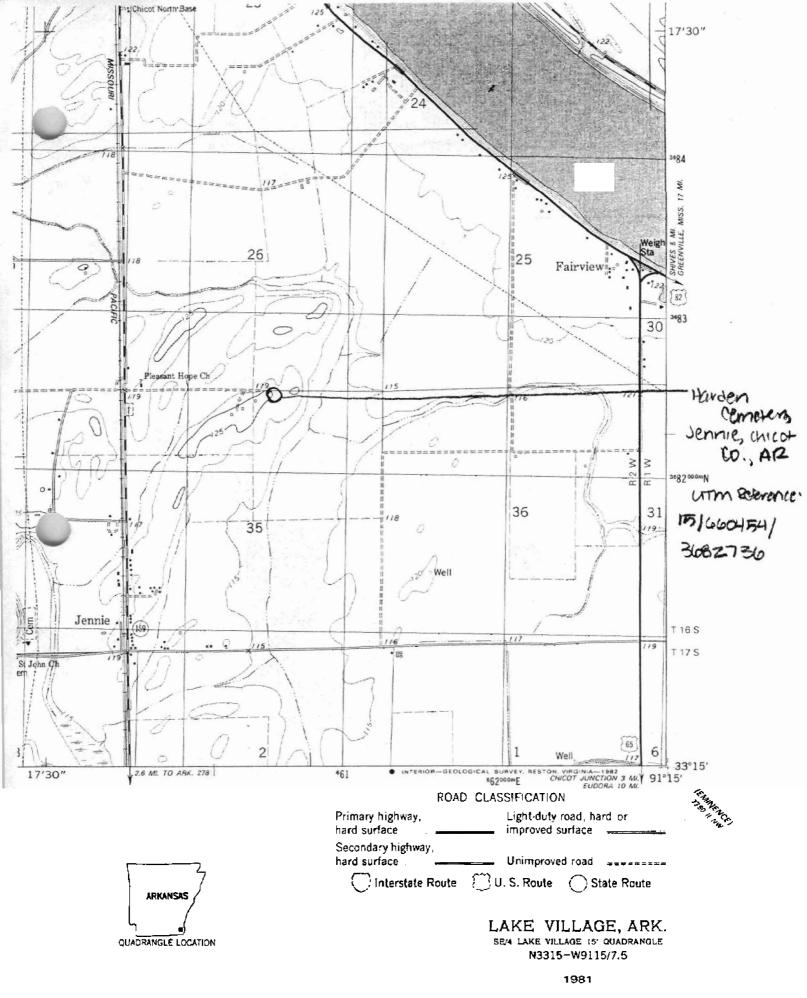
The Harden Family Cemetery is located in the northwest part of the NW ¼, NE ¼ of Section 35, Township 16 South, Range 2 West.

## **BOUNDARY JUSTIFICATION**

The boundary contains all of the land historically associated with the Harden Family Cemetery.







DMA 7750 IV SE-SERIES V884