MRA No. 67

INDIVIDUAL	DATA	SHEET
------------	------	-------

Property Name <u>Gailey Hollow Farmstead</u>	Property Owner John Smith
Location vic. Logan Community	Address <u>Rt. 3. Box 443B</u>
Construction Date <u>c. 191</u> 0 Survey No <u>2367</u>	Springdale, AR 72764

DESCRIPTION

Comprised of house and six outbuildings, the Gailey Hollow Farmstead is located in rural Benton County near the Logan community. The house is T-shaped, one-and-onehalf stories with traditional double pen facade and side gables. A wide fourwindow dormer pierces the roof of the facade, and the side elevations are distinguished by a trio of windows on the lower level and a single window in the gable. Shed-roofed screen porches are attached to both sides of the rear T. The house is sheathed in weatherboard and all windows are two-over-two double-hung. Also included on the property are a smoke house, a garage, a barn, a grain crib, a carriage house and a chicken house.

STATEMENT OF SIGNIFICANCE

Criterion: C

Area of significance: architecture

The Gailey Hollow Farmstead, although in deteriorated condition, survives intact and is significant as a collection of buildings which exhibit characteristics typical of an early twentieth century farmstead. The number of outbuildings remaining and the integrity and detail--chamfered posts, ornamental screen doors-of the house make it a significant architectural resource unique to the area.

Acreage Betwee	an 1 and 2 ac	cres	
Verbal Boundary	Description	Proceed east from the Logan intersection for .25 mile,	_
Quadrangle Name	Gallatin,	Ark. Quadrangle Scale 1:24000	_
UTM Reference:	Zone 15	Easting 375740 Northing 4008100	

INDIVIDUAL DATA SHEET

Property NameGailey Holl	low Farmstead	Property Owner	
Location		Address	
Construction Date	Survey No. 2367		

DESCRIPTION

VERBAL BOUNDARY DESCRIPTION CONT,

then proceed north 1/2 mile, and then proceed west 100 feet to the point of beginning at the southwest corner of the property. Next proceed north 170 feet, then proceed east 270 feet, then proceed south 170 feet, and then proceed west 270 feet to the point of origin.





STATEMENT OF SIGNIFICANCE

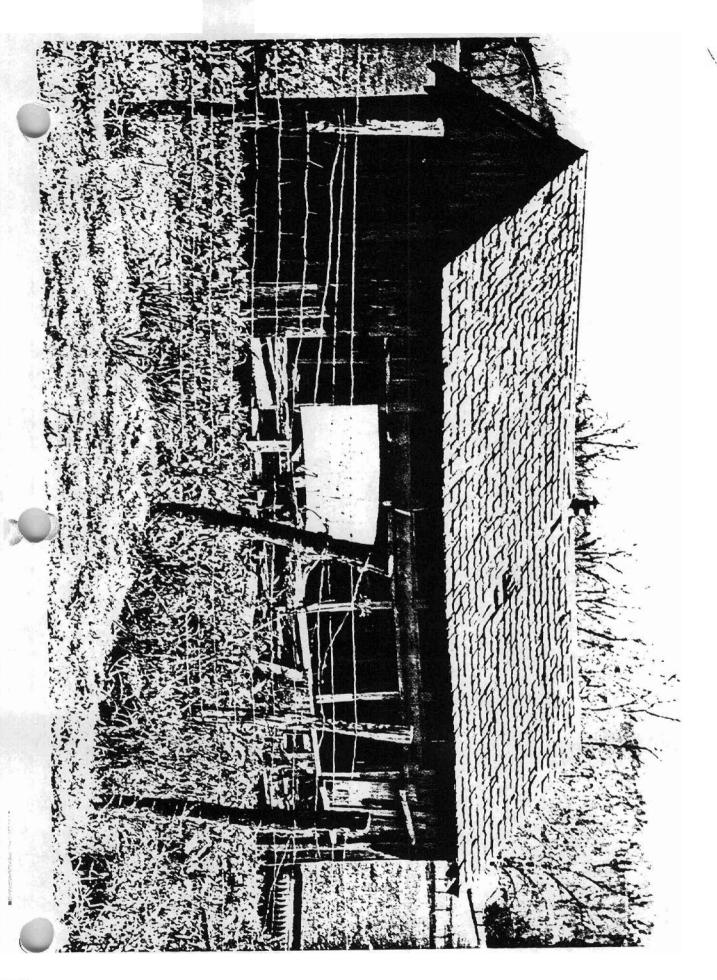
Criterion:_____

Area of significance:_____

Acreage			
Verbal Boundary Description			
Quadrangle Name	Quadrang	le Scale	
UTM Reference: Zone	Easting	Northing	







٦

频





